

## Vancouver Board of Parks and Recreation

## Mount Pleasant Skateboard Facility

April 27, 2015

Visit the Park Board web site at vancouverparks.ca

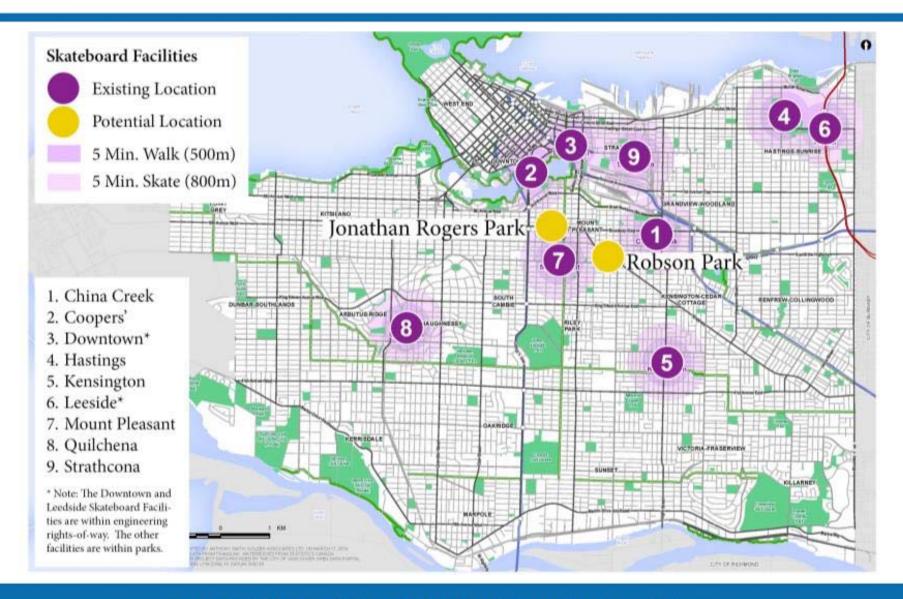


#### Recommendation

- A. THAT the Board approve locating an intermediate skill level skateboarding facility in Jonathan Rogers Park; and
- B. THAT the Board recommend one of the following options for the Mount Pleasant Park Skateboard Facility:
  - Option 1 Convert the Mount Pleasant Park skateboarding facility for beginner skateboarding use;
  - Option 2 Remove this facility and convert it to a grass lawn;
  - Option 3 Remove this facility and engage with local residents to determine a more appropriate use for the area.



## Skateboarding Facilities in Vancouver





#### Mount Pleasant Park Renewal

- A community supported concept plan for the Mount Pleasant Park upgrade was adopted by the Board in October 2010.
- The park was constructed in 2011-2012, in accordance with the adopted concept plan, including a small skateboarding facility for novices.
- Since opening in 2012, the small skateboard facility is well used by all ages and abilities.
- Staff did not anticipate the need, the high use by adult skateboarders, and the noise resulting from this location.



## Mount Pleasant Park Skateboard Facility

- The popularity of skateboarding at Mount Pleasant Park caused unintended noise impacts for nearby residents, especially at night when used by young adults.
- Noise has been the top concern for residents and an independent noise assessment was arranged.
- The results of the study indicate that skateboarding at this facility produces decibel levels that exceed the City's Noise Control Bylaw.



## Mount Pleasant Park Skateboard Facility

- Staff retained an independent engagement consultant to dialogue with stakeholders and residents to review the issues at the Mount Pleasant Park skate board facility and to make recommendations for improvements.
- This resulted in an Action Plan to address the noise in June 2012 delivered in the operation of the facility.



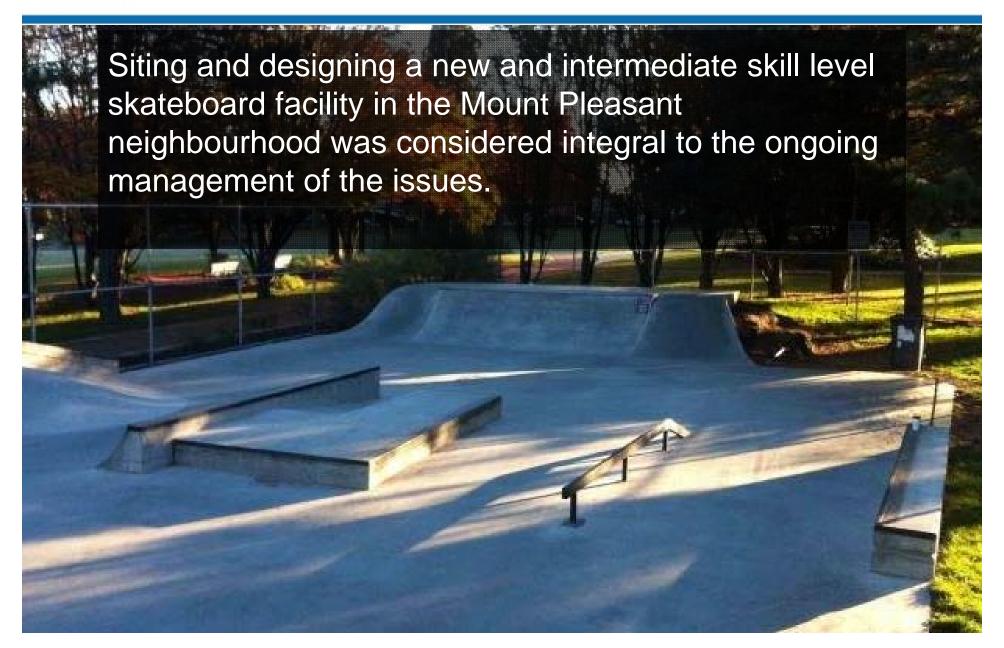


# Mount Pleasant Park Skateboard Facility Operations 2012-14

- 2 meetings with the skateboarders in the park
- 5 meetings with the neighbours in the park
- Vancouver Skateboard coalition volunteers provide litter receptacles and promote positive use
- 2013 Recreation staff skateboard host was on site
- August/September 2013 fence and gates constructed and signs posted to restrict hours
- Park rangers increased presence May-September 2013-14
- Night security to 1:00 a.m. hired for peak of summer to enforce closure

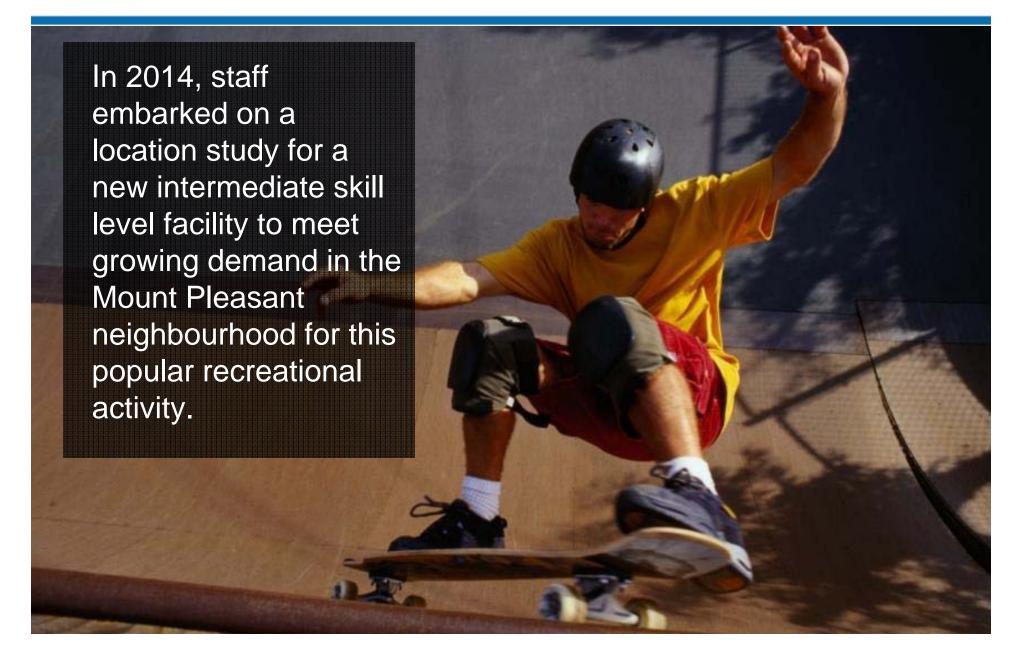


## Mount Pleasant Park Skateboard Facility





## **Skatepark Location Study**





- Applying the 2005 Skateboard Strategy location criteria, Jonathan Rogers Park and Robson Park were identified as potential locations for an intermediate skill level facility
- Interviews were completed with stakeholders near to both parks and no obstacles were identified that excluded either location from further consideration

#### Skateboard Strategy for Vancouver



Approved by the Vancouver Park Board October 31, 2005





#### The Potential Parks

#### **Jonathan Rogers Park**

Manitoba Street & West 7th Avenue



#### **Robson Park**

Kingsway & St. George Street



Zoning District:

Light Industrial

Commercial

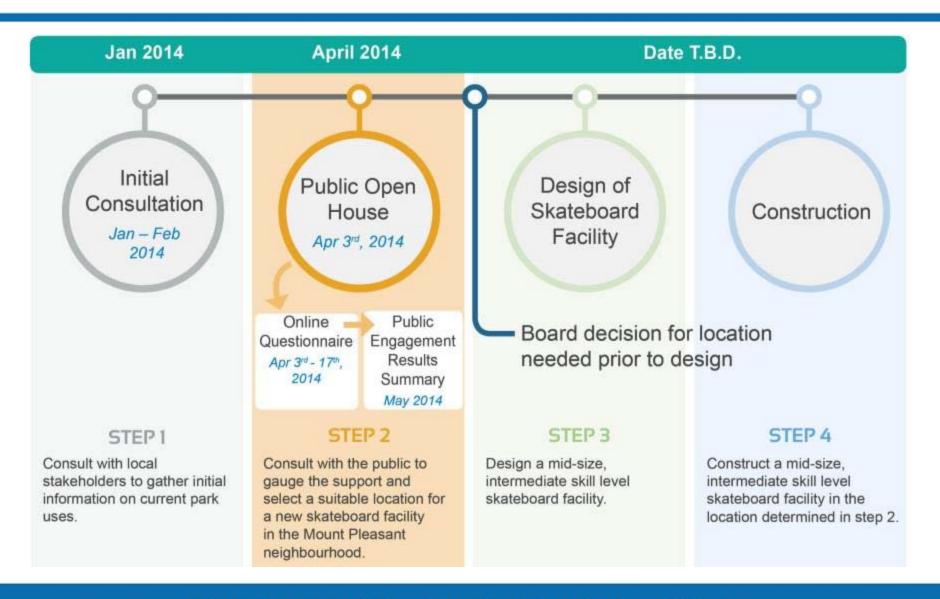
Re

Residential

Commercial with Residential



#### The Process





#### **Open House**

- Thursday, April 3, 2014
- Approximately 140 Participants

#### **Questionnaire**

- April 4 27, 2014
- 367 Responses







### Who Participated?

#### Where do you live?

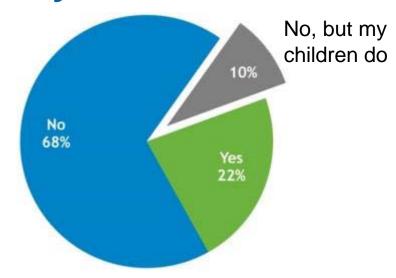
 Majority of participants lived within 3 km of either Jonathan Rogers Park or Robson Park



### What's your age?

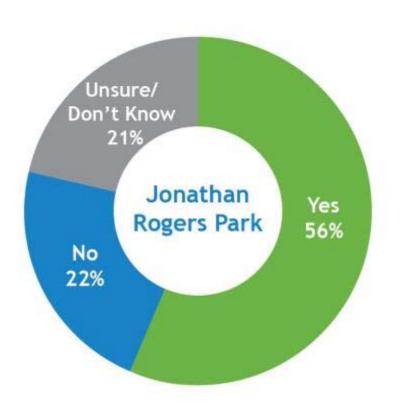
- 60% = 30 to 49 years
- 20% = 15 to 29 years

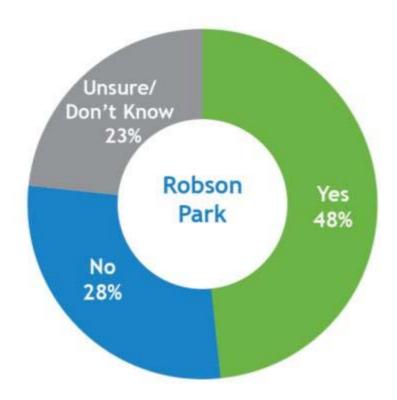
#### Do you skateboard?



#### What We Heard

#### Is the park a suitable location for a skateboarding facility?







#### **Most Important Selection Factors for the Public**

- Fit with existing park uses
- Fit with neighbouring land uses

#### **Key Public Concerns**

- Noise and hours of use
- Safety
- Impact on other park uses

#### **Skateboard Strategy Location Criteria**

- Support services nearby (e.g. washrooms)
- Minimize noise for nearby residents
- Visibility from street or Park Board building
- Other park uses not displaced
- In keeping with the character of the park

#### Site selection involved:

- considering existing policies, guidelines and strategic directions including the Vancouver Skateboard Strategy
- public input
- independent professional analysis



## Next Steps - Jonathan Rogers Park

## If the Board approves locating the skateboarding facility in Jonathan Rogers Park, next steps include:

- 1. Consult with Vancouver Skateboard Coalition
- 2. Review existing park uses and upgrades needed
- 3. Develop concept plan options and cost estimates
- 4. Consult with residents and stakeholders
- 5. Refine concepts to a single preferred plan
- Seek public and stakeholder feedback on preferred concept
- 7. Final refinement
- 8. Update the Park Board



- \$200,000 is earmarked in the current capital plan for a new skateboard facility
- Funding for related park improvements such as playground upgrades, wading pool removal, accessible pathways and design fees is also available
- The features and budgets will be finalized when the project scope is defined.
- Construction start is targeted for 2016



# Mount Pleasant Park Skateboard Facility Options and Estimated Costs

- Modified for beginner skateboard use: \$25,000
- Removing and converting it to a grass lawn: \$40,000.
- Removing this facility and engaging with residents to determine another use for the facility, such as a garden or a tricycle run for young children: cost to be determined when use identified.



#### Recommendation



#### Recommendation

- B. THAT the Board recommend one of the following options for the Mount Pleasant Park Skateboard Facility:
  - Option 1 Convert the Mount Pleasant Park skateboarding facility for beginner skateboarding use;
  - Option 2 Remove this facility and convert it to a grass lawn;
  - Option 3 Remove this facility and engage with local residents to determine a more appropriate use for the area.

## Questions?

