

Vancouver Board of Parks and Recreation

McBride Park Improvements

October 21, 2015

Visit the Park Board website at: vancouverparks.ca



- A. THAT the Vancouver Park Board approve the replacement of the existing playground at McBride Park, as proposed in this report;
- B. THAT the Vancouver Park Board approve a new community garden at McBride Park as described in this report; and
- C. THAT the Vancouver Park Board direct staff to terminate discussions about the possible closure of Waterloo Street between the eastern and western portions of McBride Park due to low public support.



McBride Park Context

N	_Jean Beatty
Hastings Mill Park	Park Park Site Volunteer Park Park
Jericho	Point Grey Bd
Beach Park	Tatlown Find The Tatlown Find
Los Range Dieger Langers Statistic Statistic	
	तिर्माति स्विति हेने लिता है है है
McBride	McBride
Park Christian Statistics Christian Statistics	
Jericho Hill Grounds	CARINE FRAME AND THE REPART BOARD
Sencio rin diodidas	
	WBroadway
	LART DEDITE MUTTE MENDE E. C. TO

Vancouver Board of Parks and Recreation | vancouverparks.ca




- 1.7 ha (4.2 acre) neighbourhood park
- Separated by Waterloo Street
- West side: tennis courts, playground & field house
- East side: sports fields, dogs



Park development projects (playground renewal and community garden) presented an opportunity to explore Waterloo Street closure concurrently



Existing Site Conditions - Playground



View of playground and mature trees from W 5th Ave looking north



Existing Site Conditions - Playground



View of playground, field house, tennis courts from W 5th Ave



Existing Site Conditions - Garden Location



View of lawn area proposed for community garden



Existing Site Conditions - Waterloo Street



View of Waterloo St. from W 4th Ave looking south



June 2015:

Open house held on site to present park development projects and road closure opportunity

- Playground renovation
- A new community garden
- Park expansion through possible closure of Waterloo St.

Summer 2015:

Public input received and reviewed

- Online survey June 20 July 3
- Large public response (emails, letters and phone calls)
- Private online petition through change.org to support park improvements and road closure

August 2015:

FOI request regarding Waterloo St. closure received and responded to





Waterloo St closed for the open house which included:

• Display boards, artist in residence performances, light refreshments, chalk drawing, and a paper survey



The consultation was advertised via:

- Project signs in the park
- Posters in businesses along W 4th Ave
- Email invitation to Talk Vancouver members living close to the park (V6K postal code)
- Fliers delivered to homes in a two block radius around the Park
- Messaging via City and Park Board social media accounts



A total of 273 respondents completed the questionnaire which was accessed in the following ways:

- Open invitation on the City of Vancouver website
- A paper survey at the open house on June 20
- Email invitation sent to Talk Vancouver members who lived in the FSA closest to the park (V6K)



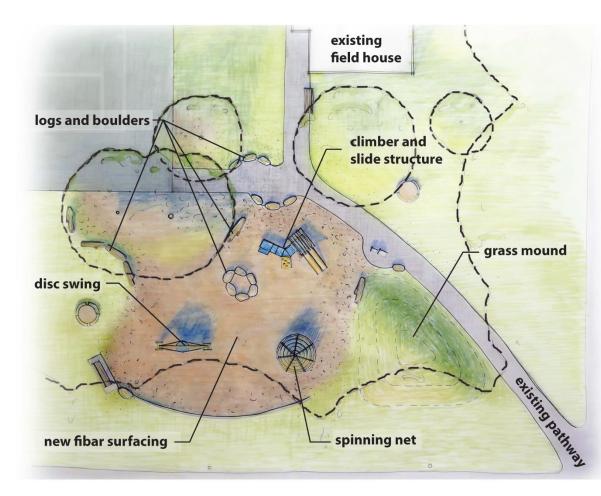
Who did we hear from?

- 93% of respondents live in proximity to the park
- Approximately 1/3 of respondents had children under the age of 17 in their home
- All age groups were evenly represented with a slightly higher response from the age category of 60 and older



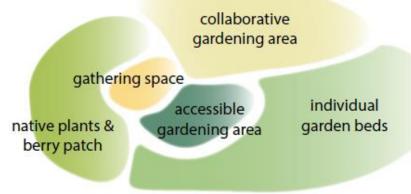


- Good support for the new playground (62%), with 15% neutral, 19% opposed, and 4% unsure
- Shifts playground west to one side of path
- Preferred elements of the new design: natural elements for play and informal seating (56%) and the new grass berm
- Least favoured element: disc swing (21%)





- Moderate support for the community garden (55%), with 18% neutral, 20% opposed and 5% unsure
- Benefits identified: food sustainability, community connections, gardening opportunities for those without land
- Concerns : how plots are assigned & maintained, theft
- Native plant and berry patch is most favoured as identified by just under a third surveyed (32%)
- Positive response to the individual and communal plots and community gathering spaces





Recommended Locations: Community Garden





- Along the edge of W 4th Ave
- Acts as buffer for park users
- Animates a new part of the park
- Minimizes impact to passive space

- Along the edge of tennis courts
- Animates a new part of the park
- Minimizes impact to passive space



- Lack of consensus on road closure (53%), with 44% opposed, 2% neutral and 1% unsure
- There is a clear divide in opinion about the proposal and not enough support to proceed





- Parks and Recreation For All:
 - Accessibility for all ages and abilities
 - Playground with natural play features
 - Seating and lounging areas
- Leader in Greening:
 - Local food source with pollinator beds





Excellence in Resource Management:

- Retain existing trees on site
- Salvaged boulders & logs
- Increased permeability for storm water infiltration
- High durability and low maintenance design
- Engaging People:
 - 1 community open house
 - Interdepartmental collaboration (CoV Planning/Engineering)



Greenest City 2020 Action Plan

- GOAL 6: Access to Nature
 - Improving the city's green spaces makes people more likely to use them, which benefits physical and emotional health
 - Contributes to our sense of community by creating places for recreation activities, for children to play and for neighbours to meet and socialize
- GOAL 10: Local Food
 - Reducing the distance from farm to plate, also reduces our ecological footprint
 - Community gardens provide an opportunity for neighbours to work together, for garden education, and increases access to nutritional food sources



Playground

- **October:** Consultant completes construction drawing package
- **December:** ITT award for construction
- Jan April: Construction
- Spring 2016: Playground opens

Community Garden

- November: Community garden concept revised
- **December:** License agreement with Village Vancouver
- **February:** Construction and community build
- Spring 2016: Community garden opens



- A. THAT the Vancouver Park Board approve the replacement of the existing playground at McBride Park, as proposed in this report;
- B. THAT the Vancouver Park Board approve a new educational and community garden at McBride Park as described in this report; and
- C. THAT the Vancouver Park Board supports the closure of Waterloo Street between the eastern and western portions of McBride Park in order to extend the park and green space, subject to a City of Vancouver led comprehensive public consultation and a detailed traffic management plan.

