

TO: Park Board Chair and Commissioners

FROM: General Manager – Vancouver Board of Parks and Recreation

SUBJECT: On Water, Vancouver's Non-motorized Watercraft Recreation

Strategy

RECOMMENDATION

A. THAT the Vancouver Park Board approve "On Water, Vancouver's Non-motorized Watercraft Recreation Strategy", as outlined in this report and attached as Appendix A, to guide the planning and design of non-motorized recreation facilities and programs in Vancouver: and

B. FURTHER THAT the Board endorse the 10-year Implementation Plan attached within Appendix A, as the basis for submissions to future capital budgets, the City's 2023-2032 Capital Strategic Outlook, and future capital plans.

REPORT SUMMARY

This report provides an overview of the proposed "On Water, Vancouver's Non-motorized Watercraft Recreation Strategy", which has been developed to guide the Park Board's future direction, implementation, and delivery of non-motorized watercraft recreation (Appendix A). It includes content highlights and an outline of the process undertaken to develop the strategy. The "On Water, Research + Analysis Report" (Appendix B) summarizes the extensive background research influencing the Strategy, including: demographics, trends, precedents, best practice review, current inventory and jurisdiction analysis. The "On Water User Map" (Appendix C) provides existing and potential non-motorized recreation users an overview of popular locations for watercraft activity, along with information about safety, facility, and amenity locations. The report also contains a comprehensive summary of the engagement process that guided the development of the Strategy.

BOARD AUTHORITY / PREVIOUS DECISIONS

As per the <u>Vancouver Charter</u>, the Park Board has exclusive jurisdiction and control over parkland use in the City of Vancouver, including any structures, programs and activities, fees, and improvements that occur within parks.

In 2012, the Board approved the <u>Park Board Strategic Framework</u>, which includes the following mission: "to provide, preserve and advocate for parks and recreation to benefit all people, communities and the environment".

On May 12, 2014, the Board endorsed the concepts outlined in the <u>Non-Motorized Boating Centre at Creekside Community Centre report</u>, which identified the need to undertake a comprehensive non-motorized boating strategy to guide the Park Board and the City to maximize use of existing facilities and better respond to emerging waterfront opportunities.

On July 25, 2016, the Board approved the motion titled <u>False Creek - Anchorage-Free Waters</u> <u>for Non-Motorized Races</u>, which directed staff to work with the Federal Ministry of Transport and City of Vancouver to investigate the possibility of creating designated anchorage-free areas in False Creek to support non-motorized watersport races, leisure paddling, and related recreational water activities, while also considering possible impacts to the surrounding residential neighbourhoods and boating community.

BACKGROUND

Vancouver benefits from many unique opportunities for on-water recreation. False Creek, Coal Harbour, Jericho and Spanish Banks, as well as the other waters and beaches along English Bay, are well-loved Vancouver destinations. The Park Board and City of Vancouver have provided non-motorized watercraft access for both local and regional populations for decades.

Over time, facility investment, maintenance, and service provider partnerships have evolved without a larger strategic vision. Many facilities are over-capacity, and service needs were not well understood. This has resulted in uneven levels of facility quality, public access, and stakeholder engagement. In addition clarity was needed to understand what priorities should guide future investment in non-motorized watercraft recreation.

Non-motorized watercraft refers to on-water recreation activities that involve small watercraft powered by people and/or natural elements. These include canoeing, kite surfing, rowing, dragon boating, outrigging, wind surfing, kayaking, paddle-boarding, and small craft sailing (not including motorized boats and large sailboats).

As noted in the May 2014 Board report for the new paddling centre at Creekside Community Centre, a False Creek non-motorized boating facility study was commissioned in late 2013 to review the existing facilities and programs. It identified the provision of improved paddling facilities to meet the existing programs offered at Creekside as the highest priority. This recommendation was implemented in 2016 with the opening of the new Creekside paddling centre. In order to support future plans for other non-motorized boating facilities, the report identified the need to develop a comprehensive strategy that would include: reviewing best practices, developing benchmarks & priorities; assessing capacity; identifying opportunities for collaboration; and developing an approach for long-term planning.

Jurisdiction

Waterways in Vancouver have complex jurisdiction, with many authorities and regulatory bodies having different, and often overlapping, responsibilities (see Figure 1). This complexity has sometimes contributed to confusion over responsibility and enforcement pertaining to waterways. The mapping of governance developed through the strategy process has assisted in clarifying where Park Board areas of responsibility lie and where other agencies have a lead role.

The governance model explained in the chart below does not preclude Indigenous rights and title to water resources. Future decisions about management of shared waterways must include consultation and collaboration with local First Nations.

Jurisdiction and responsibility Fisheries and Oceans Park Board City of Vancouver BC FLNRO Port of Moorage + anchoring **Access points + launching** Ecology / wildlife Water quality **Abandoned boats Permits for events** Marine structures **Enforcement of safety regulations** BC FLNRO: BC Ministry of Forests, Lands, Has primary responsibility Shares some responsibility A stakeholder, but no responsibility Natural Resources Operations & Rural

Figure 1: Jurisdiction and Responsibility for Waterways in Vancouver

DISCUSSION

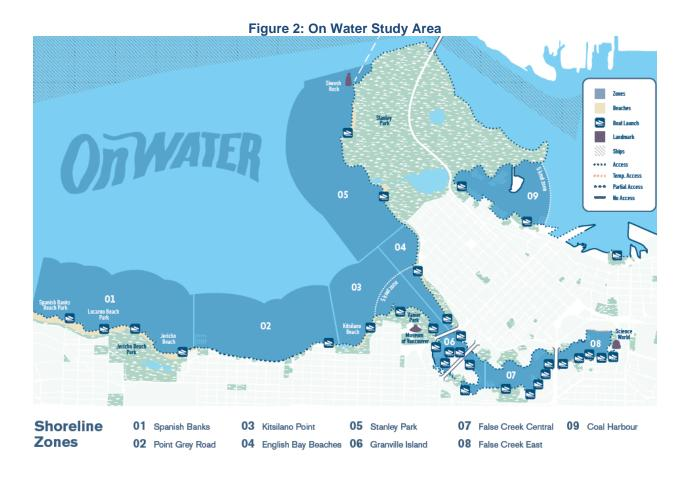
Development

In 2017, Park Board staff commenced a new strategy, now called "On Water, Vancouver's Non-motorized Watercraft Recreation Strategy" (Appendix A), with an aim to:

- provide an inventory of the non-motorized watercraft recreation system;
- learn from leading best practices;
- determine a framework to assess overall on-water capacity;
- develop service level benchmarks and priority areas of focus;
- identify potential opportunities for coordination among service providers;
- develop an approach to long-term service planning for non-motorized watercraft facilities;
- explore options for recreation and environmental protection zones; and
- provide a comprehensive and meaningful engagement process.

The study area for the On Water Strategy includes the waters of False Creek, Spanish Banks, English Bay, and the Burrard Inlet near Coal Harbour (see Figure 2). The Fraser River was not included due to its heavy industrial use, safety concerns related to its strong currents, and lack of facilities in the area.

Future updates to the strategy should consider expanding the scope to align with future increased recreational activity expected along the Fraser River.



The On Water Strategy builds on Park Board and City policy documents, ongoing planning processes and initiatives. It sets out a policy framework to improve access to water recreation, and non-motorized watercraft user experience over the next ten years. The strategy is supported by the "On Water, Research + Analysis Report" (Appendix B) which provides background research on the many influencing factors, including demographics, trends, precedents, best practices, current inventory and jurisdiction analysis.

The content of the On Water Strategy is organized through four types of statements, defined below and shown in Figure 3.

Vision: The declaration of On Water's overarching purpose and aspirations. It informs the supporting Directions, Strategies, and Actions that are proposed to guide decision making.

Direction: A desired outcome with a high-level aspiration or value that can guide and inspire strategies and actions across the spectrum of policies, designs or actions.

Strategy: A container for a set of actions intended to fulfill stated directions.

Action: A specific recommendation intended to fulfill stated strategies.

Vision

Directions

1 2 3 4 5 6 7 8 9 10

Actions

Figure 3: On Water Strategy Framework

Vision & Directions

The vision for the On Water Strategy was developed collaboratively with input from the public, the advisory committee and the staff and regulatory working groups:

Vancouver's marine environment is treasured as THE place for non-motorized watercraft experiences for all."

There are five directions, as follows:

Direction 1: Expand opportunities and participation

- Vancouver encourages all people to engage in non-motorized watercraft recreation.
- Facilities, amenities, and services will increase opportunities for many types of users.

Direction 2: Increase physical access to the water

- Vancouver celebrates the water's edge by improving and creating new connections between people and the waterfront.

Direction 3: Improve Safety

Vancouver provides safe and healthy non-motorized watercraft recreation.

Direction 4: Protect and enhance the environment

 Vancouver is a place where non-motorized watercraft recreation protects and enhances the natural environment.

Direction 5: Foster opportunities to socialize and build community.

Vancouverites connect through non-motorized watercraft recreation.

Strategies & Actions

There are ten strategies intended to achieve the directions, and which serve as "containers" for 45 specific supporting actions. Recognizing the jurisdictional complexity involved in local water based recreation, the actions fall into three categories:

- Park Board led: under the direct jurisdiction of the Park Board;
- Park Board enabled: led by others and enabled by the Park Board through codevelopment and co-delivery arrangements; and
- Park Board supported: developed and delivered entirely by other organizations and supported by the Park Board.

The strategies and their supporting actions are outlined in the On Water Strategy (Appendix A).

Engagement

The above vision, directions, and strategies were developed in consultation with a number of specific user groups and committees, following three phases of public engagement. The On Water Strategy included three rounds of public engagement, as follows:

Round 1

The first round of engagement (Jun 15 - Aug 30, 2017) notified residents about the project, and asked people to share what they value most about non-motorized watercraft activities in Vancouver, which activities they participate in, when and where they participate, and ideas for improvement. Engagement activities included the following:

- online survey with 1,246 respondents;
- 4 pop-up open houses at local events focused on non-motorized watercraft recreation such as the Dragon Boat Festival and Paddlefest at Jericho Beach;
- web presence with a link to project information and the online survey;
- posters and/or signs at all 26 Community Centres, 7 neighbourhood houses, 22 libraries,
 Heather & Burrard Civic Marinas, Jericho Sailing Centre, and the Boating Welcoming Centre; and
- social media, including Facebook advertisements and an Instagram photo competition.

Round 2

During the second round of engagement (Feb 19 - Mar 16, 2018), the project team drafted and tested a proposed vision and directions. The draft vision and directions were informed by public, staff, stakeholder and technical input. Engagement activities included the following:

- online survey with 942 respondents;
- 3 open house/workshops with 100 participants;
- 2 City of Vancouver Advisory Committee Meetings (Children and Youth Advisory Committee Meeting, Mobility Access Working Group);
- stakeholder meetings with the On Water Advisory Committee, Regulatory Working Group, and Staff Working Group (further details provided later in this report); and
- social media, including Facebook advertisements.

Round 3

The final round of consultation (May 21 - Jul 2, 2018) asked for feedback on the draft Strategies, Actions and gaps. Activities included the following:

- survey (available online and at events) with 487 respondents;
- 3 drop-in open houses and community workshops with 38 participants;
- 3 pop-up open houses at local events, with 409 people providing specific input and feedback on the draft strategies and actions; and
- social media, including Facebook advertisements.

The feedback from the final round of engagement indicated a high level of support for the draft On Water Strategy. The majority of respondents (80%) indicated that the proposed Actions capture what they'd like to see for non-motorized watercraft recreation in the future "Very well", or "Fairly well". A minority of respondents (12%) indicated that the proposed actions capture their aspirations "Not well", or "Not well at all". Respondents commented that the proposed actions mainly reflect their values and priorities, but that there is a critical need for more infrastructure and facilities to support non-motorized watercraft opportunities. Priorities in comments centred around three topics:

- increased funding and amenities at primary launching and event hosting sites (e.g. showers, storage, washrooms and gathering space);
- further support for planning and managing regular use of False Creek to ease conflicts between motorized and non-motorized users; and
- improvements to the marine and near shore environment, including water quality, specifically in False Creek.

In addition to broad public engagement, the project team also formed the following three groups:

External Advisory Committee

- helped the project team gain a clearer understanding of current service levels and facilities for non-motorized watercraft recreation; and
- included representatives from user groups, service providers, and other interest groups such as Jericho Sailing Centre, False Creek Rowing Club, and the Dragon Zone Paddling Club.

Regulatory Advisory Group

- provided advice on the complex jurisdiction and management of the waterways around Vancouver; and
- included representatives from Transport Canada, Canadian Coast Guard, Vancouver Police Department Marine Unit, the Port of Vancouver, the Department of Fisheries and Oceans, and Ministry of Forests, Lands, Natural Resource Operations and Rural Development.

Staff Working Group

- offered guidance and input ranging from water quality and sustainability to programming, facilities and maintenance; and
- included Park Board and City staff.

NEXT STEPS

Implementation

A detailed implementation plan is included in the On Water Strategy (Appendix A, page 33). It describes planned actions and alignment with work currently under way that aligns with the Strategy, along with actions planned over the next 10 years to help achieve the Vision. The implementation plan identifies who is responsible, other supporting policies or projects, and expected schedule.

Quick start projects anticipated to begin within the coming year include:

- produce and share the new On Water user map (Appendix C);
- initiate facility and accessibility assessments at Park Board launch points to establish priorities for maintenance and improvements;
- upgrade the Alder Bay Dock facility adjacent to the False Creek Community Centre;
- initiate process to include water-based recreation programs as part of the Park Board's leisure access program;
- work with recreation programming and develop options for delivering more learn-to-paddle programs;
- evaluate opportunities to provide designated launch areas at beaches and parks managed by the Park Board; and
- begin to update site signage at Park Board facilities to identify safe launch points and non-motorized watercraft recreation areas.

The City of Vancouver is also responsible for a Blueways Program. This program, which began in 1995, is intended to:

- encourage and support a diversity of waterfront uses, activities and structures that recognize a variety of users;
- assess, protect and enhance waterfront habitat;
- protect water-based industry; and
- increase public access to and along the waterfront.

Park Board staff foresee working with City Engineering staff on complementary projects, such as a broader plan for False Creek..

Monitoring and Evaluation

To monitor the progress and success of the On Water Strategy, staff are establishing performance indicators and plan to report back to the Park Board and the public every two years. These indicators include:

Expand opportunities and participation

- Development of a Vancouver Open Water Sports user group akin to the Vancouver Field Sport Federation that meets regularly and liaises with Park Board staff.

- Number of non-motorized watercraft program sessions and events offered through the Park Board or through Park Board partners or cooperators.

Increase physical access to the water

- Number of universal design features included to support non-motorized watercraft use.

Improve safety and access to information

- Provide updates to the On Water user map every 2 years.
- Presence of online non-motorized watercraft safety information and resources and clear and engaging in-park signage related to water safety, reviewed every 2 years.

Protect and enhance the environment

- Area of habitat enhancement projects completed on the shorelines of Vancouver.

Foster opportunities to socialize and build community

- Number of agreements with stakeholder groups updated within the last 5 years.
- Number of publicly available gathering spaces, within 200m of non-motorized watercraft access locations identified on the user map.

Financial Considerations

While some of the elements in the Implementation section of the strategy can be addressed with existing resources or through current projects that are underway, new funding will be required for most of the implementation actions and associated staffing. Funding for future implementation phases will be sought through the four-year Capital Planning process, partnerships, and co-funding opportunities.

CONCLUSION

The On Water Strategy was developed and supported through a comprehensive public engagement process. It describes the current state of non-motorized watercraft facilities and activities, and proposes strategies to deliver on five key directions over the next ten years to help bring Vancouver closer to a vision for high-quality, accessible non-motorized watercraft recreation.

General Manager's Office Vancouver Board of Parks and Recreation Vancouver, BC

Prepared by:

E. Embley, Planning, Policy & Environment

/ee/jk/clc



OMMATER

Vancouver's Non-motorized Watercraft Recreation Strategy DRAFT

June 2019



APPENDIX A

ACKNOWLEDGMENTS

This strategy is intended to address recreational uses of the waterways in and around the city of Vancouver. Vancouver is a large and growing city that lies within the traditional and ancestral territory of the Musqueam, Squamish, and Tsleil-Waututh Nations. The Park Board recognizes that Musqueam, Squamish, and Tsleil-Waututh people are intrinsically connected to local waters and they maintain Rights and Title over these waterways, as described the United Nations Declaration on the Rights of Indigenous Peoples.

This strategy was developed after an analysis of non-Indigenous use of the water and is based on a non-Indigenous understanding of these waters. The strategy is intended to guide that use. The Park Board aims to provide, preserve and advocate for parks and recreation to benefit all people, communities and the environment, and this strategy focuses on improving how water-based recreation supports this mission. Recreational use has an impact on Indigenous peoples' use of the water and the ecosystems within it, and as such, further work with Musqueam, Squamish, and Tsleil-Waututh governments is needed to consider recreational use in their traditional territory.

VANCOUVER BOARD OF PARKS AND RECREATION

Commissioners

Stuart Mackinnon, Chair

Tricia Barker

John Coupar

Dave Demers Camil Dumont

Gwen Giesbrecht

John Irwin

Senior Management Team

Malcolm Bromley, General Manager Shauna Wilton, Deputy General Manager Dave Hutch, Director Planning and Development Donnie Rosa, Director Recreation

Staff Project Team

Erin Embley, Project Manager Megan Herod, Planner Doug Shearer, Manager Planning, Policy and Environment Tate White, Planner

STAFF WORKING GROUP

Vancouver Board of Parks and Recreation

Tiina Mack, Manager of Park Development
Debra Barnes, Landscape Architect
Erica MacDonald, Manager of Recreation
Tim Collins, Supervisor, Commercial Operations
Octavio Silva, Manager of Business Development
Catarina Gomes, Senior Planner
Nick Page, Biologist
Jeff Whitehead, Manager, Park Operations
Amanda Mitchell, Public Engagement Specialist

STAFF WORKING GROUP, CONT'D

City of Vancouver

Matthew Halverson, Real Estate and Facilities Management Michael Leong, Transit Design Engineer Margot Davis, Manager of Environmental Services

CONSULTANTS

HCMA Architecture + Design

Melissa Higgs, Principal, Architect AIBC

Vanessa Konn, Architect AIBC Marni Robinson, Director of Community + Stakeholder Engagement

Femi Coppi, Communication + Experiential Designer Byron Theriault, Communication + Experiential Designer

MODUS Planning, Design + Engagement

Daniella Fergusson, Principal

Krystie Babalos, Planning + Engagement Specialist Elsie Achugbue, Planning + Engagement Specialist Stacey Forrester, Engagement Coordinator

Urban Systems

Catherine Berris, Community Planner + Landscape Architect Bill Gushue, Senior GIS Analyst

Moffatt & Nichol

Michelle Ng, Project Engineer

Hemmera

Scott Northrup, Project Director

REGULATORY WORKING GROUP

Ada Tam, Manager, Office of Boating Safety, Transport Canada Jamie Gibson and Janet Stringer, Police Constable, Vancouver Police Department

Michele Fung, Boating Safety Officer, Transport Canada Sean Baxter, Manager, Marine Operations and Assistant Harbour Master at Vancouver Fraser Port Authority

Thayer Nugent, Senior Licensed Authorizations Officer, Ministry of Forests, Lands and Natural Resource Operations

STAKEHOLDER ADVISORY GROUP

Ann Phelps, Dragon Boat BC

Chris Ladner, Alpaca Enterprises, LTD.

Diane Tam, False Creek Racing Canoe Club

Eva Lange and Rose Gardner, Ecomarine Paddlesport Centres

Gwendal Castellan, Tourism Vancouver

Julia Hayos, False Creek Community Association

Karen Devitt, Bird Studies Canada,

Karin Hartner and Lorraine Sharpsteen, Sea Kayak

Association of BC

Mike Billy and Denise Billy, Squamish Nations

Mike Cotter, Jericho Sailing Centre

Robert Holley, BC Marine Trails Network Association

Rob Varnel, Pacific Reach Paddling Club, Dragon Boat

Canada, Canadian Outrigger Racing Association

Shawn Wilson and Rob Viereck, False Creek Nautical Residents

Sheridan MacRae, Kitsilano Yacht Club

Simon Litherland, False Creek Rowing Club

Stephen Hunter, Sam Sullivan Disability Foundation / BCMOS



Table of Contents

Executive Summary		
Introduction About the Strategy Key Insights Context, Opportunities + Challenges Public Engagement Summary Global Trends		4 5
		8 9 12 15
Vision + Directions Strategy Structure + Definitions Vision + Directions		17 18 19
Strategies + Actions		20
Strategy 1	Provide facilities that serve all users.	22
Strategy 2	Provide and support programs and services for diverse activities and abilities.	23
Strategy 3	Share information to enhance the quality and diversity of on-water experiences.	24
Strategy 4	Increase access points for non-motorized watercraft along Vancouver's water edge.	25
Strategy 5	Communicate and share information necessary for safe non-motorized watercraft recreation.	26
Strategy 6	Support more efficient management and greater enforcement of marine regulations.	27
Strategy 7	Support remediation, enhancement, and protection of marine and shoreline habitat.	28 29
Strategy 8	Encourage and support environmental stewardship. Expand cooperation with and among stakeholders.	30
Strategy 9 Strategy 10	Support engagement and community building to promote non-motorized watercraft use.	31
10-Year Impleme	ntation Plan	32





Executive Summary

Vancouver is a city surrounded by water – this relationship shapes us, inspires us and defines us. Our relationship to the waterfront is what sets us apart on the global stage of world-class cities and is a key part of our identity – from our iconic seawall to our sensational beaches, both in the heart of the urban core and at the city's more naturalized edges. Stanley Park, the North Shore mountains, and the city itself provide dramatic backdrops; views from English Bay, False Creek and Coal Harbour are unparalleled. Vancouver's geography provides unique opportunities for recreation on – and connection to – our surrounding waters.

In 2012, the Vancouver Board of Parks and Recreation (Park Board) developed a Strategic Plan with the mission to "provide, preserve and advocate for parks and recreation to benefit all people, communities and the environment." Given Vancouver's coastal geography, there is a unique opportunity for waterbased recreation to support this mission. Although the Park Board and City of Vancouver have provided facilities for decades, over time, facility investment, maintenance and service provider partnerships have evolved without a larger strategic vision. This has resulted in uneven levels of facility quality, public access, and stakeholder engagement. In 2017, the Park Board began work on a comprehensive and interdisciplinary 10-year strategic plan for non-motorized watercraft activity in Vancouver's public waterways.

The vision for the future of non-motorized watercraft in Vancouver is titled On Water. On Water is based on the following principles: a thorough understanding of the current condition of existing public waterway infrastructure (including current usage patterns, physical access points, geographic, environmental, regulatory and jurisdictional opportunities and constraints, as well as an understanding of current non-motorized watercraft program offerings); a comprehensive engagement strategy; collaboration with an Advisory Committee comprised of members representing stakeholder groups; recognition of current city-wide projects and aspirations; and a global outlook to find insight and inspiration based on current and future trends, best practices, and innovative on-water experiences.

On Water was developed through three phases:

Phase 1: Current State Analysis, Forecast, Vision

Phase 2: Testing the Water

Phase 3: Test and Finalize Strategy

On Water provides the Park Board recommendations for strategic directions and an implementation plan. It provides direction for non-motorized watercraft services and guidance for planning related to both existing facilities and future non-motorized watercraft facilities.

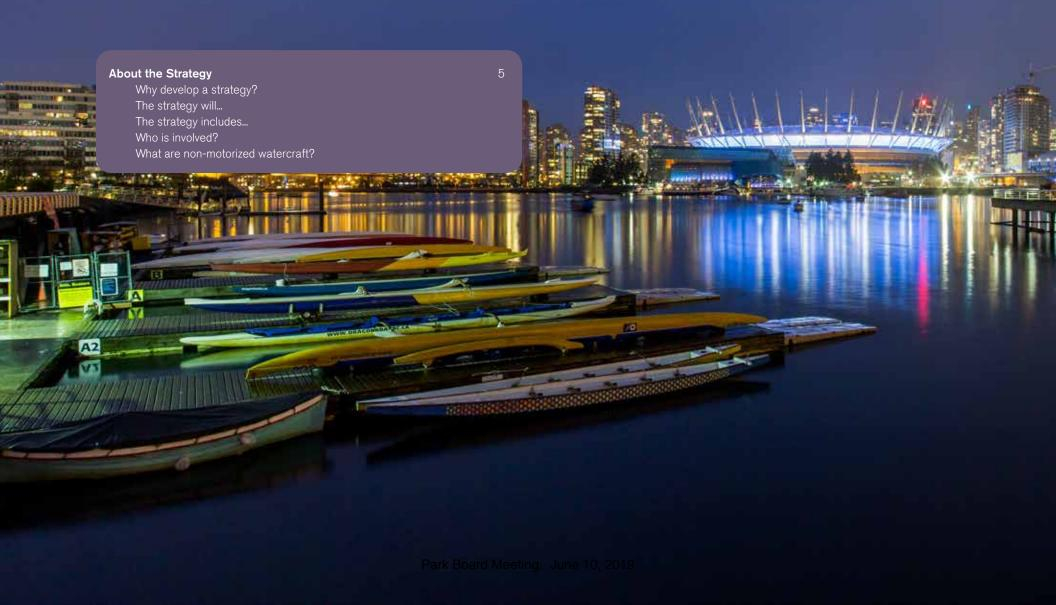
Key recommendations include a focus on five Directions:

- 1. Expand opportunities and participation.
- 2. Increase physical access to the water.
- 3. Improve safety.
- 4. Protect and enhance the environment.
- 5. Foster opportunities to socialize and build community.

Each direction includes a range of supporting Strategies and Actions. Actions are considered based on cost, time, and the ability of the Park Board to implement. See pages 17-31 for detailed information on recommended Directions, Strategies and Actions.

APPENDIX A

Introduction





About the Strategy

Why develop a strategy?

Developing a strategy for non-motorized watercraft recreation will help to enhance the public's use of and access to non-motorized watercraft opportunities on our shared waterfront.

Previous Park Board studies outlined the need for a strategic look at user needs, service levels, and infrastructure priorities to guide investment and planning. The direction from the Park Board, combined with requests from users, led to the development of *On Water*, a strategic outlook and 10-year implementation plan.

EARLY STUDIES

In 1996, Vancouver City Council initiated a Water Opportunities Advisory Group and a Blueways Program to develop a vision for the preservation and protection of Vancouver's waterfront environment in response to concerns over the loss of diversity on our waterfront. In 1998, Council approved *Blueways Policies and Guidelines*. This document aligns with current Park Board initiatives and it informed the development of the *On Water* Strategy.

RECENT STUDIES

In 2014, a preliminary analysis of non-motorized watercraft activities and inventory was undertaken focusing on six major facilities for non-motorized watercraft.

A subsequent Project Definition Report on the False Creek Non-Motorized Boating Facility – Phase 1 was developed, recommending a permanent home for Vancouver's paddling community located in the east basin of False Creek. The Park Board approved the resulting design concept, which included floating docks and small storage buildings to support paddling equipment and non-motorized boats connected to the shoreline via accessible ramps. The Creekside Paddling Centre was completed in 2016 and is located next to Creekside Community Centre. It currently supports Dragon Boat BC and British Columbia Mobility Opportunities Society operations.

The Project Definition Report on the False Creek Non-Motorized Boating Facility – Phase 1 also outlined other infrastructure needed in addition to the Creekside Paddling Centre as a second phase of the project. However, it was acknowledged that prior to further significant expenditure, a thorough analysis of user needs, equity and associated service levels was necessary. This initiative became the On Water Strategy. The aim of this Park Board-led strategy is to provide a comprehensive user analysis with a city-wide focus, to guide the future of non-motorized watercraft recreation in Vancouver in an equitable, informed and fiscally-responsible manner.

On Water sits within an existing policy framework and specifically aligns with the following Policy and Strategies:

- Vancouver Park Board Strategic Plan
- Greenest City Action Plan
- Healthy City Strategy
- Biodiversity Strategy
- VanPlav
- Parks and Recreation Services Master Plan (pending)

JURISDICTION

Most coastal water bodies with high demand for use and navigation are regulated through Port Authorities or Small Craft Harbours. In Vancouver, there are many regulatory bodies with varying responsibility. Burrard Inlet is regulated by the Port of Vancouver and False Creek is regulated by Transport Canada and the City of Vancouver. In 2008, the Vessel Operations Restriction Regulations (VORR) replaced the existing Boating Restriction Regulations that applied to False Creek. The following year, the City of Vancouver began administering and enforcing the VORR through a Memorandum of Understanding between Transport Canada, Marine Branch Pacific Region and the City. Although this change has improved safety measures, ensured unrestricted access to False Creek and opened the waters to more recreational users, ongoing issues regarding capacity and conflicts between users continue.



The study area includes the waters of False Creek, Spanish Banks, English Bay and the Burrard Inlet near Coal Harbour, shown in the map below.





The strategy...

- Drew on the expertise and experience of non-motorized water recreation users, advisory committee members, Park Board and City staff, regulatory bodies and the general public.
- Provides analysis of non-motorized watercraft service levels and waterway jurisdiction to inform recommendations that guide future planning relating to non-motorized watercraft facilities and emerging waterfront opportunities.
- Explored opportunities for ecological and recreational protection zones.
- Developed a long-range vision to guide future use and equitable access of Vancouver's waterfront.
- Assisted the Park Board in ensuring Vancouver's waterway recreation infrastructure meets the needs of a broad range of users.
- Guided facility investment, maintenance, and service provider partnerships.

The strategy includes...

- Recommendations on topics including:
 - Improving education and safety.
 - Increasing water access and launching sites for public use.
 - Enforcing water regulations to minimize conflicts with motorized watercraft.
 - Expanding environmental protection opportunities.
 - Building community through recreation facilities.
 - Improving facilities with increased storage capacity.

- Creating universally accessible waterfront infrastructure.
- Supporting user groups and cooperation.
- Providing amenities needed for water use.

Who was involved?

PLANNING TEAM

The Park Board staff, leading the project, are working with a team of consultants including various experts in the fields of planning, recreation, design, engineering, public engagement, and environment. Together they form the On Water planning team.

STAFF WORKING GROUP

The planning team created a staff working group from a range of staff from within the Park Board and the City of Vancouver. The staff working group provides guidance and input ranging from water quality and sustainability to facilities and maintenance.

ADVISORY COMMITTEE

The Park Board created an advisory committee to help gain a clearer understanding of the current service levels and facilities for non-motorized watercraft recreation. The advisory committee consists of representatives from user groups, service providers, and other interest groups.

REGULATORY WORKING GROUP

The Park Board assembled a team of staff from regulatory agencies to provide advice on the complex jurisdiction and management of our waterways. The regulatory working group includes representatives from Transport Canada, Vancouver Police Department Marine Unit, the Port of Vancouver, and the Ministry of Forests, Lands, Natural Resources Operations & Rural Development.

COMMUNITY

Three phases of community and stakeholder engagement were completed. For more information on what we heard and learned, see pages 12-14.

What are non-motorized watercraft?

For the purpose of this study, the term "non-motorized watercraft" is defined as on-water recreation activities involving small watercraft powered by people and other natural elements. There is a wide range in types of non-motorized watercraft activities popular in Vancouver, including:



Canoeing



Dragon Boating Outrigging



Kayaking



Kite Surfina

Paddle Boarding



Rowing



Wind Surfing



Small Craft Sailing

APPENDIX A Key Insights Context, Opportunities and Challenges Public Engagement Summary Global Trends Park Board Meeting: June 10, 2019

Context, Opportunities + Challenges

From our research and analysis here's what we've learned about Vancouver's waterfront, marine areas, and non-motorized watercraft users. For more detailed information, refer to the *On Water Research + Analysis Report*.

Context

STUDY AREA

The study area included the waters of False Creek, Spanish Banks, English Bay and the Burrard Inlet near Coal Harbour. The Fraser River was not included at this time due to its heavy industrial use, safety concerns related to its strong flows and lack of facilities in the area.

MARINE ENVIRONMENT

- There is a large tidal range in Vancouver with the difference between high and low tide reaching maximums of just over 5 metres.
- Burrard Inlet supports a diverse ecosystem.
 Nearshore habitat includes approximately 63 fish species (such as pacific herring, lingcod, and rock sole), many shore and seabirds (such as cormorants, herons, kingfishers, and owls) and harbour seals.
- The foreshore (the area between the high and low water mark) has been greatly modified by landfill and dredging for industrial activity
- Habitat Island is the only naturalized area along the water in False Creek.

JURISDICTION

Vancouver's waterways have complex jurisdiction with many authorities and regulatory bodies with each authority having different, and often overlapping, responsibilities which causes a challenge in managing waterways. See the chart of responsibilities below. The following page provides an overview of each authority and regulatory body and their primary rights and responsibilities.

The governance model explained in the chart below does not preclude Indigenous rights and title to water resources. Moving forward, decision making about management of our shared waterways must include consultation and collaboration with local First Nations.

Jurisdiction and responsibility

Moorage + anchoring

Access points + launching

Ecology / wildlife

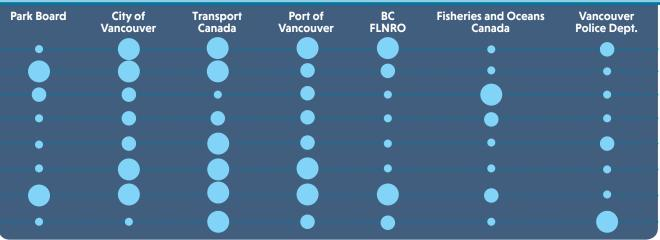
Water quality

Abandoned boats

Permits for events

Marine structures

Enforcement of safety regulations



BC FLNRO: BC Ministry of Forests, Lands, Natural Resources Operations & Rural Development Has primary responsibility

Shares some responsibility

A stakeholder, but no responsibility

APPENDIX A



Context

CANADIAN COAST GUARD (Agency within DFO)

 Responsible for services and programs that contribute to the safety, security, accessibility and environmental protection of Canada's waterways.

CITY OF VANCOUVER

- Authority to plan and regulate land use adjacent to the waterfront or in some cases land that extends into the water.
- Manages mooring regulations in False Creek through a Memorandum of Understanding with Transport Canada.
- Issues permits for anchoring in False Creek for extended periods.
- Owns and operates most public docks.

ENVIRONMENT AND CLIMATE CHANGE CANADA

- Responsible for conserving and protecting all aspects of our environment: land, water, air and wildlife, including pollution prevention.
- Monitors air and water quality and emissions of greenhouse gases.

FISHERIES AND OCEANS CANADA (DFO)

- Has the lead federal role in managing Canada's fisheries and safeguarding its waters, including responsibility for marine mammal protection.
- Manages and protects anadromous fish populations and habitats, including shoreline "riparian" habitats.

 Conducts project reviews under the Fisheries Act (no harm to fish).

LANDOWNERS - FEE SIMPLE

- Have riparian rights that run with the upland property which includes the right to access the natural boundary of their property to water for navigation purposes.
- Structures along the shoreline need to respect private landowner's riparian rights.

LANDOWNERS - PORT/INDUSTRIAL

- Have rights to conduct business, established mostly through Port of Vancouver regulations.
- Industrial owners need access for large vessels and equipment.

MINISTRY OF FORESTS, LANDS, NATURAL RESOURCE OPERATIONS & RURAL DEVELOPMENT (FLNRO)

- Responsible for stewardship of Provincial Crown Land, which includes most of the foreshore (area between high and low water) and the beds of water bodies.
- Can grant a foreshore lease, permit or license of occupation under the Land Act, which is required for any dock or structure within the foreshore or on the water.
- Can allocate a head lease, which is a lease of water area for a specific use or purpose.

PORT OF VANCOUVER

- Responsible for maintaining the safe and efficient movement of marine traffic within the Port of Vancouver, and overseeing harbour development.
- Issues permits for marine events in their jurisdiction, which does not include False Creek.

TRANSPORT CANADA

- Enforces shipping and navigation regulations to provide a safe and secure transportation system with reliable and efficient movement of goods and people.
- Provides the Vessel Operation Restriction Regulations (VORR) which outlines regulations for vessels in specific areas.

VANCOUVER PARK BOARD

- Provides, preserves, and advocates for parks and recreation services to benefit residents' communities, and the environment in Vancouver.
- Regulates prohibition of motorized boats and devices near swimming beaches and fishing from or adjacent to swimming beaches.
- Manages waterfront facilities on Park Board managed land.

VANCOUVER POLICE DEPARTMENT

- Patrol waters off Vancouver.
- Can issue tickets for violations of the 5-knot speed zones in Coal Harbour and False Creek.
- Can issue tickets for mooring too long under the Federal Contraventions Act.



Opportunities

LOCATION

- Vancouver is a city surrounded by water this is a key part of our identity. Vancouver's geography provides unique opportunities for recreation on – and engagement with – our surrounding waters.
- False Creek is sheltered from the elements, lending itself to non-motorized watercraft recreation.
- Vancouver's climate can support non-motorized watercraft recreation most of the year

INFRASTRUCTURE

- Vancouver has 4 major facilities dedicated to non-motorized watercraft, and 5 other facilities that support this use. Beaches are available for launching, but don't have designated locations.
- Vancouver's newest facilities are the Creekside Paddling Centre and the washrooms, docks, and launching ramps at Vanier Park.
- An Alder Bay dock renewal project is currently underway.
- There are 11 ferry docks of which 7 allow small watercraft to dock.
- The seawall is the world's longest uninterrupted waterfront path at 28km long and wraps around most of the study area.

"One of the best
things about Vancouver
is its many waterways;
gorgeous to look at, a cooling
effect on warm days and
welcoming for the soul!"

- Public Engagement Respondent

Challenges

INFRASTRUCTURE

- There are currently no specified beach locations for launching non-motorized watercraft.
- Only two major facilities are universally accessible. Due to significant differences between high and low tide, many of Vancouver's existing docks present accessibility challenges due to the steepness of the ramps.
- There are currently no dedicated spaces for non-motorized watercraft recreation or events, requiring extensive coordination to stage events and ensure the safety of all water users.
- There are no destination landings, such as floating tie-up locations for temporary docking.
- There is insufficient watercraft storage to meet the demand, especially in the summer.

- There are few shoreline facilities where the public can launch non-motorized watercraft and use support facilities without having a membership.
- There are few opportunities for the public to gain access to the water in False Creek.
- There are currently few naturalized areas on the water.
- Many shoreline facilities are not within easy access of transit, and convenient parking is limited.
- Few of the shoreline access points offer multi-purpose amenities with opportunities for launching of watercraft, seating, social gathering, food services, and support infrastructure.
- Five facilities require upgrades—three are in fair condition, two are in poor condition (the two poor condition ferry docks are in the process of being upgraded). Most of the facilities have not been evaluated, and priorities for condition assessments have not been determined.

WATER QUALITY

 Residual industrial contaminants, sewer overflow and motorized watercraft use influence water quality in Burrard Inlet. The City of Vancouver is undertaking work with other agencies including Metro Vancouver and Transport Canada on improving water quality in False Creek and Burrard Inlet.



Public Engagement Summary

In Phase 1, we asked the community to identify challenges and opportunities for non-motorized watercraft recreation. We heard from 1,246 respondents.

During the first phase of public engagement, the Park Board conducted a preliminary survey from June 15 to August 30, 2017 to better understand:

- who participates in Vancouver's non-motorized watercraft activities
- what activities they participate in
- popular times and locations for activities

In addition to the survey, Park Board staff held pop-up consultation at four water recreation-based events.

The top three activities respondents participate in (respondents could select more than one) were: X X 53% When asked to select one favourite non-motorized boating activity, the top three activities became: X **34**% **15**% **13**% Sailing

PHASE 1 KEY FINDINGS

Organized club or competitive team activities:

- dragon boating
- outrigger

Solo or informal group activities:

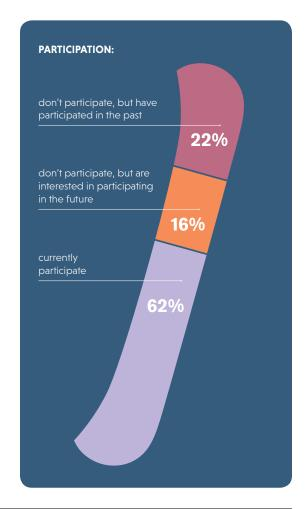
- kite surfing
- wind surfing
- canoeing
- sailing
- paddle boarding
- rowing
- kayaking

Respondents participate on a weekly or monthly basis in the summer, spring and fall. Organized team and competitive participants are more active year-round and in early morning.

False Creek and English Bay are popular launch sites and destinations. Respondents value the proximity of Vancouver's waterways, the opportunity for outdoor recreation, and the natural beauty.

Respondents noted the opportunity to build community in Vancouver and work towards reconciliation with Indigenous peoples. Respondents also noted that Vancouver's waterways should be accessible for all, regardless of income and ability.

For more detailed information on Phase 1 engagement, refer to the On Water Research + Analysis Report.









In Phase 2, we asked the community to give us feedback on a draft Vision and Directions, as well as preliminary ideas for Strategies and Actions. We heard from 942 respondents.

From February 19 - March 16, 2018, we asked for feedback through an on-line survey, open house / workshops and meetings to better understand:

- what's working well and what's not
- how the draft Vision and Directions captures the aspiration for the future of non-motorized watercraft recreation
- safety and water jurisdiction

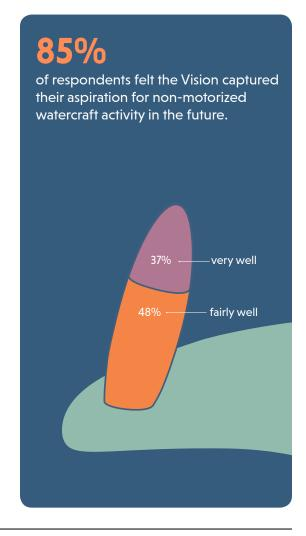
We held three open house / workshops during the survey period and attended two City Advisory Committee meetings.

Based on what we heard and learned in Phase 1 through engagement and research, a draft Vision and Directions were developed. We asked respondents to identify what was important to them and potential actions to support the Vision and Directions.

PHASE 2 KEY FINDINGS

The majority of respondents identified each of the Directions as being very important or somewhat important.

For more detailed information on Phase 2 engagement, refer to the *On Water Research + Analysis Report*.



Top: Creekside Community Centre, February 27, 2018 Middle: Jericho Sailing Club, March 10, 2018 Bottom: CityLab, March 5, 2018



In Phase 3, we asked the community to tell us how well the draft Strategies and Actions achieve the Vision, and to let us know if there's other Strategies or Actions we should be considering. We heard from 487 respondents.

The third phase of engagement included an online survey, three open house / workshops and three popup events between May 21 and July 2, 2018 to better understand:

- how well the draft Strategies and Actions achieve the Vision
- what are the community's priorities for achieving the Vision
- if there is anything else we should be considering

For phase 3, the phase 2 engagement results, research and analysis was used to develop draft Strategies and Actions. The phase 3 survey then asked respondents to rank the draft Actions to help the planning team understand user priorities.

PHASE 3 KEY FINDINGS

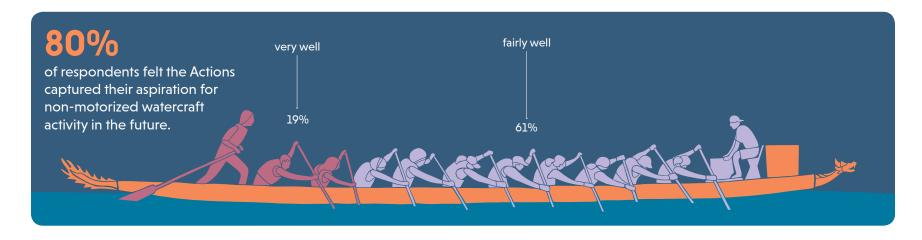
Based on what we heard during the Phase 3 public engagement, the Strategies and Actions were refined and updated to better reflect public input.

Overall, the majority of respondents (80 percent) indicated that the draft Actions capture what they would like to see for non-motorized watercraft recreation in the future either "very well" (19 percent) or "fairly well" (61 percent), while a minority of respondents (12 percent) indicated that the proposed actions capture their aspirations "not well" (7 percent) or "not well at all" (5 percent).

Respondents also provided additional comments that indicate the proposed Actions mainly reflect their values and priorities, yet there is a critical need for

more infrastructure and facilities to support on-water motorized watercraft opportunities.

For more detailed information on Phase 3 engagement, refer to the *On Water Research + Analysis Report*.





Global Trends

International Forecast

Research was undertaken to inform the *On Water* Strategy based on emerging trends, innovative research and best practices from around the world. We explored a few key trends including experientialism, the growth of the sharing economy, the rise of digital connectivity and how they could influence the future of waterfront activity in Vancouver.

EXPERIENTIALISM

This trend shows that people are spending more time and money on experiences than on purchasing material goods.¹ A growing population combined with smaller living spaces has resulted in a desire for owning fewer things.

Experiences can foster meaningful personal relationships or endeavours and leave a lasting impression. Activity, adventure, travel, sensory experiences and social gatherings are becoming more important than owning *things*.

How could EXPERIENTIALISM apply to On Water?

Vancouver is perfectly poised to continue attracting people to the waterfront and the city as a destination for watercraft activity.

Creating memorable experiences is important to the *On Water* Strategy. *On Water* can guide access, infrastructure and programming improvements, enhancing the on-water experiences for all users.



SHARING ECONOMY

In a rapidly densifying city with a high cost of living, residents have fewer resources and less space to store and maintain large equipment – including personal watercraft. This challenge creates a potential opportunity to align with the growing sharing economy. The sharing economy refers to people using peer-to-peer online platforms that provide access to underutilized shared goods and services.

How could SHARING ECONOMY apply to On Water?

Elsewhere, the sharing economy has worked well with high value and/or specialist items. Watercraft are a perfect example of this, with relatively high purchasing prices as well as maintenance and storage needs. The potential for peer-to-peer, brand-run or City-run sharing schemes could lower the cost of rental, create easier access or positioning and encourage greater participation in water-based activities. With widespread programs such as the Mobi ShawGo bike-share or CAR2GO, there is a good level of familiarity of sharing methods in Vancouver, and existing programs, such as 'Thingery' may be well suited to support this use.

APPENDIX A





DIGITAL CONNECTIVITY

There is no denying that digital platforms are, and will continue to be, an important way for people to connect. Our digitally-literate younger generations have come to expect on-demand services — particularly when it comes to information — and in turn, businesses can gather more data about their users than ever before.

Consumers are increasingly recording progress, competing against friends, turning physical activity into interactive games or sending health stats to their doctors.

How could DIGITAL CONNECTIVITY apply to On Water?

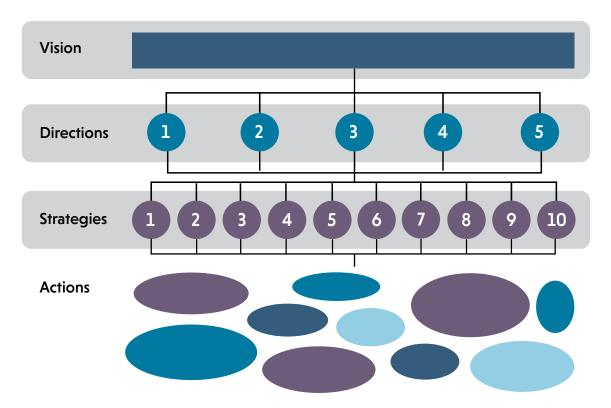
Communicating services, resources and their locations in digitally up-to-date ways is vital to reach current day audiences. Interactive maps and live information about the conditions would facilitate a better relationship between users and the water.





Strategy Structure + Definitions

On Water builds upon many relevant policy documents, ongoing processes and city-wide initiatives within the City of Vancouver and the Park Board to develop a Vision and Directions. The Vision and Directions are designed to guide implementation of more specific Strategies and Actions, but remain relevant and flexible to support the success of non-motorized watercraft recreation in Vancouver into the future.



How can we realize the Vision? By working towards five key Directions. These will be achieved through a variety of Strategies and Actions, which are explained in detail in the next section.

Definitions:

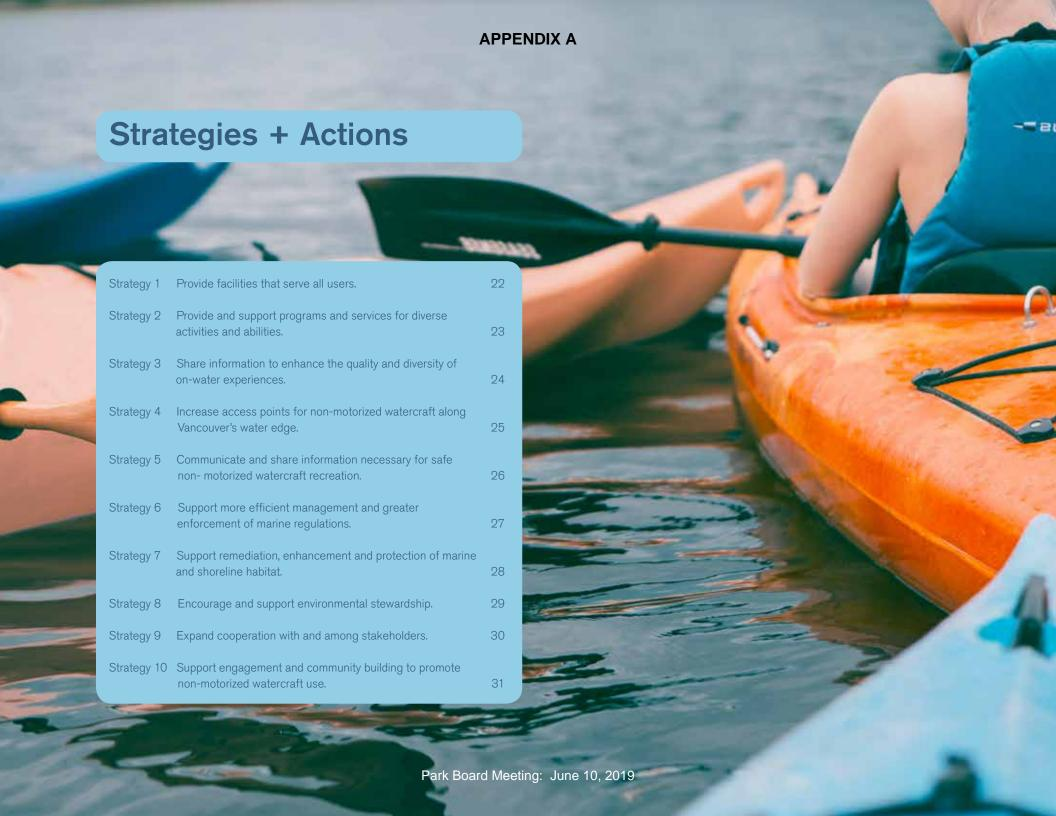
VISION: The role of the Vision is to declare *On Water*'s purpose and aspirations. It informs the supporting Directions, Strategies, and Actions that will be used to guide all future decision making.

DIRECTION: A general or specific desired outcome with a high-level aspiration or value that can guide and inspire Strategies and Actions across the spectrum of policies, designs or actions.

STRATEGY: A container for a set of Actions intended to fulfill stated Directions.

ACTION: A specific recommendation intended to fulfill stated Strategies.





APPENDIX A



Vision

Directions

Strategies

Actions

The draft Strategies and Actions are recommendations to achieve the *On Water* Vision and Directions.

While some Actions fall under the direct jurisdiction of the Park Board, some Actions will be led by others and enabled by the Park Board through codevelopment and co-delivery with partners. Other Actions will be developed and delivered entirely by other organizations and supported by the Park Board. Each set of Actions is shown as "Park Board led" (blue), "Park Board enabled" (purple) or "Park Board Supported" (orange) to help clarify how and by whom each Action can be delivered.

The Strategies and their supporting Actions are outlined in the following pages. While each Strategy directly supports a Direction, many Strategies also support multiple Directions.

Cities around the world are working towards similar improvements and innovation. Case studies are shown adjacent to related Strategies and Actions for context. For more precedents, see the *On Water Research + Analysis Report*.





Strategies + Actions



Direction 1 Expand opportunities and participation.

Vision

Directions

Strategies

Actions

PARK BOARD LED

Actions developed and delivered by the Park Board.

PARK BOARD SUPPORTED

Actions supported and advocated for by the Park Board.

Strategy 1 Provide facilities that serve all users. Also supports Directions 2, 4 and 5.

8

8

- **1.1** Complete facility and accessibility assessments at Park Board launch points, (e.g. docks, ramps) to establish priorities for maintenance and improvements.
- 1.2 Integrate universal accessibility into design and maintenance activities in existing and new facilities
- 1.3 Support equal access for all nonmotorized watercraft users at new and existing Park Board facilities and docks.
- **1.4** Consider opportunities to establish new and improved public facilities that support nonmotorized watercraft recreation including opportunities such as community amenity contributions and redevelopment projects.

- 1.5 Work with City departments and other organizations and jurisdictions to prepare a False Creek Plan that establishes an overall vision, strategies, area designations, and policies masterplan for motorized and non-motorized watercraft access and use throughout False Creek, considering future growth and development.
- 1.6 Support new and improved public nonmotorized watercraft recreation amenities (including showers, wash-stations and watercraft storage) in waterfront development projects and encourage opportunities for storing traditional Indigenous watercraft where appropriate.



What are best practices for universal accessibility in dock facilities?

In general, the requirement for developing more universal access is to provide a path of travel that is safe, continuous, and unobstructed to people with disabilities. Facilities that are designed and constructed in a manner that satisfies this objective need to consider various design measures such as ramp (gangway) slopes, appropriate path dimensions, path surfacing, railings, and signage. Dock facilities should have short and easy routes to follow with the fewest possible changes in level, adequate route width and surface, appropriate route and activity signage, smooth and stable surfaces at all transition points, and easy-to-use facilities and equipment.

CASE STUDY

The Floating Kayak Club

Velje fjord, Denmark

With built-in shared social spaces, this club was designed to create a sense of community among paddlers.

www.force4.dk







Direction 1 Expand opportunities and participation.

S

PARK BOARD LEAD

Actions developed and delivered by the Park Board.

PARK BOARD ENABLED

Actions co-developed and co-delivered by the Park Board.

PARK BOARD SUPPORTED

Actions supported and advocated for by the Park Board.

Provide and support programs and services for diverse activities and abilities.Also supports Direction 4.

- 2.1 Include programs and services for diverse non-motorized watercraft recreation activities and users at new Park Board facilities
- 2.2 Help reduce financial barriers to participation water-based recreation programs, potentially including non-motorized watercraft recreation programming in the Park Board's Leisure Access Program (reduced program costs based on means).
- 2.3 Support diverse recreation programs for all ages and abilities, and specifically consider expanding learn-to-paddle programs.

2.4 Encourage opportunities for food services at key launch sites.

2.5 Encourage equipment share programs for multiple non-motorized watercraft activities.



CASE STUDY

Mississippi Paddle Share

Mississippi, United States of America

A joint effort between private and public organizations, this kayak share program offers pick-up and drop-off locations along the Mississippi River, an urban recreation and transportation opportunity.

www.paddleshare.org

Vision

Directions

Strategies

Actions



Direction 1 Expand opportunities and participation.

Vision

Directions

Strategies

Actions

PARK BOARD LED

Actions developed and delivered by the Park Board.

PARK BOARD SUPPORTED

Actions supported and advocated for by the Park Board.

Strategy 3

Share information to enhance the quality and diversity of on-water experiences. Also supports Directions 2, 3 and 4.

3.1 Seek opportunities to partner with the Musqueam, Squamish and Tsleil-Waututh Nations to foster the public's understanding of current and historical use of local waterways, and marine ecology, including colonial impacts and legacies.



- 3.2 Provide attractive and informative user maps at water access points that clearly communicate the best areas for specific non-motorized watercraft activities, including on-water "trail maps" that illustrate potential sites and routes for different levels and abilities.
- **3.3** Support the development of an online interactive map and web-based resources for non-motorized watercraft users.



CASE STUDY

iCoast

Dorset, England

The Dorset County's interactive online map for multiple activities along England's South Coast. The interactive map contains information on 26 different watersport and coastal activities including tides, weather, webcams, wildlife, and transportation information.

www.icoast.co.uk





Direction 2 Increase physical access to the water.

PARK BOARD LED

Actions developed and delivered by the Park Board.

Strategy 4

Increase access points for non-motorized watercraft along Vancouver's water edge. Also supports Directions 1 and 2.

- 4.1 Prioritize strategic park land acquisition adjacent to Vancouver's waterfront to enhance access from land to water and, where possible, provide access points within existing waterfront park land.
- **S S S**
- 4.2 Consider providing designated launch areas at beaches and parks managed by the Park Board.
- **S**
- 4.3 Consider the need for temporary drop-off and storage areas for non-motorized watercraft at existing and new waterfront facilities and launch points.
- **S** \ **S** \ **S**
- 4.4 Consider expanding and regulating dedicated space for short-term moorage and storage of non-motorized watercraft at key destinations on the water.
- **9**



CASE STUDY

Anable Basin Rezoning Project

Long Island, New York

A large focus of this proposed rezoning project is to increase public space and water access along the East River.

www.anablebasinlic.com



Direction 3 Improve safety.

Vision

Directions

Strategies

Actions

PARK BOARD LED

Actions developed and delivered by the Park Board.

PARK BOARD ENABLED

Actions co-developed and co-delivered by the Park Board.

Communicate and share information necessary for safe non-motorized watercraft recreation. Also supports Directions 1, 2 and 3.

5.1 Provide permanent signage at Park Board facilities to identify safe launch points and nonmotorized watercraft recreation areas.




- 5.3 Encourage service providers under Park Board responsibility and water-based recreation businesses to provide on-water safety training and promote responsible behaviour to their users and link this requirement to business licenses where appropriate.
- **5.4** As advised by Vancouver Coastal Health, encourage hand washing after participating in water recreation activities in False Creek.

CASE STUDY

Minnesota Department of Natural Resources

The Minnesota Department of Natural Resources set out local surface use zoning to enhance recreational use, safety, and enjoyment of lakes and rivers, as well as to preserve them as natural resources of the state. Options they presented were time zoning, type of watercraft, speed limits, area zoning, and other uses affected, like swimming. The options were considered against factors such as the type of water body (size and depth) as well as its relationship to other water bodies, environmental factors, safety data and recreational use patterns.

www/dnr.state.mn.us/regulations/boatwater



CASE STUDY

Granville Island Public Market Marina

Vancouver, British Columbia

This marina serves both private vessels and the local passenger ferry system. The design features an accessible gangway to allow for universal access, including bicyclists who use the passenger ferry, in the wide range of Vancouver's tides.

www.granvilleisland.com/directory/public-market-dock





Direction 3 Improve safety.

PARK BOARD LED

Actions developed and delivered by the Park Board.

PARK BOARD SUPPORTED

Actions supported and advocated for by the Park Board.

Support more efficient management and greater enforcement of marine regulations. *Also supports Direction 1,3 and 4.*

6.1 Initiate more formal, ongoing coordination and collaboration with regulatory partners to better share information, communicate with the public, and streamline the management of motorized and nonmotorized water uses.



- **6.2** Consider designating specific non-motorized watercraft recreation areas to improve safety and minimize conflict among users, considering seasonal, short and long term uses and needs.
- 6.3 Consider implementing pilot projects to test potential management systems such as Harbour Authority or Head Lease.
- 6.4 Continue to collaborate with the Vancouver Police Department and the RCMP to improve the efficiency, transparency and consistency of bylaw enforcement.



Directions

Strategies

Actions

Cand Act Management Options

The following are some options for administration under the Land Act, which is administered by the Province of British Columbia. For more information on Land Act Management Options, see the *On Water Research + Analysis Report*.

Crown Land Lease and/or License

The City could apply for a lease / license for areas without previous lease, license, or ownership. Locations are site-specific and exclude existing

mooring buoy locations and the Safe Harbour area near Science World. Often feasibility studies or environmental assessments are requested to support the application and obtaining a lease / license takes multiple months or years.

Head Lease

The intent of a head lease is to shift control from the Province to the City; the City could then provide sub-leases to other users. Each agreement for a head lease is unique so there is no set application, but a collaborative process to define the specific head lease agreement. Head leases are infrequently granted and the process for obtaining a head lease takes multiple years.

Local example: The District of West Vancouver has a head lease over the foreshore area extending approximately 300m from the shoreline. This gives the District more control over bylaw enforcement and foreshore encroachments.



Direction 4 Protect and enhance the environment.

Vision

Directions

Strategies

Actions

PARK BOARD LED

Actions developed and delivered by the Park Board.

PARK BOARD ENABLED

Actions co-developed and co-delivered by the Park Board.

PARK BOARD SUPPORTED

Actions supported and advocated for by the Park Board.

Strategy 7

Support remediation, enhancement and protection of marine and shoreline habitat. Also supports Directions 1 and 5.

- 7.1 Create more naturalized shoreline areas and inter-tidal wetland habitat in Vancouver parks to enhance biodiversity and improve water quality.
- **7.2** Consider using the Green Shores certification program for shoreline enhancement projects.
- 7.3 Design waterfront Park Board facilities and docks using environmentally-sensitive design practices.

- s time
- **7.4** Promote shoreline enhancement and restoration projects.
- 7.5 Support and guide actions that will increase fish and wildlife protection, including consideration of migratory birds, along Vancouver's waterfront.
- 7.6 Support the development of a shoreline grading system based on the ecological sensitivity of Vancouver's riparian and nearshore habitat, which could inform the siting and management of new projects.
- 7.7 Support new policies that require environmental carrying capacity studies for proposals to expand existing or develop new marinas.



CASE STUDY

New Brighton Park Shoreline Habitat Restoration Project

Vancouver, British Columbia

A unique opportunity to restore coastal wetland habitat in Vancouver's Burrard Inlet. The salt water marsh will provide habitat for shorebirds, songbirds, waterfowl, and juvenile fish.

www.vancouver.ca/parks-recreation-culture/new-brighton-park-shoreline-habitat-restoration/aspx







Direction 4 Protect and enhance the environment.

PARK BOARD LED

Actions developed and delivered by the Park Board.

PARK BOARD ENABLED

public education initiatives.

Actions co-developed and co-delivered by the Park Board.

PARK BOARD SUPPORTED

Actions supported and advocated for by the Park Board.

Encourage and support environmental stewardship.Also supports Directions 1, 2 and 4.

9

- **8.1** Develop a beach stewardship program as part of the Park Board's park steward initiatives to enhance Vancouver's waterfront environment.
- **8.2** Consider installing markers or signage along the water to identify environmentally sensitive areas and encourage safe and respectful activity that does not disrupt or damage wildlife habitat.
- 8.3 Provide educational information (e.g. wash watercraft before launching in new waters) and on-site resources (e.g. convenient waste receptacles) for users to help protect the environment and reduce pollution at launch points and facilities.

8.4 Consider working with non-government partners to enhance broader water-based environmental

- **8.5** Establish responsibilities for removing litter from False Creek as it functions like public open space in the City.
- **8.6** Investigate developing habitat conservation and recreation zones.
- **8.7** Support the continued collaborative work to improve local water quality, including eliminating combined storm water and sanitary sewer overflows into False Creek.
- 8.7 Support the continuation of the mobile boat sewage pump out program for boats in False Creek, and encourage adding a new 'date decal' option so users can communicate their participation in the program.
- **8.9** Review sources of solid waste that may be entering False Creek through the stormwater system and take measures to address this.

CASE STUDY

Baltimore Harbour Wetlands

Baltimore, Maryland

Waterfront Partnerships Healthy Harbour initiative aims to restore the harbour to a swimmable and fishable through floating natural wetlands planted with native species which aid in naturally filtering and cleaning polluted water.

www.baltimorewaterfront.com/healthy-harbor



Vision

Directions

Strategies

Actions



Direction 5 Foster opportunities to socialize and build community.

Vision

Directions

Strategies

Actions

PARK BOARD LED

Actions developed and delivered by the Park Board.

PARK BOARD ENABLED

Actions co-developed and co-delivered by the Park Board.

Expand cooperation with and among stakeholders.

Also supports Directions 1 and 2.

9.1 Review and update agreements with stakeholder groups and regulatory partners as needed to clarify responsibilities, accountability, equity, and financial responsibilities.



9.2 Encourage and support an *On Water* User Group (e.g. similar to the Vancouver Field Sport Federation) to promote collaboration among the Park Board and partners.



CASE STUDY

Teaching and Touring

San Francisco, California

A teaching and touring company offers opportunities for beginners to experts to explore San Francisco from the water. Routes range from around the inner harbour, to Golden Gate Bridge, to Alcatraz. The program also provides monthly storage for equipment owners, and has a publicly accessible launch point available at no charge.

www.citykayak.com





Direction 5 Foster opportunities to socialize and build community.

PARK BOARD LED

Actions developed and delivered by the Park Board.

PARK BOARD ENABLED

Actions co-developed and co-delivered by the Park Board.

Support engagement and community building to promote non-motorized watercraft use. Also supports Directions 1 and 3.

- 10.1 Consider residents and tourists when developing new water-based recreation opportunities, recognizing the unique needs and limitations of non-residents and benefits of non-motorized watercraft tourism.
- 10.2 Explore opportunities for integrating social spaces for non-motorized watercraft users within new waterfront developments and facilities.



- **10.3** Support multiple, compatible non-motorized watercraft uses at shared facilities to encourage interaction among diverse users.
- 10.4 Consider opportunities for public/private partnerships that facilitate connection to the water, improved water access and infrastructure for non-motorized watercraft







CASE STUDY

Floating Pub

Nanaimo, British Columbia

The only registered floating pub in Canada makes this experience in Nanaimo a unique one. Moored off Protection Island, the pub and restaurant is a short paddle from the City and offers non-motorized and motorized watercraft parking.

www.dingydockpub.com



Implementation Plan

The 10-year implementation plan outlines the Actions recommended in the *On Water* Strategy and aligns them with specific projects and resources wherever possible over the next ten years. The matrix provided in the following pages identifies the level of responsibility of the Park Board to implement each Action, supporting policies and projects and the anticipated timing of implementation.

RESPONSIBILITY

Actions are classified into the following categories:

- Park Board Led
- Park Board Enabled
- Park Board Supported

These classifications take into consideration that the Park Board may not have the authority or jurisdiction to lead or direct an Action to implementation. In cases where the Park Board's responsibility is to 'support' or 'enable', this may mean the Action is better achieved through partnerships, funding or other mechanisms.

SUPPORTING POLICY OR PROJECT

The *On Water* Strategy is intended as a policy tool. There are other Park Board or City of Vancouver strategies and projects that either support or can help achieve *On Water* Actions, such as the North East False Creek (NEFC) Master Plan, Biodiversity Strategy and Rain City Strategy.

In some cases, the Actions proposed are new initiatives that will require new resources and partnerships to implement.

What are the next steps?

The implementation plan is intended to be updated regularly with inclusion of a 'status' column to evaluate progress overtime.

TIMING

Timing estimates are based on ability to implement. Timing takes into consideration alignment with existing projects, available funding and level of influence of the Park Board to implement.







Direc	tion, Strategy, and Action	Responsibility	Supporting Policy or Project	Timing			
DIRECTION 1: EXPAND OPPORTUNITIES AND PARTICIPATION.							
Strat	egy 1 Provide facilities that serve all users.						
1.1	Complete facility and accessibility assessments at Park Board launch points, (e.g. docks, ramps) to establish priorities for maintenance and improvements.	Park Board Led	Van Play: Goal 4, Focus on Core Responsibilities of the Park Board	1-5 years			
1.2	Integrate universal accessibility into design and maintenance activities in existing and new facilities.	Park Board Led	Alder Bay dock renewal project; Jericho Pier accessible floating dock	5-10 years			
1.3	Support equal access for all non-motorized watercraft users at new and existing Park Board facilities and docks.	Park Board Led	NEFC new non-motorized facility	10+ years			
1.4	Consider opportunities to establish new and improved public facilities that support non-motorized watercraft recreation including opportunities such as community amenity contributions and redevelopment projects.	Park Board Led	NEFC new non-motorized facility will be supported through a community amenity contribution	10+ years			
1.5	Work with City departments and other organizations and jurisdictions to prepare a False Creek Plan that establishes an overall vision, strategies, area designations, and policies masterplan for motorized and non-motorized watercraft access and use throughout False Creek, considering future growth and development.	Park Board Supported	Coordination with city-wide strategies including Blueways Program, Greenest City Action Plan and City Plan	5-10 years			
1.6	Support new and improved public non-motorized watercraft recreation amenities (including showers, wash-stations and watercraft storage) in waterfront development projects and encourage opportunities for storing traditional Indigenous watercraft where appropriate.	Part Board Supported	NEFC new non-motorized facility	10+ years			
Strat	egy 2 Provide and support programs and services for diverse activities and a	bilities.					
2.1	Include programs and services for diverse non-motorized watercraft recreation activities and users at new Park Board facilities.	Park Board Led	Outdoor recreation programmer (potential); Park Board Strategic Plan: Goal 1, Parks and Recreation for all; Van Play: Goal 4, Focus on Core Responsibilities of the Park Board	5-10 years			
2.2	Help reduce financial barriers to participation water-based recreation programs, potentially including non-motorized watercraft recreation programming in the Park Board's Leisure Access Program (reduced program costs based on means).	Park Board Led	Leisure Access Program	1-5 years			
2.3	Support diverse recreation programs for all ages and abilities, and specifically consider expanding learn-to-paddle programs.	Park Board Led	Outdoor recreation programmer (potential); Park Board Strategic Plan: Goal 1, Parks and Recreation for all; Van Play: Goal 4, Focus on Core Responsibilities of the Park Board	1-5 years			
2.4	Encourage opportunities for food services and equipment rental at key launch sites.	Park Board Enabled	Park Board Concession Strategy; Park Board Strategic Plan: Goal 3	1-5 years			
2.5	Encourage equipment share programs for multiple non-motorized watercraft activities.	Park Board Supported	Park board Strategic Plan: Goal 3	1-5 years			

APPENDIX A



Dire	ction, Strategy, and Action	Responsibility	Supporting Policy or Project	Timing
Stra	egy 3 Share information to enhance the quality and diversity of on-water exp	periences.		
3.1	Seek opportunities to partner with the Musqueam, Squamish and Tsleil-Waututh Nations to foster the public's understanding of current and historical use of local waterways, and marine ecology, including colonial impacts and legacies.	Park Board Led	Park Board Reconciliation Strategy's Mission, Vision and Values; upcoming waterfront park development projects including NEFC and SEFC	1-5 years
3.2	Provide attractive and informative user maps at water access points that clearly communicate the best areas for specific non-motorized watercraft activities, including on-water "trail maps" that illustrate potential sites and routes for different levels and abilities.	Park Board Supported	Alder Bay dock renewal; Jericho Pier	1-5 years
3.3	Support the development of an online interactive map and web-based resources for non-motorized watercraft users.	Park Board Supported	New initiative	1-5 years
DIRE	CTION 2: INCREASE PHYSICAL ACCESS TO THE WATER.			
Stra	egy 4 Increase access points for non-motorized watercraft along Vancouver's	s water edge.		
4.1	Prioritize strategic park land acquisition adjacent to Vancouver's waterfront to enhance access from land to water and, where possible, provide access points within existing waterfront park land.	Park Board Led	New park at NEFC; new park in South East False Creek; Greenest City Action Plan: Goal 5, Access to Nature	10+ years
4.2	Consider providing designated launch areas at beaches and parks managed by the Park Board.	Park Board Led	New park at NEFC; new initiative	1-5 years
4.3	Consider the need for temporary drop-off and storage areas for non-motorized watercraft at existing and new waterfront facilities and launch points.	Park Board Led	New NEFC non-motorized facility; new initiative	5-10 years
4.4	Consider expanding and regulating dedicated space for short-term moorage and storage of non-motorized watercraft at key destinations on the water.	Park Board Led	New initiative	5-10 years
DIRE	CTION 3: IMPROVE SAFETY.			
Stra	egy 5 Communicate and share information necessary for safe non-motorized	d water recreation a	reas.	
5.1	Provide permanent signage at Park Board facilities to identify safe launch points and non-motorized watercraft recreation areas.	Park Board Led	New initiative	1-5 years
5.2	Encourage service providers under Park Board responsibility and water-based recreation businesses to provide on-water safety training and promote responsible behaviour to their users and link this requirement to business licenses where appropriate.	Park Board Enabled	New initiative	1-5 years
5.3	As advised by Vancouver Coastal Health, encourage hand washing after participating in water recreation activities in False Creek.	Park Board Enabled	Vancouver Coastal Health and Metro Vancouver water quality monitoring	1-5 years

APPENDIX A

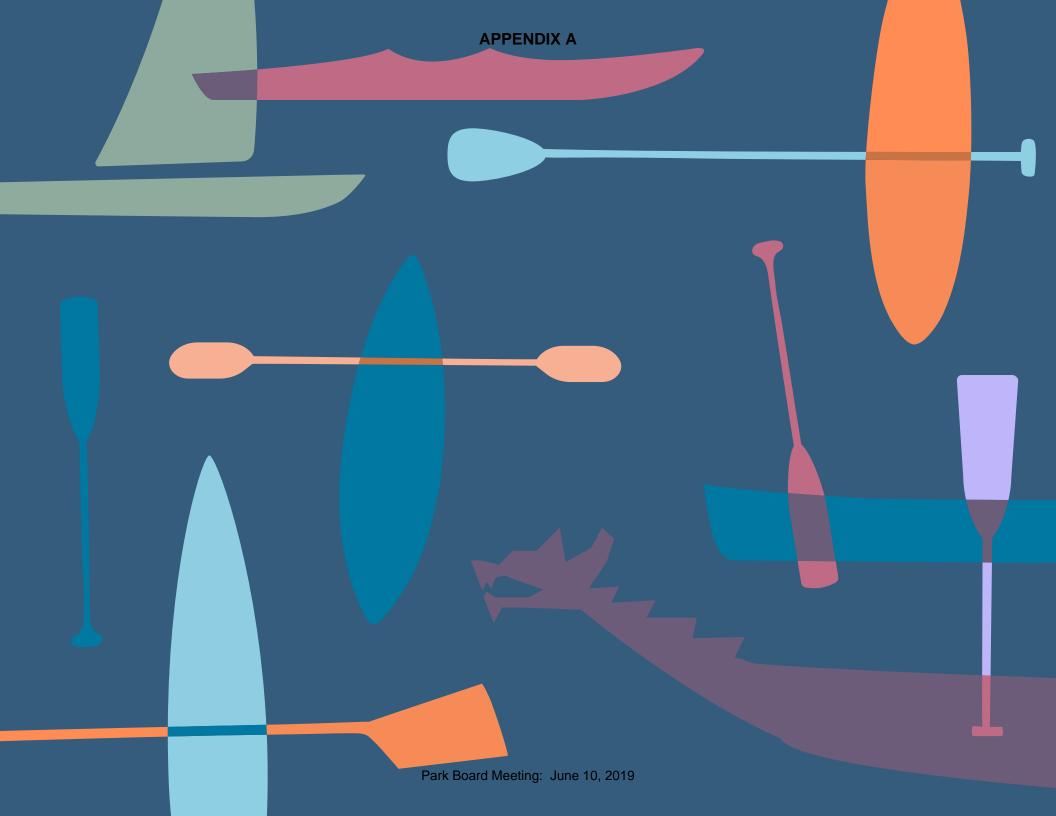


Direc	tion, St	rategy, and Action	Responsibility	Supporting Policy or Project	Timing
Strate	egy 6	Support more efficient management and greater enforcement of marin	ne regulations.		
6.1	better	more formal, ongoing coordination and collaboration with regulatory partners to share information, communicate with the public, and streamline the management orized and non-motorized water uses.	Park Board Led	Established by Regulatory Working Group through On Water process	5 -10 years
6.2	safety	er designating specific non-motorized watercraft recreation areas to improve and minimize conflict among users, considering seasonal, short and long term nd needs.	Park Board Supported	Established by Regulatory Working Group through On Water process	10+ years
6.3		er implementing pilot projects to test potential management systems such as ur Authority or Head Lease.	Park Board Supported	Established by Regulatory Working Group through On Water process	10+ years
6.4		ue to collaborate with the Vancouver Police Department and the RCMP to e the efficiency, transparency and consistency of bylaw enforcement.	Park Board Supported	Established by Regulatory Working Group through On Water process	1-5 years
DIREC	CTION	4: PROTECT AND ENHANCE THE ENVIRONMENT.			
Strate	egy 7	Support remediation, enhancement and protection of marine and shor	eline habitat.		
7.1		more naturalized shoreline areas and inter-tidal wetland habitat in Vancouver o enhance biodiversity and improve water quality.	Park Board Led	Biodiversity Strategy; Rain City Strategy (One Water); new NEFC park; South East False Creek; False Creek South	1-5 years
7.2	Consid project	er using the Green Shores certification program for shoreline enhancement s.	Park Board Led	Biodiversity Strategy	1-5 years
7.3	U	waterfront Park Board facilities and docks using environmentally-sensitive practices.	Park Board Led	Alder Bay dock renewal project; Jericho Pier; Rain City Strategy (One Water)	5-10 years
7.4	Promo	te shoreline enhancement and restoration projects.	Park Board Enabled	Jericho Beach eelgrass restoration project	1 -5 years
7.5		t and guide actions that will increase fish and wildlife protection, including eration of migratory birds, along Vancouver's waterfront.	Park Board Enabled	Biodiversity Strategy	1-5 years
7.6	sensitiv	t the development of a shoreline grading system based on the ecological vity of Vancouver's riparian and nearshore habitat, which could inform the siting anagement of new projects.	Park Board Supported	Biodiversity Strategy	5-10 years
7.7		t new policies that require environmental carrying capacity studies for proposals and existing or develop new marinas.	Park Board Supported	New initiative	5-10 years
Strate	egy 8	Encourage and support environmental stewardship.			
8.1		p a beach stewardship program as part of the Park Board's park steward es to enhance Vancouver's waterfront environment.	Park Board Led	Park Board Stewardship; framework; new initiative	1-5 years
8.2	sensitiv	er installing markers or signage along the water to identify environmentally ve areas and encourage safe and respectful activity that does not disrupt or e wildlife habitat.	Park Board Led	Park Board Stewardship; framework	1-5 years

APPENDIX A



Dire	ction, Strategy, and Action	Responsibility	Supporting Policy or Project	Timing
8.3	Provide educational information (e.g., wash watercraft before launching in new waters) and on-site resources (e.g., convenient waste receptacles) for users to help protect the environment and reduce pollution at launch points and facilities.	Park Board Led	New initiative	1-5 years
8.4	Consider working with non-government partners to enhance broader water-based environmental public education initiatives.	Park Board Enabled	Park Board Stewardship; framework	1-5 years
3.5	Establish responsibilities for removing litter from False Creek as it functions like public open space in the City.	Park Board Enabled	Greenest City Action Plan: Goal 4, Zero Waste; Rain Water Strategy	1-5 years
8.6	Investigate developing habitat conservation and recreation zones.	Park Board Enabled	Biodiversity Strategy	10+ years
3.7	Support the continued collaborative work to improve local water quality, including eliminating combined storm water and sanitary sewer overflows into False Creek.	Park Board Supported	Greenest City Action Plan: Goal 6, Clean Water; Rain City Strategy	5-10 years
3.8	Support the continuation of the mobile boat sewage pump out program for boats in False Creek, and encourage adding a new 'date decal' option so users can communicate their participation in the program.	Park Board Supported	Greenest City Action Plan: Goal 6, Clean Water	1-5 years
3.9	Review sources of solid waste that may be entering False Creek through the stormwater	David David	Delia Cita Charles and (One Meters)	F 40
0.0	system and take measures to address this.	Park Board Supported	Rain City Strategy (One Water)	5-10 years
		Supported	Rain City Strategy (One Water)	5-10 years
IRE	system and take measures to address this.	Supported	Rain City Strategy (One water)	5-10 years
IRE	system and take measures to address this. CTION 5: FOSTER OPPORTUNITIES TO SOCIALIZE AND BUILD COMMU	Supported	Park Board Strategic Plan: Goal 3, Engaging People	5-10 years
IRE Strat 9.1	system and take measures to address this. CTION 5: FOSTER OPPORTUNITIES TO SOCIALIZE AND BUILD COMMU egy 9 Expand cooperation with and among stakeholders. Review and update agreements with stakeholder groups and regulatory partners as	Supported NITY. Park Board Led		,
Strat 9.1 9.2	ction 5: Foster opportunities to socialize and build commu egy 9 Expand cooperation with and among stakeholders. Review and update agreements with stakeholder groups and regulatory partners as needed to clarify responsibilities, accountability, equity, and financial responsibilities. Encourage and support an On Water User Group (e.g. similar to the Vancouver Field	Supported NITY. Park Board Led Park Board Enabled	Park Board Strategic Plan: Goal 3, Engaging People	5-10 year:
Strat 9.1 9.2	ction 5: Foster opportunities to socialize and build communegy 9 Expand cooperation with and among stakeholders. Review and update agreements with stakeholder groups and regulatory partners as needed to clarify responsibilities, accountability, equity, and financial responsibilities. Encourage and support an On Water User Group (e.g. similar to the Vancouver Field Sport Federation) to promote collaboration among the Park Board and partners.	Supported NITY. Park Board Led Park Board Enabled	Park Board Strategic Plan: Goal 3, Engaging People	5-10 year:
Strat 3.1 3.2 Strat	ction 5: Foster opportunities to socialize and build community building to promote non-motor opportunities, recognizing the unique needs and limitations of non-residents and	Supported NITY. Park Board Led Park Board Enabled ized watercraft use.	Park Board Strategic Plan: Goal 3, Engaging People Park Board Strategic Plan: Goal 3, Engaging People Van Play: Goal 4, Focus on Core Responsibilities of the	5-10 years 1-5 years 1-5 years
Strat 9.1 9.2 Strat	ction 5: Foster opportunities to socialize and build community building to promote non-motor consider residents and tourists when developing new water-based recreation opportunities, recognizing the unique needs and limitations of non-residents and benefits of non-motorized watercraft users	Supported NITY. Park Board Led Park Board Enabled ized watercraft use. Park Board Led Park Board Led	Park Board Strategic Plan: Goal 3, Engaging People Park Board Strategic Plan: Goal 3, Engaging People Van Play: Goal 4, Focus on Core Responsibilities of the Park Board	5-10 year 1-5 years





OMNATER

Vancouver's Non-motorized Watercraft Recreation Strategy

Research + Analysis Report

June 2019



ACKNOWLEDGMENTS

This strategy is intended to address recreational uses of the waterways in and around the city of Vancouver. Vancouver is a large and growing city that lies within the traditional and ancestral territory of the Musqueam, Squamish, and Tsleil-Waututh Nations. The Park Board recognizes that Musqueam, Squamish, and Tsleil-Waututh people are intrinsically connected to local waters and they maintain Rights and Title over these waterways, as described the United Nations Declaration on the Rights of Indigenous Peoples.

This strategy was developed after an analysis of non-Indigenous use of the water and is based on a non-Indigenous understanding of these waters. The strategy is intended to guide that use. The Park Board aims to provide, preserve and advocate for parks and recreation to benefit all people, communities and the environment, and this strategy focuses on improving how water-based recreation supports this mission. Recreational use has an impact on Indigenous peoples' use of the water and the ecosystems within it, and as such, further work with Musqueam, Squamish, and Tsleil-Waututh governments is needed to consider recreational use in their traditional territory.

VANCOUVER BOARD OF PARKS AND RECREATION

Commissioners

Stuart Mackinnon, Chair

Tricia Barker

John Coupar

Dave Demers

Camil Dumont

Gwen Giesbrecht

John Irwin

Senior Management Team

Malcolm Bromley, General Manager Shauna Wilton, Deputy General Manager Dave Hutch, Director Planning and Development

Donnie Rosa, Director Recreation

Staff Project Team

Erin Embley, Project Manager

Megan Herod, Planner

Doug Shearer, Manager Planning, Policy and Environment

Tate White, Planner

STAFF WORKING GROUP

Vancouver Board of Parks and Recreation

Tiina Mack, Manager of Park Development Debra Barnes, Landscape Architect Erica MacDonald, Manager of Recreation

Tim Collins, Supervisor, Commercial Operations

Octavio Silva, Manager of Business Development

Catarina Gomes, Senior Planner

Nick Page, Biologist

Jeff Whitehead, Manager, Park Operations

Amanda Mitchell, Public Engagement Specialist

STAFF WORKING GROUP, CONT'D

City of Vancouver

Matthew Halverson, Real Estate and Facilities Management Michael Leong, Transit Design Engineer

Margot Davis, Manager of Environmental Services

CONSULTANTS

HCMA Architecture + Design

Melissa Higgs, Principal, Architect AIBC

Vanessa Konn, Architect AIBC

Marni Robinson, Director of Community + Stakeholder Engagement

Femi Coppi, Communication + Experiential Designer Byron Theriault, Communication + Experiential Designer

MODUS Planning, Design + Engagement

Daniella Fergusson, Principal

Krystie Babalos, Planning + Engagement Specialist

Elsie Achugbue, Planning + Engagement Specialist Stacey Forrester, Engagement Coordinator

Urban Systems

Catherine Berris, Community Planner + Landscape Architect Bill Gushue, Senior GIS Analyst

Moffatt & Nichol

Michelle Ng, Project Engineer

Hemmera

Scott Northrup, Project Director

REGULATORY WORKING GROUP

Ada Tam, Manager, Office of Boating Safety, Transport Canada Jamie Gibson and Janet Stringer, Police Constable,

Vancouver Police Department

Michele Fung, Boating Safety Officer, Transport Canada

Sean Baxter, Manager, Marine Operations and Assistant

Harbour Master at Vancouver Fraser Port Authority

Thayer Nugent, Senior Licensed Authorizations Officer, Ministry of Forests, Lands and Natural Resource Operations

STAKEHOLDER ADVISORY GROUP

Ann Phelps, Dragon Boat BC

Chris Ladner, Alpaca Enterprises, LTD.

Diane Tam, False Creek Racing Canoe Club

Eva Lange and Rose Gardner, Ecomarine Paddlesport Centres

Gwendal Castellan, Tourism Vancouver

Julia Hayos, False Creek Community Association

Karen Devitt, Bird Studies Canada,

Karin Hartner and Lorraine Sharpsteen, Sea Kayak

Association of BC

Mike Billy and Denise Billy, Squamish Nations

Mike Cotter, Jericho Sailing Centre

Robert Holley, BC Marine Trails Network Association

Rob Varnel, Pacific Reach Paddling Club, Dragon Boat

Canada, Canadian Outrigger Racing Association

Shawn Wilson and Rob Viereck, False Creek Nautical Residents

Sheridan MacRae, Kitsilano Yacht Club

Simon Litherland, False Creek Rowing Club

Stephen Hunter, Sam Sullivan Disability Foundation / BCMOS



Table of Contents

On Water Project Summary	05	Jurisdiction	71	
		Overview	72	
Current vs. Future Demographics	06	Federal	74	
		Provincial	78	
Trends Forecast	08	Municipal	80	
International Macro Trends Forecast	09	Other Jurisdictions	82	
		Jurisdiction Analysis	83	
Precedents + Best Practices	14			
Global Precedents	15	Literature Review	84	
Eco-Tourism Best Practices	42			
Universal Accessibility Best Practices	43	Appendix	86	
		A Public Engagement Report - Phase 1	87	
Ecological Review	48	B Public Engagement Report - Phase 2	145	
Biophysical Information	49	C Public Engagement Report - Phase 3	181	
Shoreline Units	51	D Services Inventory and Jurisdiction Mapping	257	
Potential Impacts	55			
Services Inventory	56			
Services Inventory	57			





On Water Project Summary

Vancouver is a city surrounded by water – this relationship shapes us, inspires us and defines us. Our relationship to the waterfront is what sets us apart on the global stage of world-class cities and is a key part of our identity – from our iconic seawall to our sensational beaches, both in the heart of the urban core and at the city's more naturalized edges. Stanley Park, the North Shore mountains, and the city itself provide dramatic backdrops; views from English Bay, False Creek and Coal Harbour are unparalleled. Vancouver's geography provides unique opportunities for recreation on – and connection to – our surrounding waters.

In 2012, the Vancouver Board of Parks and Recreation (Park Board) developed a Strategic Plan with the mission to "provide, preserve and advocate for parks and recreation to benefit all people, communities and the environment." Given Vancouver's coastal geography, there is a unique opportunity for waterbased recreation to support this mission. Although the Park Board and City of Vancouver have provided facilities for decades, over time, facility investment, maintenance and service provider partnerships have evolved without a larger strategic vision. This has resulted in uneven levels of facility quality, public access, and stakeholder engagement. In 2017, the Park Board began work on a comprehensive and interdisciplinary 10-year strategic plan for non-motorized watercraft activity in Vancouver's public waterways.

The vision for the future of non-motorized watercraft in Vancouver is titled On Water. On Water is based on the following principles: a thorough understanding of the current condition of existing public waterway infrastructure (including current usage patterns, physical access points, geographic, environmental, regulatory and jurisdictional opportunities and constraints, as well as an understanding of current non-motorized watercraft program offerings); a comprehensive engagement strategy; collaboration with an Advisory Committee comprised of members representing stakeholder groups; recognition of current city-wide projects and aspirations; and a global outlook to find insight and inspiration based on current and future trends, best practices, and innovative on-water experiences.

On Water was developed through three phases:

Phase 1: Current State Analysis, Forecast, Vision

Phase 2: Testing the Water

Phase 3: Test and Finalize Strategy

This report includes the *On Water* planning team's research and analysis from Phase 1 and 2, as well as a *Public Engagement Report* from each of the three phases in appendices A, B, and C.

See On Water, Vancouver's Non-Motorized Watercraft Recreation Strategy for detailed information on recommended Directions, Strategies and Actions to implement the On Water strategy.





The population of the census metropolitan area of Vancouver is the third largest in Canada according to Statistics Canada, and it continues to grow faster than other parts of the country. From 2011 to 2016, the area population increased by 6.5 percent, outpacing the national growth rate of 5.0 percent.

The City of Vancouver, while not the fastest growing municipality in the region, continues to expand rapidly with the City's population projections reaching 685,000 by 2021, increasing to 765,000 by 2041. In the Metro Vancouver region, the population is expected to increase to 3.4million by 2041, an increase of approximately 1 million people from 2011 figures according to Metro Vancouver's Growth Strategy projections.

According to the State of the Waterfront report published in 2018 by the Georgia Straight Alliance, of the approximately 631,500 people living in the City of Vancouver, nearly half can walk to the public water front in 20 minutes or less. About 10 per cent live within a 5-minute walk, growing to 25 per cent when the distance is widened to a 10-minute walk.

POPULATION SHIFTS: MORE SENIORS AND LESS WORKING-AGE ADULTS

BC Stats tells us we can also expect the demographics in the Vancouver area to shift over the next two decades. The number of seniors is projected to increase from nearly 99,000 in 2015, or 15 percent of the area population, to more than 198,000 (24 percent) by 2041. At the same time, projections for working-age adults in the 20-34 age group are expected to decline from 184,000 (28 percent) to 154,000 (18 percent). Other age groups are predicted

to remain fairly stable during this time with under-19s at about 16 percent, 35-49 year-olds at 22 percent and 50-64 year-olds at 20 percent.

LEVELS OF LEISURE ACTIVITY: VANCOUVER IS ACTIVE

Analysis by Statistics Canada as well as other academic research has shown that university-educated people, people living with partners, and those with incomes of \$60,000 and over have higher levels of participation in leisure activities. British Columbians also tend to be more active than their counterparts in other provinces, and Vancouver, in particular, is more active than the rest of Canadians. Unsurprisingly, people with children tend to have less leisure time than people without children.

FIGURE 1: SELF-REPORTED PHYSICAL ACTIVITY (150 mins/week)

Age	Canada	Vancouver
<17	59.8%	61.6%
18-34	67.6%	75.2%
35-49	60.1%	64.3%
50-64	57.2%	62.3%
65+	40.5%	51.8%

Source: Canadian Social Trends: Who Participates in active leisure. 11-008-X No. 87 2009001 (Statistics Canada).

For those in full-time employment, active leisure activities tend to be concentrated on weekday evenings and weekend afternoons. Those who don't work Monday to Friday are more likely to spread their leisure activities throughout the day, and less so during the evenings.

PARTICIPATION RATES IN SELECT NON-MOTORIZED WATERCRAFT ACTIVITIES BY AGE

In North America, participation rates in paddle sports are on the rise. In 2014, 21.7 million Americans — 7.4 percent of the population — participated in paddling sports, an increase of 3 million people from 2010 according to a special report on Paddlesports published annually by The Outdoor Foundation since 2010. Data is available for select non-motorized watercraft activities, shown below by age.

FIGURE 2: AGE BREAKDOWN BY ACTIVITY (NORTH AMERICA)					
Age	Kayak	Canoe	Paddle board		
<17	19%	24%	23%		
18-24	16%	15%	12%		
25-44	37%	34%	34%		
45+	28%	26%	31%		

Source: Special Report on Paddlesports (The Outdoor Foundation, 2015).

The age breakdown by activity based on the phase 3 survey of the *On Water* public engagement yielded a pattern skewed more heavily toward an older demographic. For example, people aged 40+constituted over 70% of those who indicated they kayak, canoe and paddle board. As the sample for the *On Water* survey was not random, the results are not likely to be statistically representative. Using the research from the Outdoor Foundation and the survey results from *On Water* suggests that participants aged 25+ are the most likely to participate in kayaking, canoeing and paddle boarding, making up nearly 60 per cent of those who participate in these activities.





International Macro Trends Forecast

Through trends research and forecasting, we are better able to detect changes in society's needs or values – particularly within diverse social groups. Identifying trends an tell a story about the underlying reasons for change – and help develop a plan of action. This does not predict the future; it detects current signs of change. Macro trends are significant, wide-reaching trends that are apparent across multiple countries, demographic groups and sectors, while sector-specific trends are highly focused on a given area or issue.



For *On Water*, we delve into a few key trends Experientialism, an emerging wellness culture, the growing sharing economy, the rising digital connectivity, emerging civic-minded brands, and the popularity of the great outdoors could all impact the future of waterfront activity in Vancouver.

EXPERIENTIALISM

Today, people are spending more on experiences and less on purchasing *material goods*.¹ With populations increasing, the spaces we're living in are becoming smaller; people are finding excess 'stuff' a psychological stress. This 'stuff' needs managing, organizing, maintaining and storing – which inevitably means more hassle in our already busy lives.



Experiences, on the other hand, can be meaningful personal events or experiences that leave a lasting impression. Activity, adventure, travel, sensory experiences, social gatherings and even eating together, are just some of the experiences that are filling the gap left by the 'stuff' we are shedding. As an example, the Guardian presented a summary exploring the change in spending habits in the United Kingdom. The latest statistics come from Barclaycard (which processes about half of Britain's credit and debit card transactions). Figures for April 2017 show a 20% increase in spending in pubs compared with the same month last year; spending in restaurants went up 16%, while theatres and cinemas enjoyed a 13% rise. Meanwhile, department stores suffered a 1% drop, vehicle sales were down 11% and spending on household appliances fell by 2.5%.

¹ https://www.pwc.com/us/en/technology/publications/assets/pwc-consumer-intelligence-series-the-sharing-economy.pdf or https://www.business.com/articles/experience-over-goods-the-millennial-shift-in-spending/)



Creating unique, personal and impressive experiences can increase one's feeling of worth – they'll consider it a "priceless" memory. The increasingly-connected nature of our digital world means the shareability factor of an experience is crucial – users must be able to post experiences on social networks such as Facebook, Youtube, Instagram and others. Not only do people want to 'save' their experiences to a personal memory bank, they want to preserve them on a digital storage system as well.

How could this apply to On Water?

The role of activity, journey, destination and discovery applies to On Water. Vancouver is perfectly poised to continue attracting people to the waterfront and the city, as a destination for watercraft activity. Creating memorable experiences on the water should be a key consideration in implementing On Water. If people are looking for experiences over owning 'stuff', many may be moving away from the idea of owning watercraft. This suggests a greater need for focus on providing access and infrastructure to enhance the on-water experience. This trend also suggests that interest and participation in physical experiences on the water could increase as people's desire for memorable physical, social and sensory experiences continues to increase. Supporting access to this, through readilyavailable equipment, or guides and trails for beginners, could be vital in support.



WELLNESS

Across all age brackets, members of society are starting to pay more attention to their own overall wellness. Wellness refers to the idea of physical, mental and social wellbeing being interconnected – rather than considering fitness, health or diet separately. Fitness and diet fads are constantly changing but the staying power the wellness movement stems from a few key societal changes. Ever-increasing digital media channels have led to an information overload – often from sources that

contradict each other. Generally, this phenomenon has caused individuals to pay more attention to the information they are given and seek additional resources to make informed decisions when it comes to maintaining or improving their own personal wellness. In addition, there has been a change in motivation; wellness is now seen as a preventative measure for illness later in life, rather than to achieve a particular weight, body image or performance goal.

The Global Wellness Summit recently produced its top eight trends for 2017 and beyond, which included

the notions of Silence, The Future is Mental Wellness, and Beyond the Elite 'Ghettos' of Wellness. These trends highlight the shift in focus towards mental wellbeing, and spending time away from the alwayson digitally connected world, as well as a movement towards wellness for the mass market rather than just the wealthy. All three trends are important when considering the future of activity in a city, as they encourage a level of escapism and relaxation for society that does not come naturally to dense living areas but are important for overall health and happiness.

How could this apply to On Water?

The rise of the wellness economy lays the perfect foundation for the exploration of, and focus on, watercraft activities. People are looking for new and fun ways to move more, socialize more and spent time in natural, beautiful spaces. Regular contact with nature is required for good mental health and, in a coastal city, we have the ocean on our doorstep.

The focus on wellness also indicates the sort of holistic and support services that should surround water-based activity. Healthy eating venues/kitchens, relaxation spaces, stretch spaces, social spaces and long tables can all provide people with the choices to supplement and support their overall wellness. Promote water-based activities as beneficial for physical and mental health. Individual watercraft pursuits can allow for an escape from the busy and bustling city; ideally the systems and services that bookend the activities themselves would be similarly stress-free.



SHARING ECONOMY

The Canada 2030: Scan of Emerging Issues report, issued by Policy Horizon Canada, states 'access' is the new 'ownership.' With consumers re-thinking the value of ownership, models of borrowing, renting, lending, and sharing on a peer-to-peer basis are increasing in number and popularity. PwC's report called The Sharing Economy¹ focuses on the United States and explains that "trust, convenience and a sense of community are all factors in pushing adoption of the sharing economy forward. Thanks to consumer willingness to try mobile apps, there are lower barriers to entry when it comes to building brands and scaling up quickly – the innovation clock is now set to fastpace, and will get even faster as consumers become more trusting of relationships tied to social sentiment

1 https://www.pwc.com/us/en/technology/publications/assets/pwc-consumer-intelligence-series-the-sharing-economy.pdf

and communities of users."

With rising populations and people living in smaller spaces, there is less space to store and work to maintain large equipment – including watercraft. The general trend towards owning less 'stuff' and an increased interest in physical activity also points towards the potential for the sharing economy to boom in these areas.

The growth so far has been deeply supported by advancements in technology, which look set to continue playing a crucial role in sharing opportunities going forward.

How could this apply to On Water?

▼ Mississippi kayak-share program. kayakshare.org





The sharing economy models have often worked well where the item being shared is expensive and/ or specialized. Watercraft are a perfect example of this, with relatively high purchasing prices, as well as maintenance and storage needs. Rental schemes exist for watercraft but owned craft inevitably lie dormant in many homes – the potential for peer-to-peer, or other sharing schemes could lower the cost of rental, create easier access or positioning, and encourage greater participation in water-based activities. With widespread programs such as the Mobi ShawGo bike-share or CAR2GO, there is a good level of familiarity of sharing methods in Vancouver and it is relatively likely a similar system for non-motorized watercraft would be understood and welcomed by potential users.



DIGITAL CONNECTIVITY

There is no denying that digital platforms are, and will continue to be, an important way to connect. Our digitally-literate younger generations have come to expect on-demand services - particularly when it comes to information – and in turn, businesses can gather more data about their users than ever before. A focus to design technology for better human interaction not only enhances the relationship between people and platforms, but allows for data gathered to be used to streamline services and adapt to differing human needs. The potential to use big data to monitor pollution, congestion, weather, light and air quality, and even human enjoyment (by reading facial expressions), has potentially huge implications for experiential design. This data can be used in the traditional sense for future planning but perhaps even

more interestingly, could be feedback live to the users themselves, allowing them to make real-time decisions about their own actions.

This 'always-on' nature has also created a strong foundation for personal health tracking. Consumers are increasingly recording progress, competing against friends, turning physical activity into interactive games, or sending health stats to their doctors. They are predicted to spend an estimated \$161m globally on this type of equipment by 2020, up from \$46m in 2015.

How could this apply to On Water?

Communicating services, resources and their locations in digitally up-to-date ways is vital to reach current day audiences. Interactive maps and live information about the conditions could improve the relationship between users and the water. Having WiFi stretch across appropriate areas of the water could allow for safer navigation or trail following, data collection, increased social media marketing, or even games/educational activities to be played through augmented reality whilst on the water.

THE POPULARIZATION OF THE GREAT OUTDOORS

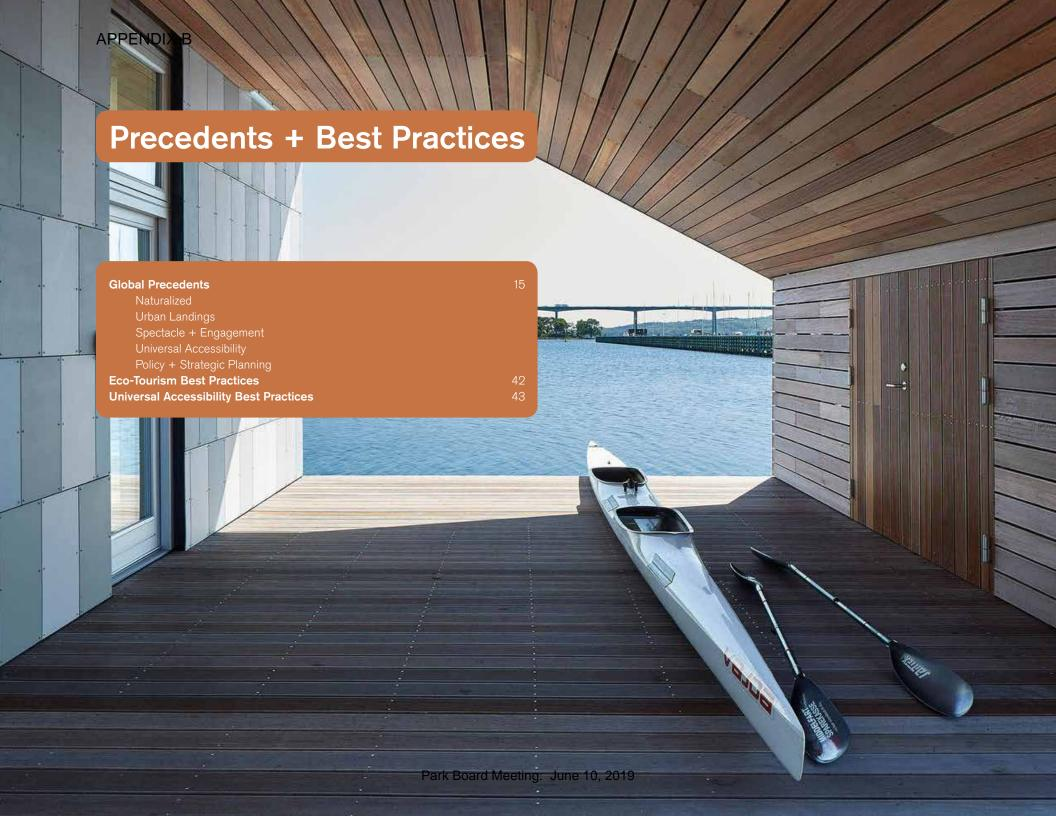
This trend goes hand in hand with the rise in experientialism. It may seem obvious to Vancouverites - living with wilderness and ocean so close by - but many people around the world are only recently catching on to the memorable and meaningful experiences provided when one connects with nature. Away from the back country itself, this movement manifests itself through the growth in outdoor brands, urban gardens, eco-tourism and even living walls. Instagram's glamorization of outdoor adventure seems to have played a part in this resurgence, as have aging baby-boomers who once championed the popularity of backpacking in their youth and raised their children with similar exploration-based travel mindsets. Smaller and perhaps more urban dweller-friendly pastimes have appeared in recent years too, including glamping (glamourous camping), which allows people to experience the feelings of outdoor living in relative comfort, as well as microadventures – the idea of short but delightful adventures you can undertake from your own front door.

How could this apply to On Water?

This trend confirms the relevance of and interest in nature, including the water. This underlying popularity is a great foundation to further invest in opportunities to access the water and suggests that outdoor activities that have popped up on land could be a logical place to start when investing in the potential

for opportunities on the water. Consider reimagining obstacle and assault courses like Tough Mudder in a water-based format; apply glamping to suggest the appeal of comfortable or more luxurious water activity options; attract adventurers to begin their explorations on water.







Global Precedents

Naturalized

- Floating Wetland, Maryland, USA
- New Brighton Shoreline Restoration, British Columbia, Canada

CHESAFEAKE

Global Precedents



Floating Wetland Baltimore, Maryland, USA

Completed

2012

Designer

Biohabitats

Description

Waterfront Partnerships Healthy
Harbour initiative aims to restore the
harbour to a swimmable and fishable
state by 2020. Sewage, garbage, and
storm water run off pollute the harbour,
making it dangerous for humans and
wildlife alike. Project recommendations
include aspects of public education
because the emotional connection
between humanity and nature is the
best way to ensure change is sustained.



▼ Don Woods (left), Waterfront Partnership of Baltimore (right, bottom).









New Brighton Shoreline Restoration

Vancouver, British Columbia, Canada

portvancouver.com

Completed

2017

Description

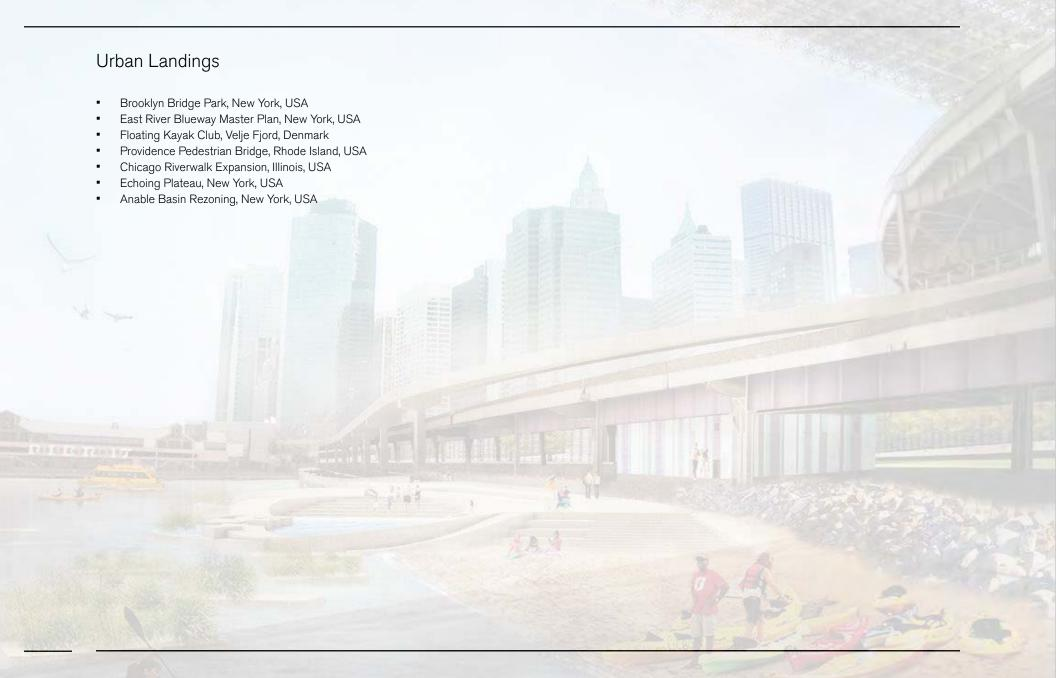
Ah habitat restoration project designed to provide productive habitat for wildlife including juvenile fish, shorebirds, and waterfowl. Situated next to a public park, it creates new opportunities for the park-goers to experience nature and view wildlife. The before and after images show the transformation of the shoreline restoring the salt water marsh.













Brooklyn Bridge Park Brooklyn, New York, USA

Completed 2016

Size 34.4 ha

Designer Michael Van Valkenburgh Associates

Description

In 2005, an ambitious project was launched to bring nature and public access to the East River waterfront through the design of this mile-long park (on a piece of land that sat inhospitable as a disused cargo and storage complex). The resulting park has diverse edge types, including salt marshes, boat ramps, beaches and waterfront promenades that provide a variety of experiences, access points and preservation on the banks of the river. This is also an offshore island created to encourage ecological growth and act as a sanctuary for various bird species.





Raphael Isla (left), Rudy Norff (right), Etienne Frossard (bottom).







East River Blueway Master Plan

New York City, New York, USA

Size 11,000 square feet

Designer WXY

Description The plan focuses on Manhattan's

east-side waterfront alongside the East River. Among other things, a naturally-occurring sandy beach would be revamped into a destination and freshwater wetlands would be introduced to catch and clean stormwater, providing storm serge protection, as well as adding some well needed greenery to the area. The area will feature sand, terraced seating, a kayak launch, a spot for fishing, tree-lined walkways, and concession stands – all just minutes from Wall Street, in the shadow of the Brooklyn Bridge.



▼ wxystudio.com









Floating Kayak Club

Velje Fjord, Denmark

Completed 2015 Size 500m2

Designer FORCE4 Architects

Description Separated from the shore, the structure

floats on the water and allows kayaking enthusiasts an environment of their own. Out in the water, the familiar setting complements the nature of the watersport more than a base on land at the waterfront would. With built-in shared social spaces, this club was designed to create a sense of community among paddlers. It is hoped that this development will become a hub for residents and visitors alike to come together and kayak, as the local industrial port areas are revitalized.





▼ Søren Aagaard.







Providence Pedestrian Bridge

Providence, Rhode Island, USA

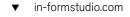
Designer

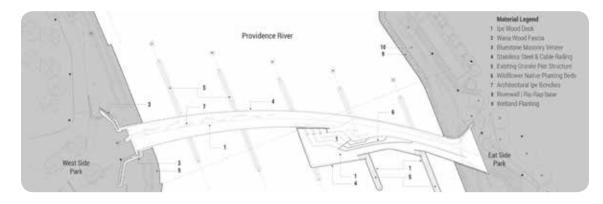
inFORM Studio

Description

The proposed Providence River Pedestrian Bridge will transform a vehicle-only conduit into a pedestrianoriented connection. It will become a spatial mediator between urban and ecological spaces and function as an integrated series of programs into the waterfront public spaces. Future programmatic considerations, such as a children's water park, food vendors, sculpture and wildflower gardens, on-shore fishing and a sun deck are incorporated. The pedestrian bridge also has potential to educate its visitors about the history and ecology of its river and the surrounding water bodies.











Chicago Riverwalk Expansion

Chicago, Illinois, USA

Completed 2

2016

Designer SASAKI

Description

This riverwalk expansion was designed with the goal of embracing the river as recreational space, given recent increases in water quality. Among six different 'zones' created, The Cove was specifically designed as a dock for human-powered watercraft. This area provides easy access and a physical connection to the water which, in turn, allows for the new addition of kayak rentals to be launched on the riverwalk.



▼ Christian Philips.









Echoing Plateau

New Rochelle, New York, USA

Size 500

500,000 m2

Designer

Toshiki Hirano

Description

This design evaluated how to reconnect the land and the water by using an existing heritage building on the site as a key feature. The building itself would be sympathetically restored with its original facade and its interior was transformed into an arts and social space. The surroundings create an outdoor social space, which further expands to enhance connection to the waterfront through boardwalks, viewing points, public lawn conservation areas and a kayak dock.













Anable Basin RezoningLong Island, New York, USA

▼ WXY Studio.

Size 14.7 acres (total rezoning)

Designer WXY

Description The rezon

The rezoning would create a mixed-use and live-work district for production, and light-industrial uses for creative startups. Another large focus of the proposed redevelopment is the opening of space for public use. This includes pedestrian esplanades as well as access to the East River.







Spectacle + Engagement

- E Evangelia Shipwreck, Romania
- Dinghy Dock Pub & Restaurant, British Columbia, Canada
- River Exe Cafe, Exmouth, England
- Kayaking San Francisco, California, USA
- Kayak Polo, Copenhagen, Denmark
- Human Access Project, Oregon, USA
- Kelowna Paddle Trail, British Columbia, Canada
- Kayak-Share, Minnesota, USA





E Evangelia Shipwreck

Costinesti, Constanta County, Romania

Description

The E Evangelia cargo ship has been shipwrecked off the coast of the small seaside town of Costinesti on the Black Sea coast since 1968. The wreck is situated just off a beach and has been popular for locals and tourists alike to explore.



▼ Radu Mihai Tudoran (left, bottom), worldshipwrecks.wordpress.com (right).









Dinghy Dock Pub & Restaurant

Nanaimo, British Columbia, Canada

Completed

1989

Description

The only registered floating pub in Canada makes this experience a unique one. Moored off of Protection Island, the pub and restaurant allows for a short paddle across from the shores of the City of Nanaimo and offers non-motorized watercraft and motorized boat parking. A full-service seafood restaurant and bar offers stunning views of Nanaimo Harbour and Vancouver Island from both inside the dining room and from the patio.



▼ Mark Byrne (right, bottom), dinghydockpub.com (left).









River Exe Cafe Exmouth, England

2011

Completed

Description

A floating barge just off the water-ski lane on the Exe Estuary was created from two flat bed barges and a shed. Its goal was to maximize the experiences and views offered by the Exe Estuary. The cafe is entirely disconnected from land and operates from a generator and holding tanks for water supply. It has a capacity of up to 100 guests, both in the cafe and on the expansive deck.



▼ riverexecafe.com (left, bottom), exmouthrestaurants.co.uk (right).









Kayaking San FranciscoSan Francisco, California, USA

Description

A teaching and touring company, San Francisco's City Kayak offers various opportunities for beginner to advanced paddlers to explore the city from the water. Routes range from around the inner harbour over to Golden Gate Bridge, or across to Alcatraz. The program also provides monthly rental storage, as well as repairs for those who own their own equipment. The launch point at the docks is used for tours and is also accessible to the public at no charge.



▼ kayakcity.com









Kayak Polo

Copenhagen, Denmark

Description

A dedicated area for kayak polo on Amager Strand and Kalvebod Bolge provides a safe and fun area for this on-water sport. Change and showering facilities are provided for the players and all levels are welcome. The program runs from May 1st to October 1st, and longer if the summer weather extends. Rental of the polo lane includes everything needed to participate, including an instructor and umpire.













Human Access Project Portland, Oregon, USA


▼ MIG

Designer

MIG and Human Access Project

Description

The Human Access Project's goal is to transform Portland's relationship with the Willamette River by creating a human habitat and more accessibility points to the river. They explored, with the help of MIG, repurposing downtown boat docks as places for sanctioned swimming and non-motorized watercraft use.









Kelowna Paddle Trail

Kelowna, British Columbia, Canada

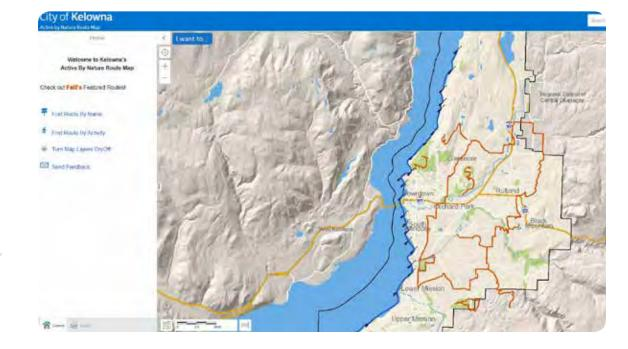
▼ kelowna.ca

Completed

ted 2018

Description

The Kelowna Dragon Boat Racing Club lead the installation of 22 buoys installed on Okanagan Lake to create the Kelowna Paddle Trail. The buoys include information on beach access and distances between each buoy along the trail to help in orientation and rest stops for the trail users. An online interactive map provides trail information.







Kayak-Share

Minneapolis, Minnesota, USA

Description

A joint effort between several private and public organizations including Minneapolis Park & Recreation Board, the Mississippi Watershed Management Organization, and the National Park Service, this kayak-share program offers pick up and drop off locations along the Mississippi River. The locations within Minneapolis and St. Paul are aligned with the local bike share stations, allowing an easy commute from land to water. The program was created as an urban recreational and transportation opportunity for those who don't own a watercraft but want a safe and enjoyable on-water experience.









Universal Accessibility

- Jericho Pier Renewal, British Columbia, Canada
- Granville Island Public Market Marina, British Columbia, Canada





Jericho Pier Renewal

Vancouver, British Columbia, Canada

Description

The renewed Jericho pier will focus on providing universal access for sailors. In partnership with the Disabled Sailing Association, the City of Vancouver is planning for the pier to provide an entry plaza for flexible public space and an accessible floating dock with a berthing capacity for up to 15 sailboats. Universally accessible features include gangways, wide concrete floats, hoyer lifts and a parking area for wheelchairs and scooters. This pier doubles as a viewing platform for visitors to take in the views of the Burrard Inlet and the North Shore mountains, as well as a spot for recreational and crab fishing.



▼ City of Vancouver.









Granville Island Public Market Marina

Vancouver, British Columbia, Canada

Description

Located at a busy local market and tourism destination, the Granville Island Public Market Marina serves both private vessels and the local passenger ferry system. The design features an accessible gangway to allow for universal access, including bicyclists who use the passenger ferry in the wide range of Vancouver's tides.







Policy + Strategic Planning Precedents

BOATING FACILITIES, STRATEGIES AND PLANNING STUDIES

There are few existing non-motorized watercraft strategies and planning studies. Those that do exist provide guiding principles and visions for overall directions of the programs. For example, the City of Portland has a strategy in place for the Willamette River which aims to increase safety of non-motorized watercraft activities while also generating a sense of attachment between residents and the river.

Such programs and strategies recognize that there are multiple stakeholders involved in the provision of recreational boating opportunities on water-bodies, including private landowners and higher levels of government. Partnerships among stakeholders are stressed in many of the projects.

FINANCE MODELS FOR CAPITAL INVESTMENTS

There was no discussion of financing in the programs reviewed. It appears that most of the programs are public initiatives supported by various types of partnerships. There are different levels of user-pay for the respective programs.

COMMERCIAL AND RECREATION OPERATIONS

There is no specific mention of commercial operations in the following precedent studies. Regulations for the operation of recreational boats and public access were mentioned in some plans. For example, the Minnesota Department of Natural Resources highlights the importance of regulating access to waterways to maintain safety. As such, they identify a number of safety regulation examples, including time zoning (i.e., access permitted between sunrise and sunset), area zoning (i.e., only non-motorized boats are permitted on the river), and directions of travel (i.e., travel must occur in a counter-clockwise direction). The Western Australia Department of Transport also highlights the environmental significance of regulating public access on waterways by encouraging users to retrieve all equipment after use and minimize the disturbance of wildlife.

MAINTENANCE RESPONSIBILITIES

All of the strategies and programs discussed in the research focus on non-motorized watercraft for recreational purposes on water bodies that are owned and operated by government bodies for public use, ie: within parks. The importance of cooperation and partnerships among stakeholders was identified in most strategies to provide a high level of facility maintenance.

POLICIES AND STRATEGIES

The policy and strategic precedents on the following pages are excerpts and select highlights from longer, more detailed, documents.





OREGON STATE MARINE BOARD, Non-Motorized Boating Program 2011 – 2016 Strategic Plan Report

Education, Engagement and Outreach

Goal

Be the primary source of boating resources and issues in the state.

Strategies

- Develop a proactive conflict resolution framework for specific issues that is transparent and inclusive of all interests
- Provide a variety of opportunities and methods for all boaters to have access to information and communicate with the Marine Board
- Consider the use of "issue summits," advisory committees and focus groups to involve the public in key policy issues of the Marine Board
- Increase outreach to and communication with all boater users and groups

Law Enforcement

Goal

Provide adequate and appropriate law enforcement.

Strategies

- Review and update law enforcement agreements with each county to ensure performance, accountability and appropriate funding
- Acknowledge regional differences while providing for the law enforcement needs of local waterways and boaters
- Encourage more consistency among counties

- Balance the needs of motorized and nonmotorized boaters
- Ensure adequate funding for law enforcement and safety activities, particularly for basic equipment and maintenance needs
- Develop several basic models for law enforcement boats while recognizing specific needs
- Continue to engage in conversations with law enforcement agencies and representatives

Environment

Goal

Continue to be a leader in protecting the waterways of the state.

Strategies

- Work with partner agencies to clearly delineate the Board's role in enforcement and regulation of environmental matters.
- Focus efforts on environmental stewardship issues
- Support and improve the aquatic invasive species program
- Develop and implement methods to identify and respond to emerging environmental issues
- Advocate for erosion reduction programs in sensitive areas
- Reduce pollution and waste through education and law enforcement

Explore opportunities to control noise pollution

Performance Measures

- Key Questions:
 - How can this goal be achieved?
 - How does this relate to other goals?
 - What are the best specific indicators of progress or success?
 - What existing or potential data gathering methods would be most effective/efficient?
 - What, if any, changes are needed? How should those be made?
 - Who are the responsible parties?
 - What reporting system is most effective?
 - What is the time schedule?
 - When is it time to move on?

CITY OF PORTLAND, Willamette River Recreation Strategy

Vision

A clean and healthy Willamette River is the pride of Portlanders, who fish, paddle, sail, pleasure-boat, swim, experience nature, and sightsee on its waters.

Goals

- Increase Portlanders enjoyment of, and direct experience with, the Willamette River
- Bring people closer to the River to foster an improved understanding of River history, economy, and ecology
- Manage recreation in concert with other City priorities to secure a net improvement in River health, by reducing or eliminating historic hazards for threatened fish and wildlife, and protecting



high-value habitat

 Provide for safe, enjoyable, and valuable on-water recreational experiences for all users

Facility Planning Guiding Principles

- Underscore that the location of future facilities needs to be strategic and fit into an overall system plan, as well as advance the City's commitment to environmental protection
- Weigh the benefits of separate launch sites (activity nodes) for non-motorized boaters in order to increase safety, promote community, and reduce conflicts with motorized boaters

River Recreation Facility Planning Guidelines

- Planning for projects needs to consider time lines for the regulatory permitting process and be cautious about adding more structures to the river
- The City needs to plan, design, and build facilities which fill gaps in service, documented by user demand, or which can serve the most users with the least impact
- Future planning, design, and construction needs to be consistent with current literature and agency guidance on environmentally-sensitive design, and appropriate location and size of proposed new facilities, especially regarding protection of species

WESTERN AUSTRALIA DEPARTMENT OF

TRANSPORT, Boating Guide – Swan Canning Riverpark Marine Safety

Environmental Regulations

- Minimize your boatwash
- Wash can damage shorelines, injure people, disturb nesting and feeding birds, damage moored boats, and interfere with other's enjoyment of the Riverpark
- Take home tenders, dinghies, and boats or use an approved storage facility
- Leaving vessels on the foreshore can damage vegetation
- Prevent antifouling and cleaning agents, paint, solvents and other chemicals from polluting the park
- Launch and retrieve your boat, fenders, or other watercraft without disturbing riverside vegetation or damaging riverbanks
- Always take care to avoid disturbing wildlife
- Take your rubbish with you
- Only anchor in areas clear of seagrass and never tie up to shoreline trees

MINNESOTA DEPARTMENT OF NATURAL

RESOURCES, Local Surface Use Zoning

Purpose

To enhance the recreational use, safety, and enjoyment of lakes and rivers and to preserve them as natural resources of the state.

Considerations for Surface Use Zoning

Accommodate all compatible uses, where feasible

- Minimize adverse impacts on natural resources
- Minimize conflicts between users to provide for maximum use, safety and enjoyment
- Conform to standards set in law and rule

Factors Affecting the Type of Controls Selected

- The type of water body
- Size
- Depth and shape of the water body
- Current and future shoreland development
- Relationship to other water bodies
- Environmental factors
- Accident and safety data
- Recreational use patterns

Options

- Time Zoning
 - Used in conjunction with other techniques to define times, days of the week, or periods during the year
 - 24 hrs/day
 - Sunrise to sunset
 - 9 am to 6 pm
 - Noon to 6 pm
 - Memorial Weekend through Labor Day Weekend
 - All year
- Directions of Travel





- Control conflict from high speed activities on a lake, where speed zones may also be established
- Counter-clockwise direction of travel
- Motor Type and Size
 - Controls speed
 - Mostly in smaller water bodies where there is minimal motorboat use or where future development is planned
 - No motors; electric motors 10 hp or 25 hp permitted
- Speed Limits
 - Controlling watercraft speeds for safety or resource concerns
 - Requires more enforcement than other types of controls
 - Slow/no wake, 15 mph, 40 mph
- Area Zoning
 - Identifies specific restrictions on a lake or river
 - Marked with buoys or signs placed by the local government
- Other restrictions
 - Type and size of watercraft
 - Swimming
 - Motor vehicle use on ice

CITY OF SURREY, Surrey Blueways Plan

Program Principles

- Design a management plan that will avoid public access to private property
- Encourage responsible recreational paddling on Surrey's waterways, within the carrying capacity of the waterways, both for comfort of people users as well as waterfowl
- Take an 'adaptive management' approach to Surrey Blueways, where the program will be designed to adapt as more detailed information and use experience comes forward
- Phase in the program slowly and direct shortterm attention to realizing existing opportunities and solving existing conflicts, moving to gradual expansion of the program based on initial successes
- Build a program that recognizes the partnerships that will be necessary to create an effective management approach, including:
 - Naturalists community
 - Local dyking districts
 - GVRD Parks
 - Ministry of Environment, Lands and Parks
 - Canadian Wildlife Service
 - Port Authorities
 - Fisheries and Oceans Canada and Coast Guard
- Create a recreational experience focused on family and entry-level paddlers in canoes and kayaks. Play a role in discouraging motorized

- watercraft above the seadams.
- Offer a range of non-motorized watercraft experience, allowing for user choice and variety, as well as the upgrading of user paddling skills over time
- Enhance the tourism and environmental offerings of the City of Surrey
- Recognize the limits of jurisdiction of the City over navigable water use. The focus of the program will be on design and management facilities owned and operated by the City and its partners. It is recognized that other agencies control navigable waters.

STATE OF CALIFORNIA DEPARTMENT OF BOATING AND WATERWAYS, Non-Motorized Boating

Definition

Non-motorized boat means any boat not currently registered with a vessel registration (CF) number from the California Department of Motor Vehicles. This non-motorized boat definition includes: (1) boats propelled by paddles or oars (usually without a motor), such as canoes, kayaks, inflatable boats and rafts, rowing boats (including row boats, shells, sculls, dories, and driftboats), and other types of manually propelled boats; (2) small sailboats, 8 feet in length or shorter (and usually without a motor); and (3) sailboards and kiteboards.



Eco-Tourism Best Practices

Ecotourism is defined by the Nature conservancy as "environmentally responsible travel to natural areas, in order to enjoy and appreciate nature (and accompanying cultural features, both past and present) that promote conservation, have a low visitor impact and provide for beneficially active socio-economic involvement of local peoples."

Eco-Tourism is enjoyed by locals and visitors alike; it offers an ecological experience in the natural environment. Ecotourism fosters:

- Conscientious, low-impact visitor behavior
- Sensitivity towards, and appreciation of, local cultures and biodiversity
- Support for local conservation efforts
- Sustainable benefits to local communities
- Local participation in decision-making
- Educational opportunities

Eco-tourism best practice initiatives are generally in the public interest, are ecologically sustainable and ensure – to the greatest possible extent – the preservation of the natural condition of the environment and protection of its cultural values and resources.

Examples of best practices should consider:

- Site values and constraints and awareness of management priorities;
- Site layout and design that blends into the existing landscape;
- Construction methods for future projects that have minimal impact;
- Energy, water and waste systems that promote the conservation of resources, including aesthetics of the existing/natural environment;
- Well-informed visitor interpretation and activities that raise awareness of the importance and value

of the area; and,

 Long term community partnerships, cultural awareness and shared economic benefits.

Examples of best practices could include:

- Protecting, conserving and investing in the environment;
- Reducing, reusing and recycling waste;
- Responsible use of resources such as land, water, energy, culture, etc.;
- Investment in people (employees and local population) and empowering local people;
- Fair (favourable) workplace policies;
- Fair business practices; and,
- Support for local economy trade linkages with local communities/economy.

Many eco-tourism ventures occur in remote locations with typically limited economic opportunities for the local populace. Best Management Practice (BMP) that supports local initiatives and employment are seen as beneficial but may not be as applicable for the *On Water* initiative in Vancouver.

¹ https://www.nature.org/greenliving/what-is-ecotourism.xml



Universal Accessibility Best Practices

Universal accessibility to floating docks on tidal water bodies presents a unique challenge. Improving access to such facilities will enhance safety and usability for the surrounding community.

The major challenge in providing universal access for the design of docks in Vancouver is its dramatic tidal range. For example, False Creek experiences a tidal elevation change of 5.9m between the record low and record high tides. During low tides, many of Vancouver's existing docks present accessibility challenges due to the steepness of the gangway. A gangway slope that meets the accessibility goals of recognized standards – such as the ADA Standards for Accessible Design and the CAN/CSA-B651 Accessible Design for the Built Environment – requires a significantly longer and therefore more expensive gangway system than one with a steeper slope.

When a marine facility is designed, the designer must determine the applicable tide range. Therefore, it is important to understand the amount of time during which various tide levels are experienced. Based on four years of water level Fisheries and Oceans Canada data from Point Atkinson, West Vancouver, it is determined that if gangway slopes are designed for the Lower Low Water Large Tide (LLWLT El.-0.1m), 99.9% of the time between 7am to 10pm, the gangways would not exceed the design slope.

However, if the gangway slopes are designed only for the Mean Water Level (MWL El.3.0m), only 59% of the time between 7am to 10pm, the gangways would not exceed the design slope. Generally, water levels are lowest and occur most frequently during the summer operating hours. A universal approach will serve the broadest number of users and minimize costly retrofits in the future. Every opportunity to create common pathways, routes and gangways appropriate for all users is the objective, rather than designing separate routes or accommodations for people with disabilities, older adults and seniors.

▼ Accessible ramp at David Lam Park, Vancouver.





A fundamental requirement for developing more universal access is to provide a path of travel that is safe, continuous, and unobstructed to people with disabilities. Facilities that are designed and constructed in a manner that satisfies this objective need to consider various design measures such as ramp slopes, appropriate path dimensions, path surfacing, railings, and signage.

The following paragraphs discuss some of the general guidelines and best practices to follow for inclusive dock facility planning and the major principal design considerations.

PLANNING AND DESIGN RESOURCES + REFERENCES

Guidelines for Universal Access to New Public Docks in False Creek, City of Vancouver, 2012

Design Guidelines for Accessible Outdoor Recreation Facilities, Canadian Heritage, Parks Canada, 1994, Section 4.15

GENERAL GUIDELINES FOR FACILITY PLANNING AND DESIGN

In general, dock facilities should have short and easy routes to follow with the fewest possible changes in level; adequate route width and surface; appropriate route and activity signage; smooth and stable surfaces at all transition points; easy to use facilities and equipment (if applicable).

GANGWAY AND RAMP SLOPE

A two-tiered criterion for design of ramp and gangway gradients for new docks is as follows:

- Begin with the goal of providing a maximum gradient of 1:20 (5%) on all ramps and gangways within the tidal range from LLWLT (El. -0.1m CD) to HHWLT (El. 5.0m CD).
- If, due to space constraints this cannot be achieved, then the design criteria should be a maximum gradient of 1:20 (5%) during the tide range El. 2.0m CD to HHWLT, and a maximum gradient of 1:12 (8%) during the tide range LLWLT (El. -0.1m CD) to El. 2.0 CD.

It is worth noting that the greater the change of elevation, the more challenging the solution becomes. If the slope is reduced, then the required length is greater. While the desired shallow slope can be more accommodating for wheelchair users, a longer path of travel to attain the required rise may be objectionable to some users who have difficulty traveling longer distances.

PATH OF TRAVEL WIDTH

To allow greater accessibility and permit simultaneous travel of two wheelchairs in opposite directions, the recommended clear width of all connecting pathways, ramps and gangways is 1500mm. Routes serving oneway pedestrian traffic should be a minimum of 920mm clear width.

For areas such as landings and floating docks, where changes in direction occur and/or space is required for maneuvering or resting, the recommended clear width is 3150mm.

PATH OF TRAVEL CROSS-SLOPE

The cross-slope of a path of travel should be minimized while allowing a slight slope for drainage. The cross-slope of gangways, transition plates and floating docks should be designed and constructed to not exceed a maximum of 2 percent (1:50).

PATH OF TRAVEL SURFACE

The path of travel should be free of abrupt changes in level or gaps. To eliminate abrupt changes in level or gaps, transition plates should be used. Transition plates are sloping pedestrian walking surface located at the ends of a gangway. They should also have a maximum of 1V:20H slope.

HANDRAILS. TOE RAILS AND GUARDRAILS

Handrails

Handrails are an important feature, as they provide support and guidance, maintain balance, prevent falls and serve as a visual and tactile wayfinding guide. They should be graspable and provide a firm and



comfortable grip for the hand to slide along the rail without obstruction. Mid-rails should also be used as a safety precaution for children or movement of carts and by people in wheelchairs to aid in negotiating ramps and gangways.

Toe Rails

Toe rails or toe boards, should be provided to prevent wheels or walking aids from slipping off the edge and to guide the visually impaired who rely on canes. The top of the toe rail/board should be at least 100mm above the ramp/gangway surface and the space between the bottom of the toe rail/board and the ramp/gangway surface must not exceed 13mm. The gap is provided to allow for drainage.

Guardrails

Guardrails should be provided along any open sides of an area such as landings or viewing platforms to prevent a fall to a lower level, where there is a difference in elevation of more than 600mm between the walking surface and the adjacent surface; or, the adjacent surface within 1.2m of the walking surface has a slope of more than 1V:2H.

EDGE PROTECTION

Edge protection is desirable whenever there is a concern about falling into the water or the presence of a hazardous drop-off. A high contrast, detectable ground warning surface, as opposed to a raised curb to indicate the location of the dock edge, should be preferred for public docks. Raised curb should not be used in high traffic public dock facilities because they create a potential tripping hazard for people with disabilities, as well as the able-bodied, who prefer a

clear edge to transfer themselves between the dock and the boat.

WALKING SURFACE

All walking surfaces that are within a barrier-free path of travel should be stable, firm and non-slip; remain non-slip and firm under wet conditions; avoid too much texture for slip resistance, which could create rolling friction that interferes with wheelchair mobility; have no opening that will permit the passage of a sphere more than 13mm diameter; and, have no elongated openings oriented approximately perpendicular to the direction of travel.

Detectable warning surfaces provide important navigation cues for people with vision impairment and are used to inform people who are walking over

▼ Non-skid black rubber gangway surface at David Lam Park, Vancouver.



them of possible hazards. Detectable ground warning surfaces consist of standardized features that are intended to be detected either underfoot or by a long white cane.

A detectable hazard indicator should be located at an unprotected drop-off edge, such as the leading edge of a floating deck to serve as a "stop" sign for the visually impaired.

These hazard indicators are typically implemented in transit platforms and curb ramps. These tactile warning surface products are available in many forms. For new construction, the cast-in-place detectable warning tiles are most commonly used.

SIGNAGE

Signs provide essential information to everyone. Signage, in general, should be simple, uncluttered and incorporate plain language; use of international standard graphic symbols and sharp contrast in color; be consistently located; be positioned to avoid shadow areas and glare, and be placed at decision-making points along routes of travel. The intent of the symbol must be evident, culturally universal and not counterintuitive. To enhance readability, raised tactile lettering should incorporate edges that are slightly smoothed.

MATERIALS AND FINISHES

The selection of suitable walking surfaces is critical to the safe and easy movement of persons using all kinds of mobility aids as well as persons with vision impairment. Finishes that are slip resistant and not highly reflective is desirable. Figure 3 references



FIGURE 3: POTENTIAL FOR SLIP ON FLOOR AND TREAD FINISHES * (CAN/CSA-B6581)							
Material	Dry + Unpolished	Wet	Remarks				
Concrete	Low	Moderate to Low	If textured finish or a non-slip aggregate is used, potential for slip can be low				
Mastic Asphalt	Low	Low	-				
Rubber (sheets or tiles)	Extremely Low	High	Not suitable near entrance or other forseeably wet areas				
Rubber, smooth and ribbed	Low	High	-				
Steel profile (diamond plate)	-	Moderate	Class determined by DIN ramp method. No dry value determined				
Timber (finished)	Extremely Low	High	Applies to sealed, varnished or polished timber				
Timber	Low	Moderate					

^{*} Depending on the precise nature of the wearing surface, seemingly similar products made from the same material can be totally different in terms of their slip-potential characteristics. It is especially important that specifiers are aware that many products will change significantly merely on installation. Wear, usage, contamination, cleaning, and maintenance regimes will all affect the performance of the product over its lifetime.

the Canadian Standard CAN/CSA-B651, Table D.1 Potential for slip of floor and tread finishes, and only include materials applicable to public dock facilities.

Concrete docks are generally more expensive but they are typically more durable, sturdier, require less maintenance and can be more environmentally friendly. Concrete also provides better traction when wet compared to timber.

Other materials not mentioned in the reference table but are often used in public dock facilities include aluminum and asphalt with non-slip coatings. Extruded aluminum decking is frequently used for gangway decks, typically with small continuous raised ridges that provide good traction. The traction on these decking can be further enhanced by running the deck material through a knurling roller that impacts small

v-grooves across the ridges at close intervals, resulting in a multiple-row tooth-like surface. Relatively "soft" aluminum alloys should not be used to manufacture these decking as it can wear smooth in high traffic areas over time. As for asphalt, there are non-slip coatings available on the market that can be applied to enhance traction.

TEXTURE AND COLOUR

The ability of many people – including an individual with a visual disability to navigate an environment – can be promoted through the strategic use of colour and texture. Heavy or busy patterns should be avoided as these can add visual confusion to settings for persons with low vision.

Colour schemes should incorporate a pronounced colour contrast, to differentiate boundaries of objects,

distinguish objects from their background, and to generally enhance spatial orientation. Generally, for seniors and persons with vision impairment, colours in the warm end of the spectrum (yellow, orange, bright red, etc.) are easier to recognize than those at the cool end of the spectrum. Signs should incorporate pronounced glare-free colour contrast. A minimum colour/brightness contrast of 70% light reflectance is required. For signs, the most visible colours are white or yellow on a black, charcoal or other dark background, such as brown, dark blue, dark green or purple. Black lettering on white is also acceptable, although less readable than the reverse. Unacceptable background colours are light grey and pastel colours. Red lettering on a black background is also unacceptable.

All textured surfaces used as detectable warning devices should be cane-detectable and clearly



differentiated from the surrounding paving surfaces. For details, refer to the guideline for walking surfaces. If, for any reason, the standardized detectable warning surfaces cannot be implemented, suitable surfaces that include a change in texture and/or high color contrast should at least be incorporated into the design. The same texture should be used to identify the same type of hazard consistently throughout all the public docks in False Creek.

LIGHTING

Along routes of travel and at entrances to public dock facilities, exterior illumination should provide a consistent level or pattern. Lighting should also be used to emphasize important features such as entrances, stairs, ramps or gangways. Generally, exterior lighting should be 25% higher than the Illuminating Engineering Society of North America Standards, Recommended Illuminance Levels for Pedestrian Ways. At pedestrian entrances, lighting levels should be minimum 100 lux consistently over the entrance area, measured at the ground. Lighting should minimize glare on adjacent public and private uses, including residential and on the water for vessel operators. Consideration should be given to the use of full cut-off fixtures with colour corrected light sources. All lighting should provide a full colour spectrum; be evenly distributed to minimize cast shadows, and high enough to clear normal snow accumulation. Supplementary lighting should be provided to highlight key signage and orientation landmarks. The level of illumination on signs that depend on incident lighting should be at least 200 lux.

MAINTENANCE

To preserve the life of any structure and associated components, regular and routine inspection and maintenance is highly recommended. For universal accessible docks, best practices include routine inspection and maintenance, which is vital to ensure a safe and accessible facility is always available. The following section discusses some of the operational/maintenance implications for universal accessible public docks.

Gangways

One of the key criteria in maintaining accessibility is to ensure walkways are clear of any obstructions and tripping hazards. The 13mm gap provided between the deck surface and underside of the toe rail will provide adequate drainage. Periodic pressure washing should be conducted to keep the surfaces clean from bird droppings or miscellaneous debris. Any non-slip surfaces applied on the deck surface should also be checked regularly and replaced if damaged. Mechanical components such as rollers, pins and bushings should be checked for signs of wear such as flat spots, missing fasteners or dislodged bearing material.


Handrails, Toe Rails, and Guardrails

Handrails, toe rails and/or guardrails on gangways, ramps, stairs and intermediate landings (fixed or floating) should also be regularly checked to ensure they are continuous, smooth and free from any damage and/or obstructions. Periodic paint touch-up may be required to ensure a sharp colour contrast is maintained since the visually impaired rely on this for their safety.

Floating Docks

In terms of maintenance, floating docks should also be checked regularly for damage and/or obstructions. Renewal of UHMW pads at guide pile support locations and fender rub strips may be required. Periodic pressure washing, inspection of paint coatings and/or cathodic protection (if installed) for the guide piles should also be conducted.

▼ Tactile warning strips allow a user to detect a nearby edge.



Ecological Review

Biophysical Information Shoreline Units Potential Impacts Gap Analysis 49

51

55

Park Board Meeting: June 10, 2019



Biophysical Information

The study area for the project includes Burrard Inlet along the City of Vancouver shoreline from Spanish Banks, Jericho Beach, Kitsilano, the West End and Stanley Park shorelines, to False Creek and the south shore of Vancouver Harbour.

The upland or terrestrial portions of the shoreline around Vancouver are characterized as the Dry Maritime Coastal Western Hemlock (CWHdm) biogeoclimatic subzone, with the exception of a small

portion of the shoreline near Spanish Banks, which is considered Very Dry Maritime Coastal Western Hemlock (CWHxm) (Figure 4). The CWH is the rainiest biogeoclimatic zone in British Columbia, although the dry and very dry maritime variants are influenced by a strong rainshadow that results in reduced precipitation. The CWH typically has a cool mesothermal climate: cool summers (although hot dry spells can be frequent) and mild winters. Mean annual temperature is about 8°C and ranges from 5.2

▼ Figure 4: SHIM 2013, Government of British Columbia 2012.



to 10.5°C among the CWH subzones (Meidinger and Pojar. 1991).

The study area is classified as part of the Georgia Depression Ecoprovince, a large basin that encompasses the southeastern Vancouver Island Ranges and the Nanaimo Lowlands in the west, the Strait of Georgia, Gulf Islands and Strait of Juan de Fuca in the middle, and the Georgia Lowlands and the Fraser Lowlands in the east (Demarchi 2011). The majority of the human population in British Columbia occurs in this Ecoprovince, resulting in the environment having been greatly modified. The Georgia Depression is influenced by the rainshadow in the lee of the Vancouver Island Ranges and the Olympic Peninsula and sustains the longest growing season in British Columbia. At lower elevations, forested areas are dominated by Douglas-fir (Pseudotsuga menziesii) and include grand fir (Abies grandis), western redcedar (Thuja plicata), and western flowering dogwood (Cornus nuttallii). Understories typically include dense layers of salal (Gaultheria shallon), dull Oregon-grape (Mahonia nervosa), sword fern (Polystichum munitum), starflower (Trientalis borealis), and various moss species.

The Georgia Depression can be subdivided into three Ecoregions containing seven Ecosections. The study area is described as the Fraser Lowland Ecosection which is part of the Lower Mainland Ecoregion (LMO). The LMO extends from Desolation Sound, south across the International border to the Chehalis River, it also includes the leeward slopes of the Olympic



Mountains (Demarchi 2011). The Fraser Lowland Ecosection includes the Fraser delta, estuary, lowlands, and associated uplands. The marine environment is dominated by the Fraser River estuary, as well as intertidal and nearshore zones (an epipelagic zone occurs within Burrard Inlet). The largest urban population in British Columbia occurs here.

The study area encompasses Burrard Inlet, which includes an outer (English Bay, False Creek) and inner (Vancouver Harbour, Coal Harbour) basin, each with distinct characteristics. Burrard Inlet is not typical of a west coast inlet as it lacks a sill at the seaward entrance, is relatively shallow, is not bounded by steep, precipitous cliffs, and receives considerable freshwater from an external source – the Fraser River. The relatively-wide outer basin extends from Point Atkinson and Spanish Banks to First Narrows. Sandy beaches are common along much of the perimeter of the outer basin and – when coupled with the local mountains and city skyline – it creates an ideal recreational shoreline, actively used throughout the year.

The outer basin is heavily used by pleasure craft and provides an essential marine highway for commercial vessels. The outer basin also has few dangerous shoals. The narrower 3.5 km-wide inner basin, Vancouver Harbour, extends eastward to Second Narrows, through the highly commercialized and industrialized sectors of Vancouver. In Vancouver Harbour, the foreshore has been greatly modified by landfill and dredging for industrial activity with few recreational areas remaining. Extensive shoals fan out from Stanley Park, and there is an isolated offshore shoal area near the eastern end. There is a large tidal range within Burrard Inlet, approximately 5.0m on



▲ Figure 5: iMap 2017

during typical tides, with a mean Higher High Water of 4.4 m and mean Lower Low Water of 1.1 m.

Approximately 63 other fish species occur in the nearshore areas of Burrard Inlet, including: Pacific herring (Clupea pallasii), lingcod (Ophiodon elongates), English sole (Parophrys vetulus), starry flounder (Platichthys stellatus) and rock sole (Lepidopsetta bilineata), Pacific staghorn sculpin (Leptocottus armatus), shiner surfperch (Cymatogaster aggregata) and quillback rockfish (Sebastes maliger) (Haggarty, 2001).

Within the study area, there are no fisheries-sensitive watersheds, wildlife habitat areas, sensitive streams, eelgrass or kelp beds, and it does not comprise critical habitat for Southern Resident Killer Whales (*Orcinus orca*). There are no commercial fisheries in the study

area, but Figure 5 shows a commercial shrimp fishery is recorded adjacent the shoreline area west of Stanley Park. The study area represents a crab fishing area of moderate importance. A small recreational surf smelt (*Hypomesus pretiosus*) fishery takes place in late spring and summer along Spanish Banks and near English Bay Beach.

Shoreline Units

The study area is subdivided for analysis into nine distinct water areas, known as Shoreline Units (SUs). Figure 6 and 7 list and show the locations of the shoreline units, which are defined based on similarities in physical conditions and use.

SU 01-03: OUTER BASIN OF BURRARD INLET

The southern shoreline of the outer basin of Burrard Inlet, including English Bay, has been subdivided into three Shoreline Units (SUs):

- Kitsilano Point (SU 03)
- Point Grey Road (SU 02)
- English Bay, Jericho Spanish Banks (SU01)

SPANISH BANKS (SU 01)

Shoreline Type

Sand beach with a small section of man-made/ modified shoreline

Habitat Type and Exposure

- Bedrock/Gravel semi protected
- Estuary or Sand/Mud very protected/ protected/semi protected.

Located immediately west of Jericho Beach (SU 8). Spanish Banks is composed of three distinct sections, east, west, and extension. Spanish Banks comprises a broad sand flat that is as much as 1 km in width during low tides.

This zone represents a finfish fishing area of moderate

importance (iMap 2017). Coho (Oncorhynchus kisutch) and chum (O. keta) salmon are reported as rearing in stream near Jericho Park in SU 01 (iMap 2017) and stream restoration has introduced coho salmon to Spanish Bank Creek to the west of the study area.

Three occurrences of Species at Risk are reported from Jericho Beach Park, adjacent to SU 02 (iMap 2017) including:

- Vancouver Island Beggarticks (Bidens amplissima) (a wetland vascular plant), recorded from Jericho Beach Park
- Green Heron (Butorides virescens), recorded from Jericho Beach Park
- Autumn meadowhawk (Sympetrum vicinum) (dragonfly), recorded from Jericho Beach Park

These species occur within the park, not along the immediate shoreline. No other Species at Risk occurrences are reported throughout the Study Area.

POINT GREY ROAD (SU 02)

Shoreline Type

Rock, sand and gravel beach

Habitat Type and Exposure

- Bedrock/Gravel semi protected
- Sand/Gravel semi protected
- Estuary or Sand/Mud very protected/ protected/semi protected

This area is located immediately west of Kitsilano Beach (SU 7), including Jericho Beach on the west side of Jericho Park at the west end of Point Grey Rd. Jericho Beach is the home of the Jericho Sailing Centre Association. The upland along this Shoreline Unit is predominantly single family residential housing

FIGURE 6: SHOREL			
Outer Basin of Burrard Inlet	Downtown Vancouver Shoreline	False Creek	Coal Harbour
Spanish Banks (SU 01) Point Grey Road (SU 02) Kitsilano Point (SU 03)	English Bay Beaches (SU 04) Stanley Park (SU 05)	Granville Island (SU 06) False Creek Central (SU 07) False Creek East (SU 08)	Coal Harbour (SU 09)





▲ FIGURE 7: Shoreline Unit locations.

with modified shorelines for erosion protection. Bedrock platforms are common and interspersed with sand and gravel substrates. Intertidal vegetation, namely sea lettuce (*Ulva sp.*) and rockweed (*Fucus distichus*).

KITSILANO POINT (SU 03)

Shoreline Type

Half man-made, sand beach, some gravel beach

Habitat Type and Exposure

- Bedrock/Gravel semi protected
- Sand/Gravel semi protected
- Estuary or Sand/Mud very protected/ protected/semi-protected

Located on the western shore of English Bay, the Kitsilano Point beach unit exhibits a variety of substrates including coarse sand, gravel, boulder and muddy sand. Upland, a seawall runs alongside the beach and Kitsilano Pool is at the west side. Vancouver Coastal Health (VCH), following the Canadian Recreational Water Guidelines, monitors the recreational water quality at Kitsilano Beach weekly from May 1st to September 30th and makes these results publicly available on their website.

SU 04-05: DOWNTOWN VANCOUVER SHORELINE

The downtown Vancouver shoreline includes units along the west end (English Bay Beaches) and the western shoreline of Stanley Park (Stanley Park):

- English Bay Beaches (SU 04)
- Stanley Park (SU 05)

ENGLISH BAY BEACHES (SU 04)

Shoreline Type

Mix of Rock Platform with sand and gravel beach/ sand beach

Exposure

Semi protected

English Bay Beach is located near the city's West End residential neighbourhood and is Vancouver's most popular recreational beach. The foreshore along this area is predominantly sand with some boulders and areas exhibiting coarser materials. The seawall runs all the way around English Bay from Stanley Park. A bunker C fuel spill closed English Bay to the public in 2015 but was reopened following cleanup.

This zone represents a recreational fishing for surf smelt of moderate importance (iMap 2017).

STANLEY PARK (SU 05)

Shoreline Type

Mix of Rock Platform with sand and gravel beach/sand beach

Exposure

Semi exposed/exposed

Stanley Park is Vancouver's largest urban park comprising 400-hectares of natural West Coast rainforest and is designated a national historic site of Canada. A 28-km uninterrupted waterfront path (seawall) is part of the Seaside Greenway initiative, which extends from the Vancouver Convention Centre to Spanish Banks Park. SU 05 includes Second and Third beaches. Second Beach is located at the

junction of Stanley Park Drive and North Lagoon Drive and is on the Seaside Seawall system. Third Beach, located at Ferguson Point in Stanley Park, is a naturally sandy beach surrounded by trees and is on the Seaside Seawall system.

The backshore of Stanley Park includes mature and old coastal forest. The link between the foreshore and the backshore is interrupted by the seawall and waterfront walkway. The shoreline along this unit includes sandy areas, bedrock platforms, boulder beaches and sand/gravel beaches. Areas that exhibit larger substrate and bedrock sustain extensive rockweed and sea lettuce beds typical of Pacific northwest foreshore habitats.

SU 06-08: FALSE CREEK

False Creek has been subdivided into three SUs, each defined by water uses common to the unit. The three units have the same shoreline types and exposures.

- Granville Island (SU 06)
- False Creek Central (SU 07)
- False Creek East (SU 08)

Shoreline Type

Man made, Bedrock/Gravel

Exposure

Protected/Very protected

False Creek is a short inlet that transects the City of Vancouver. Granville, Cambie, and Burrard Street bridges cross False Creek and create visual subdivisions. It is one of the four major bodies of water bordering Vancouver, along with English Bay,



Burrard Inlet and the Fraser River. Prior to European settlement, the head of False Creek was a broad tidal flat and the discharge point for a multitude of watercourses.

The cessation of industrial activity has led to increased observations of shore and seabirds such as cormorants, ducks, herons, kingfishers, owls, geese, crows, and gulls, as well as harbour seals.

Constraints to ecological improvements include residual industrial contaminants, water quality issues from sewer overflow and water uses, and a hardened shoreline that reduces habitat values.

Habitat Island, in False Creek East, is an urban sanctuary created along Southeast False Creek. More than 200 native trees, as well as shrubs, flowers and grasses that grow naturally in this region have been planted along the waterfront path and on the island. The island was created as part of the development at Southeast False Creek.

The False Creek Watershed Society has had success wrapping pressure-treated pilings with fabric to ensure that Pacific herring eggs, which are attached to underwater vegetation, were viable. This enhancement technique was pioneered in Squamish has been successful in a variety of industrial and former industrial waterfront areas with a paucity of underwater vegetation, the favored attachment site for spawning herring.

COAL HARBOUR (SU 09)

Shoreline Type

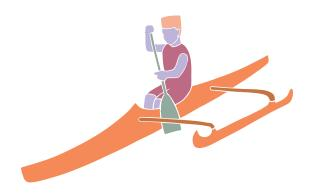
Man-made on southern half, sand and gravel flat on northern half with waterfront walkway and seawall

Exposure

Very protected/protected

Coal Harbour is a shallow basin that is defined largely by seawalls and hardened shoreline west of the more industrialized portions of Vancouver Harbour. Dense marina and boat moorage facilities occupy the majority of this zone. Lying to the east of this shoreline unit, Crab Park and New Brighton Park provide shoreline park access from the upland. The northern shoreline of this zone includes the seawall and waterfront walkway of Stanley Park. The southern shore includes marina development, vertical seawalls and bulkheads and rip rap shorelines.

Lost Lagoon, to the west of SU 09, was originally a shallow tidal bay and part of Coal Harbour. The Stanley Park causeway has cut off tidal exchange and Lost Lagoon is now a primarily freshwater lake.



SOURCES

Adopt-A-Beach: http://ecomb.org/programs/litter-prevention/adopt-a-beach-program/

Blue Flag designation: https://environmentaldefence. ca/blue-flag/ Accessed November 30th, 2017.

CRIMS. http://maps.gov.bc.ca/ess/sv/crims/ Accessed December 6th, 2017.

Demarchi, A.D. 2001. The British Columbia Ecoregion Classification. http://www.env.gov.bc.ca/ecology/ecoregions. Accessed November 30th, 2017.

Fraser River Estuary Management Program (FREMP). 2017. Burrard Inlet Environmental Action Program & Fraser River Estuary Management Program Habitat Atlas. From: www.cmnmaps.ca/FREMP/

Government of British Columbia. 2012. Biogeoclimatic ecosystem classification subzone map. From: ftp://ftp.for.gov.bc.ca/HRE/external/!publish/becmaps/PaperMaps/field/DCK_ChilliwackResourceDistrict_SouthCoastRegion field.pdf

Green Shores. http://stewardshipcentrebc.ca/Green_shores/ Accessed November 30th, 2017.

Haggarty, Dana. R. 2001. An Evaluation of Fish Habitat in Burrard Inlet, British Columbia. Master Thesis. Department of Zoology, University of British Columbia.

iMap. Accessed December 6th, 2017.

Meidinger, D. and J. Pojar. 1991. Ecosystems of British Columbia. Province of British Columbia Special report series. ISSN 0843-6452, No. 6.



Potential Impacts

Opportunities for environmental enhancement, mitigation and stewardship associated with on-water recreation are derived from potential effects on the environment generated by facility construction, maintenance and operations, facility use and on-water use that may occur away from the shoreline access areas. The environmental effects associated with non-motorized water recreation are generally considered small in scale and of low severity.

On-water facilities and activities can affect the marine and nearshore environment through:

- Disturbance of sensitive marine and backshore ecosystems. Launching water craft and foot traffic at low tide can lead to trampling of infaunal communities, benthic organisms and benthic vegetation. Long term use of a site at low tide can lead to reduce productivity of nearshore ecosystems. Sensitive backshore ecosystems can be displaced by upland facilities, disturbed during use and modified to allow for access to the water.
- The introduction, movement, or spread of marine invasive species. Marine and freshwater invasive species can be spread between water bodies on equipment such as boats and personal wear such as waders or wet suits. The majority of marine invasive species transfer results from bilge water releases from large ships and from transboundary transfer of aquaculture products which are not generally associated with small scale on water recreation. Invasive terrestrial species, particularly plants (e.g Japanese knotweed) can be introduced thorough landscaping, taking advantage of disturbed areas or expansion via natural drift of seeds or viable vegetative plant fragments.
- Changes in marine wildlife behaviour from feeding or harassment. Feeding wildlife, particularly birds and marine mammals along shorelines, can change their behaviour, affect their conditions and lead to unfavorable management outcomes for wildlife. Intentional harassment can lead to reduced condition for many species. Passive recreational activities that

- interfered with critical life history functions such as sightseeing in close proximity to marine mammal haul outs can affect offspring care, rearing and feeding.
- Introducing pollution (e.g., litter; deleterious substances) to the marine environment. Physical garbage can be detrimental to backshore and shoreline areas and discarded refuse offshore can affect fish and wildlife feeding, and damage benthic habitats. Pollution that affects water quality (human waste, fuels & lubricants) can negatively affect fish and wildlife species and human recreation. Light pollution can affect fish and wildlife behaviour.

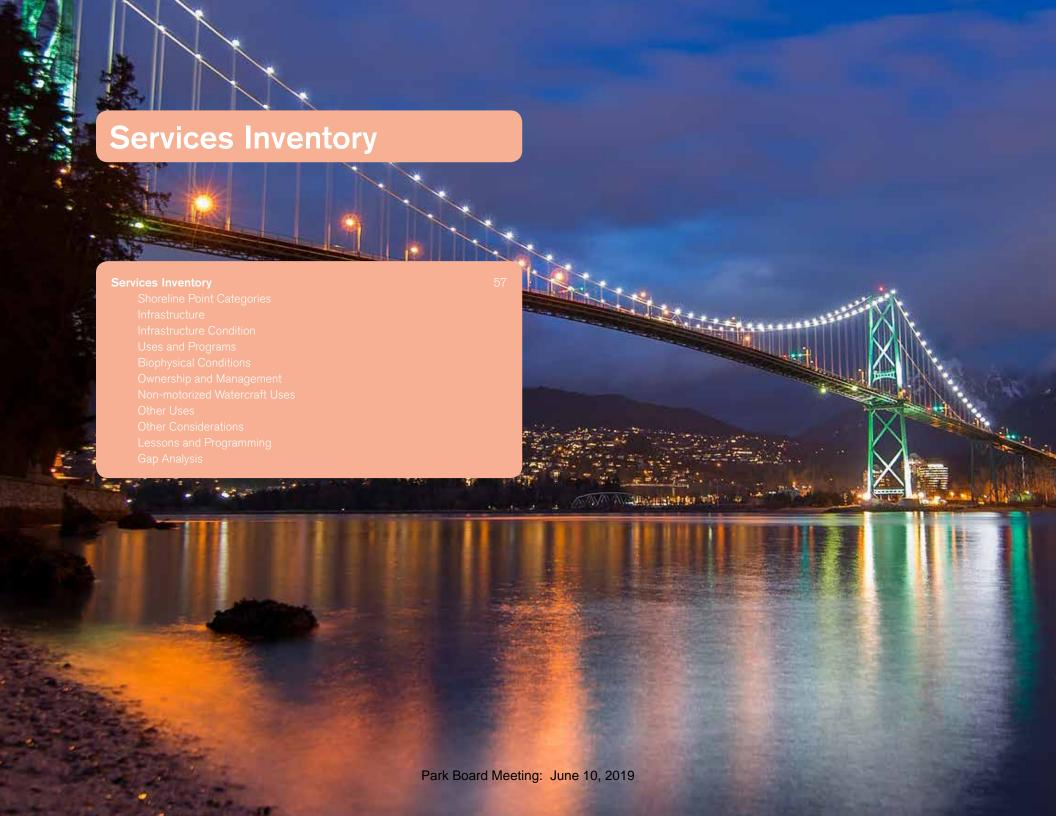
GAP ANALYSIS

Through the research on potential impacts, a series of gaps have been identified. The following highlights the gap discovered:

GAP ANALYSIS

 There are currently no interpretive materials regarding ecosystems or ways to minimize impacts on them.

See On Water, Vancouver's Non-Motorized Watercraft Recreation Strategy for recommended Directions, Strategies and Actions to address identified gaps.





Services Inventory

The following is an inventory and analysis of existing facilities, access points, water areas, and programs that support non-motorized watercraft activities in the study area. The sources of data include public engagement; GIS (mapping) data from the City, Vancouver Fraser Port Authority and other organizations; background documents; and input from the *On Water* Advisory Committee. See Appendix D for additional detailed maps.

The analysis is a summary of the strengths and challenges based on current conditions. The inventory of the infrastructure and natural features that support the use of Vancouver's waterways by non-motorized watercraft includes the following key elements:

- Shoreline Points: locations with infrastructure supporting non-motorized watercraft
- Shoreline Units: distinct areas of the water and the adjacent shoreline, as discussed in the previous section.
- Water Lots and Jurisdiction: legal and regulatory considerations that affect non-motorized watercraft activities

SHORELINE POINTS

Figure 8 lists the locations of shoreline points used by non-motorized watercraft. The tables in the following pages show the data available for each point.

The shoreline points are organized within the following categories:

- Major Dedicated Facility: facilities that focus on non-motorized watercraft use
- Other Major Facility: facilities that serve multiple purposes, with some services that support nonmotorized watercraft use
- Beach: beaches that may be used for nonmotorized watercraft, with varying degrees of infrastructure
- Ferry dock: docks for the marine ferries, which may be used by boaters for access to and from the shoreline
- Other: other locations where non-motorized watercraft use is supported on land or by a dock that is not a ferry dock

FIGURE 8: NON-MOTORIZED WATERCRAFT SHORELINE POINT CATEGORIES							
Major Dedicated Facility Other Major Facility Beac		Beach	Ferry Dock	Other			
 Creekside Paddling Centre Jericho Sailing Centre Kitsilano Yacht Club Vancouver Rowing Club 	 Burrard Civic Marina False Creek Community Centre / Alder Bay Dock Heather Civic Marina Kitsilano Beach Vanier Park Launch Ramp 	 English Bay Beach Habitat Island Jericho Beach Locarno Beach Second Beach Spanish Banks Sunset Beach Third Beach 	 Aquatic Centre Ferry Dock David Lam Park Ferry Dock Granville Island Ferry Dock 1 Granville Island Ferry Dock 2 Hornby Street Ferry Dock Maritime Museum Ferry Dock Plaza of Nations Ferry Dock Spyglass Ferry Dock Stamp's Landing Ferry Dock The Village Dock Yaletown Ferry Dock 	 CRAB Park at Portside Ecomarine Island Harbour Green Park Quayside Marina 			



INFRASTRUCTURE

Figure 9 shows the infrastructure located at or near each of the shoreline points.

Analysis

Three of the major dedicated facilities and three of the other major facilities have a wide range of services available. The three additional major facilities have limited services. Most of the beaches have washrooms and concessions only. The ferry docks and other facilities have minimal services.

Strengths

- Vancouver has some excellent facilities that support non-motorized watercraft activities
- Paddlers appreciate the newer facilities, including the Creekside Paddling Centre and the new washrooms, docks and launching ramps near Burrard Civic Marina
- An Alder Bay dock renewal project is under way, and new options for storage at False Creek Community Centre are being considered
- Parking lot boat storage at False Creek Community Centre is expected to stay for some time
- A multi-use, publicly accessible facility, marina and restaurant has been proposed as part of the North East False Creek development
- Creekside and Jericho have a great capacity to support civic and community events, and False Creek and Vancouver Rowing Club are able to support reasonably-sized events
- In 2018, the Park Board placed mates on some beaches to provide wheelchair access onto the beach

FIGURE 9: INFRASTRUCTURE							
Shoreline Points	Meeting Space	Shower / changing facilities	Equipment washing facilities	Watercraft / equipment storage	Accessibility	Washrooms	Concession / Restaurant
Major Dedicated Facility							
Creekside Paddling Centre				Х	UA	Х	
Jericho Sailing Centre	Х	Х	Х	Х	UA	Х	Χ
Kitsilano Yacht Club	Х	Х	Х	Χ	Α	Х	
Vancouver Rowing Club	Х	Х	Х	Х	Α	Х	Χ
Other Major Facility							
Burrard Civic Marina	Х	Χ	Χ	Х	Α	Х	
False Creek Community Centre / Alder Bay Dock	Х	Χ	Х	Х	UA	Х	Χ
Heather Civic Marina		Х	Χ	Χ	Α	X	Χ
Kitsilano Beach		Х			Α	X	Χ
Vanier Park Launch Ramp					Α		
Beach							
English Bay Beach			Х	Х	А	Х	Х
Habitat Island					Α		
Jericho Beach					А	Х	Χ
Locarno Beach					А	Х	Х
Second Beach					Α	Х	Х
Spanish Banks		Х			Α	Х	Χ
Sunset Beach					А	Х	Χ
Third Beach		Х			Α	Х	Х



FIGURE 9: INFRASTRUCTURE							
Shoreline Points	Meeting Space	Shower / changing facilities	Equipment washing facilities	Watercraft / equipment storage	Accessibility	Washrooms	Concession / Restaurant
Ferry Dock							
Aquatic Centre Ferry Dock					Α		
David Lam Park Ferry Dock					PUA		
Granville Island Ferry Dock 1					Α		
Granville Island Ferry Dock 2					PUA		
Hornby Street Ferry Dock					Α		
Maritime Museum Ferry Dock					А		
Plaza of Nations Ferry Dock					Α		
Spyglass Ferry Dock					Α		
Stamp's Landing Ferry Dock					Α		
The Village Dock					PUA		
Yaletown Ferry Dock					Α		
Other							
CRAB Park at Portside					А		
Ecomarine Granville Island					А		
Harbour Green Park					А		
Quayside Marina					Α		

X = indicates infrastructure, UA = universally accessible – facilities provide a fully-accessible path from land to dock and from dock to a non-motorized watercraft (ie: davits)

PUA = partially universally accessible – facilities provide a fully-accessible path from land to dock

A = accessible – facilities have restricted access (such as steep ramps at low tides) or lack of in-water infrastructure (ie: beaches)

Challenges

- Only two major facilities are universally accessible and three ferry docks are partially accessible
- Few of the shoreline points offer multi-purpose amenities with opportunities for launching of watercraft, seating/gathering areas, food services, support infrastructure and more
- Demand for storage is reported to exceed supply
- There is demand for more and better facilities for paddling groups at Burrard Civic Marina and in other locations
- Creekside Community Centre is closed on holidays, leaving no public washrooms open at this location
- Boat storage racks under the north of Cambie Bridge were removed due to functional and safety concerns. Options for relocation include Granville Island, Burrard Civic Marina, or a new development at Northeast False Creek
- Coal Harbour has suitable waters for use and Vancouver Rowing Club uses the area, but there is nowhere to launch non-motorized watercraft
- Harbour Green Park Dock is closed to the public at present due to damage from unauthorized use
- Burrard Civic and Kitsilano Yacht Club are less able to host civic or community events, due to lack of buildings and small size respectively
- False Creek and Creekside have limited shared social spaces and Burrard Civic lacks any interior social spaces of use to the boating users



INFRASTRUCTURE CONDITION

Figure 10 shows the condition of infrastructure at shoreline points that has been assessed and identifies those where additional assessment is a priority. The following are the definitions used in the rating of the condition:

- Excellent: new facility
- Good: condition assessment rating is good
- Fair: condition assessment rating is fair
- Poor: Condition assessment rating is poor
- Not available: no condition assessment available
- Needed: condition assessment is a priority

Analysis

Of the facilities that have been evaluated, many are older facilities that have not been upgraded. Most of Vancouver's facilities have not had condition assessments.

Strengths

Only two facilities are in excellent and five in good condition

Challenges

- Three facilities are in fair and two are in poor condition
- Most of the facilities have not been evaluated, and priorities for condition assessments have not been determined to date

FIGURE 10: INFRASTRU	JCT	URI	E CC	DNC	ITIC	NC
Shoreline Points	Excellent	Good	Fair	Poor	Not available	Needed
Major Dedicated Facility						
Creekside Paddling Centre	Х					
Jericho Sailing Centre*			Х			
Kitsilano Yacht Club					Х	
Vancouver Rowing Club					Х	
Other Major Facility						
Burrard Civic Marina			X			
False Creek Community Centre / Alder Bay Dock*				Χ		
Heather Civic Marina			Х			
Kitsilano Beach					Χ	
Vanier Park Launch Ramp					Х	
Beach						
English Bay Beach					Χ	
Habitat Island					Χ	
Jericho Beach					Χ	
Locarno Beach					Χ	
Second Beach					Χ	
Spanish Banks					Χ	
Sunset Beach					Χ	
Third Beach					Χ	

FIGURE 10: INFRASTRU	JCT	URI	E CC	DNE	ITIO	NC
Shoreline Points	Excellent	Good	Fair	Poor	Not available	Needed
Ferry Dock						
Aquatic Centre Ferry Dock*				Χ		
David Lam Park Ferry Dock		Х				
Granville Island Ferry Dock 1		Х				
Granville Island Ferry Dock 2		Х				
Hornby Street Ferry Dock				Х		
Maritime Museum Ferry Dock				Х		
Plaza of Nations Ferry Dock				Х		
Spyglass Ferry Dock				Χ		
Stamp's Landing Ferry Dock				Х		
The Village Dock	Х					
Yaletown Ferry Dock		Χ				
Other						
CRAB Park at Portside						Χ
Ecomarine Granville Island		Х				
Harbour Green Park*						Χ
Quayside Marina						Χ
	V	100	1:00+		andit	

X = indicates condition*update or renewal is planned for this shoreline point

INFRASTRUCTURE TO THE SHORELINE POINTS

Access to the shoreline points influences who can use the facilities. Figure 11 shows the infrastructure that supports access to the sites. The following forms of access were considered if within 400 m walk from the shoreline point:

- Water taxi: aqua ferry within
- Parking lot: public parking
- Bike parking
- Transit: transit stop
- Seawall
- Taxi stand: close to a known taxi stand or a busy part of the city with multiple taxis

Analysis

Users of non-motorized watercraft either have to transport their craft for launching (which requires parking near the launch point), or they need access to storage or rentals of watercraft at the site and a suitable mode of transportation for traveling there.

Strengths

 Many of the sites have parking nearby and many are along the seawall

Challenges

- Fourteen of the sites are not within easy access of transit
- Creekside Community Centre has limited parking nearby and few spaces for accessible parking
- Cyclists along the seawall can be a hazard for those using the Creekside Paddling Centre

FIGURE 11: ACCESS TO SHORELINE POINTS							
Shoreline Points	Water taxi	Parking lot	Bike Parking	Transit	Seawall	Taxi Stand	
Major Dedicated Facility							
Creekside Paddling Centre	Х	Х	Х	Х	Х	Х	
Jericho Sailing Centre		Χ	X		Χ		
Kitsilano Yacht Club			Χ	Χ	Χ		
Vancouver Rowing Club		Χ	Χ	Χ	Χ		
Other Major Facility							
Burrard Civic Marina		Χ	Χ		Χ		
False Creek Community Centre / Alder Bay Dock	Х	Χ	Χ	Χ	Χ	Χ	
Heather Civic Marina	Х	Х	Х	Х	Х	Χ	
Kitsilano Beach		Χ	Χ	Χ	Χ		
Vanier Park Launch Ramp		Χ	Χ		Χ		
Beach							
English Bay Beach		Χ	Χ	Χ	Χ	Χ	
Habitat Island			Χ	Χ	Χ		
Jericho Beach		Χ	Χ		Χ		
Locarno Beach		Χ	Χ		Χ		
Second Beach		Χ	Х		Χ		
Spanish Banks		Χ	Χ		Χ		
Sunset Beach		Χ	Χ	Χ	Χ	Χ	
Third Beach		Χ	Χ		Х		

FIGURE 11: ACCESS TO	SHO	ORE	LIN	E P	OIN.	ΓS
Shoreline Points	Water taxi	Parking lot	Bike Parking	Transit	Seawall	Taxi Stand
Ferry Dock						
Aquatic Centre Ferry Dock		Х	Х	Х	Х	Х
David Lam Park Ferry Dock		Х	Х	Х	Х	Х
Granville Island Ferry Dock 1	Х	Х	Х			Х
Granville Island Ferry Dock 2	Х	Х	Х			Х
Hornby Street Ferry Dock		Х	Χ	Χ	Х	Х
Maritime Museum Ferry Dock		Х	Х		Х	
Plaza of Nations Ferry Dock		Х	Х	Х	Χ	Χ
Spyglass Ferry Dock		Х	Χ		Х	
Stamp's Landing Ferry Dock	Х	Х	Х	Х	Χ	Χ
The Village Dock	Х	Х	Χ	Χ	Х	Х
Yaletown Ferry Dock		Χ	Χ	Χ	Х	Х
Other						
CRAB Park at Portside		Х	Х		Х	
Ecomarine Granville Island	Х	Χ	Χ			Χ
Harbour Green Park			Χ	Χ	Χ	Χ
Quayside Marina		Х	Χ	Χ	Χ	Χ
	>	< = i	ndic	ates	acc	ess



USER GROUPS, USES AND PROGRAMS

Many organized groups and members of the public engage in non-motorized watercraft activities. Figure 12 lists user groups who self-reported their number of users and visits per season, where available.

Figure 13 shows the uses and programs that take place at each of the shoreline points.

Analysis

The following is additional information on tying-up of watercraft:

- Aquatic Centre Ferry Dock existing float grounds at low tide and can't be used for launching; replaced float will have launching capacity and temporary mooring space for dinghies
- Most of the other ferry docks allow free shortterm space where dinghies can tie up (as long as they leave space for the ferries), with the following exceptions:
 - Granville Island Dock1 near Bridges not enough space available, not a launch site
 - Granville Island Dock2 near market small craft only due to congestion
 - Quayside Marina kayaks only
 - Not allowed Hornby Street Ferry Dock, Maritime Museum Ferry Dock

FIGURE 12: USER GROUPS										
User Groups	Base of Operations	# of users	Visits/season							
BC Marine Trails Network	Multiple locations	300	n/a							
BC Mobility Opportunities Society										
Canadian International Dragon Boat Festival Society	Creekside Paddling Centre	112	284							
Dragon Boat Society	Creekside Paddling Centre	n/a	n/a							
Ecomarine Paddlesport Centres	Jericho Sailing Centre / Granville Island	n/a	12,500							
False Creek Rowing Club	Burrard Civic Marina / Vanier Park	285	1,500							
Kitsilano Yacht Club	Kitsilano Yacht Club	250	n/a							
Vancouver Ocean Sports	Burrard Civic Marina / Vanier Park	150	n/a							
	Information for this table was self-reported by the individual user groups.									

Strengths

- Good relationships among paddling community groups, and between paddling groups and ferry operators
- Programs are available at all levels, including safety awareness

Challenges

- Membership is required for use of the facilities at Creekside Paddling Centre, Jericho Sailing Centre, Kitsilano Yacht Club, Vancouver Rowing Club and Burrard Civic Marina
- Operators that rely on leases are limited in their ability to improve and expand amenities and programs
- Although beaches are listed as available for launching, there are no specified locations identified for this, which can cause conflicts with swimmers and other beach users
- Although ferry docks are listed as available for launching, the availability of parking or storage nearby can make this challenging
- Habitat Island has no facilities and therefore has minimal use



FIGURE 13: USES AND PROC	GRAM	S				
Shoreline Points	Launching watercraft	Tying-up watercraft	Meetings	Social gatherings / eating	Watercraft rentals	Teaching / training
Major Dedicated Facility						
Creekside Paddling Centre	Χ	Χ	Χ		Χ	Χ
Jericho Sailing Centre	Χ	Χ	Χ	Х	Χ	Χ
Kitsilano Yacht Club	Χ	Χ	Χ	Х	Х	Х
Vancouver Rowing Club	Χ	Х	Χ	Х	Х	
Other Major Facility						
Burrard Civic Marina	Χ	Х				
False Creek Community Centre / Alder Bay Dock	Х	Х	Х	Х	Х	Х
Heather Civic Marina	Χ	Х	Χ	Х		
Kitsilano Beach	Χ			Х	Х	
Vanier Park Launch Ramp	Χ					
Beach						
English Bay Beach	Χ			Х	Х	
Habitat Island	Χ					
Jericho Beach	Χ			Х		
Locarno Beach	Χ			Х		

FIGURE 13: USES AND PROGRAMS									
Shoreline Points	Launching watercraft	Tying-up watercraft	Meetings	Social gatherings / eating	Watercraft rentals	Teaching / training			
Second Beach	Х			Х					
Spanish Banks	Х			Χ					
Sunset Beach	Х			Χ					
Third Beach	Х			Х					
Ferry Dock									
Aquatic Centre Ferry Dock	Х	Χ							
David Lam Park Ferry Dock	Х	Χ							
Granville Island Ferry Dock 1									
Granville Island Ferry Dock 2	Х	Х							
Hornby Street Ferry Dock	Х								
Maritime Museum Ferry Dock	Х								
Plaza of Nations Ferry Dock	Х	Χ							
Spyglass Ferry Dock	Х	Χ							
Stamp's Landing Ferry Dock	Х	Х							
The Village Dock	Х	Х							
Yaletown Ferry Dock	Х								
Other									
CRAB Park at Portside	Х								
Ecomarine Granville Island	Х								
Harbour Green Park	Х								
Quayside Marina	Х								
			$\zeta = ind$	icates uses	s or pro	arams			

X = indicates uses or programs.Launching of watercraft is defined as the ability to carry a watercraft down a ramp or a boat launch.



BIOPHYSICAL CONDITIONS

Figure 14 identifies the degree of shelter of the shoreline points related to wind, waves and current. It also identifies the sensitivity of each site to sea level rise.

Degree of Shelter

According to the World Association for Waterborne Transport Infrastructure (PIANC) design guidelines, differentiating among the various exposure levels (beyond exposed vs sheltered) requires a wave analysis.

Sensitivity to Sea Level Rise

Sensitivity is based on an a 0.5-metre (year 2050) and a 1-metre (year 2100) rise.

Analysis

The shoreline points offer a variety of exposure levels, which is good for non-motorized watercraft activities, as wind-related uses and those traveling larger distances seek more exposed areas, and paddlers and beginners prefer more sheltered waters.

Strengths

- Locations in False Creek and Coal Harbour are generally sheltered
- Alder Bay is the most sheltered location and is therefore suitable for beginners
- Challenges
 Sites in English Bay are generally exposed

FIGURE 14: BIOPHYSICAL CO	ONE	ITIC	ONS	S	
Shoreline Points	Degree of	Shelter	Sensitivity	Sensitivity to Rise	
	Exposed	Sheltered	0.5 metre	1 metre	
Major Dedicated Facility					
Creekside Paddling Centre		Χ	L	L	
Jericho Sailing Centre	Χ		М	Н	
Kitsilano Yacht Club	Χ		L	L	
Vancouver Rowing Club		Χ	L	L	
Other Major Facility					
Burrard Civic Marina		Χ	L	L	
False Creek Community Centre / Alder Bay Dock		Х	L	L	
Heather Civic Marina		Х	L	L	
Kitsilano Beach	Х		М	Н	
Vanier Park Launch Ramp	Х		L	L	
Beach					
English Bay Beach	Х		L	М	
Habitat Island		Χ	L	М	
Jericho Beach	Х		М	Н	
Locarno Beach	Х		М	Н	
Second Beach	Х		L	М	
Spanish Banks	Х		М	Н	
Sunset Beach	Х		L	М	
Third Beach	Х		L	L	

FIGURE 14: BIOPHYSICAL CONDITIONS								
Shoreline Points		Shelter	Sensitivity	to Rise				
Shoreline Politis	Exposed	Sheltered	0.5 metre	1 metre				
Ferry Dock								
Aquatic Centre Ferry Dock		Χ	L	L				
David Lam Park Ferry Dock		Χ	L	L				
Granville Island Ferry Dock 1		Χ	L	L				
Granville Island Ferry Dock 2		Χ	L	L				
Hornby Street Ferry Dock		Χ	L	L				
Maritime Museum Ferry Dock		Χ	L	L				
Plaza of Nations Ferry Dock		Χ	L	L				
Spyglass Ferry Dock		Χ	L	L				
Stamp's Landing Ferry Dock		Χ	L	L				
The Village Dock		Χ	L	L				
Yaletown Ferry Dock		Χ	L	L				
Other								
CRAB Park at Portside		Χ	L	L				
Ecomarine Granville Island		Χ	L	L				
Harbour Green Park		Χ	L	L				
Quayside Marina		Χ	L	L				
X = indicates biophysical co	nditi	on; L	_ = I	ow,				

$$\label{eq:X} \begin{split} X = & \text{ indicates biophysical condition; L = low,} \\ & \text{includes docks as they rise and fall, and areas } 3\text{m or} \\ & \text{higher above risen sea level;} \end{split}$$

M = moderate, areas 2-3m above risen sea level; H = high, areas within 2m above risen sea level.



OWNERSHIP AND MANAGEMENT RESPONSIBILITY

The shoreline sites fall under varying ownership and responsibility, as shown in Figure 15.

Analysis

The jurisdiction section of this report addresses many of the factors related to the variety of responsibilities related to ownership and management.

Strengths

 Vancouver has many publicly-owned facilities that are available to all

Challenges

 Many of the larger facilities with a wider range of services are privately operated

FIGURE 15: OWNERSHIP AND MANAGEMENT									
	С)wne	er		_	agement onsibility			
Shoreline Points	City	Private	Other	City	Park Board	Private	Other		
Major Dedicated Facil	ity								
Creekside Paddling Centre	Х				Χ				
Jericho Sailing Centre		Χ				Χ			
Kitsilano Yacht Club		Χ				Χ			
Vancouver Rowing Club		X				X			

FIGURE 15: OWNERSHIP AND MANAGEMENT									
	С)wne	er		_	ement sibility			
Shoreline Points	City	Private	Other	City	Park Board	Private	Other		
Other Major Facility									
Burrard Civic Marina	Х			Χ					
False Creek Community Centre / Alder Bay Dock	X				X				
Heather Civic Marina	Х			Х					
Kitsilano Beach	Х				Χ				
Vanier Park Launch Ramp	Х			Х					
Beach									
English Bay Beach	Х				Χ				
Habitat Island	Х				Χ				
Jericho Beach	Х				Χ				
Locarno Beach	Х				Χ				
Second Beach	Х				Χ				
Spanish Banks	Х				Χ				
Sunset Beach	Х				Χ				
Third Beach	Χ				Χ				
Ferry Dock									
Aquatic Centre Ferry Dock	Х						Χ		
David Lam Park Ferry Dock	Х			Х					

FIGURE 15: OWNERS	SHIF	P AN	ID N	IAN	4GE	ME	NT
	С)wne	er	Manageme Responsibil			
Shoreline Points	City	Private	Other	City	Park Board	Private	Other
Granville Island Ferry Dock 1	Х			Χ			
Granville Island Ferry Dock 2	Х			Х			
Hornby Street Ferry Dock			Х				Х
Maritime Museum Ferry Dock	Х						Х
Plaza of Nations Ferry Dock		Х				Х	
Spyglass Ferry Dock	Х			Χ			
Stamp's Landing Ferry Dock	Х			Х			
The Village Dock	Х			Х			
Yaletown Ferry Dock	Х			Χ			
Other							
CRAB Park at Portside	Х				Χ		
Ecomarine Granville Island		Х				Χ	
Harbour Green Park	Х			Χ			
Quayside Marina		Х				Χ	
X = indicate	es ov	vner	ship	or m	ana	gem	ent

X = indicates ownership or management responsibility



NON-MOTORIZED WATERCRAFT USES

There are certain areas where specific non-motorized watercraft activities occur, even though they can all theoretically take place anywhere. The key use locations are indicated in Figure 16, based on the uses listed in the first round of public engagement and additional analysis.

Analysis

Vancouver's waters offer opportunities for many types of non-motorized watercraft activities.

Strengths

- Vancouver has the advantage of having large, more exposed locations for wind-powered uses and those needing larger areas, as well as the protected waters of False Creek for uses and users needing calmer water
- There are opportunities in False Creek for more amenities and designated areas for nonmotorized watercraft
- There are opportunities for non-motorized watercraft rentals in False Creek where waters are more protected than in English Bay or near Granville Island

Challenges

- There are no areas designated for non-motorized watercraft uses
- SUPs and small craft are rented to many novices at Granville Island, but it is dangerous for them under the Granville Bridge because of strong currents and congestions of watercraft

- Some user groups are concerned about the inability to travel along the north side of Stanley Park
- There is no designated space for non-motorized watercraft launching on the north side of English Bay or at other beaches
- Coal Harbour has suitable waters for use and Vancouver Rowing Club uses the area, but there is no designated area for non-motorized watercraft

FIGURE 16: NON-MOTORIZED WATERCRAFT USES											
Shoreline Units	Canoeing	Dragon Boating	Kayaking	Rowing	Outrigger	SUP	Surf skiing	Wind surfing	Kite surfing / boarding	Small craft sailing	Water bicycling
Outer Basin of Burrard Inlet											
Spanish Banks (near UBC)	Χ		Χ		Χ	Χ	Χ	Χ	Χ	Χ	
Spanish Banks (near Jericho Park)	Х		Χ		Х	Χ	Х		Χ	Χ	
Point Grey Road	Х		Х		Х	Χ	Х	Χ		Χ	
False Creek											
Granville Island	Х	Χ	Х	Х	Х	Χ					Χ
False Creek Central	Х	Χ	Х	Х	Х	Χ					Χ
False Creek East	Х	Х	Х	Х	Х	Х					
Downtown Vancouver Shoreline											
Kitsilano Point / English Bay Beaches					Х		Х				
Stanley Park					Х		Х				
Coal Harbour	-		•		-	•	-				•
Coal Harbour				Х							
X = indicates non-motorized watercraft uses											

OTHER USES

Other uses are important, as they can be complementary with – or pose a challenge to – non-motorized watercraft activities. Figure 17 lists the locations where other uses are a major factor to consider.

Analysis

Vancouver offers a wide range of activities on the water, including transportation, recreation, and commercial and industrial uses. In managing the various uses, economic viability and safety are key considerations.

Strengths

 Alder Bay has a significant opportunity for designated space for non-motorized craft due to the lack of boat mooring

Challenges

- Mooring in False Creek, which has been increasing steadily over the years, is a major challenge for non-motorized watercraft uses
- Waters around the commercial vessels at anchor in Burrard Inlet are technically off-limits to recreational vessels due to safety setbacks
- The most congested locations in False Creek are under the Burrard Bridge and north of Granville Island, both locations where marinas occupy significant amounts of space
- There are few opportunities for the public to gain access to the water in False Creek

FIGURE 17: OTHER USES						
Shoreline Units	Swimming	Walking/biking on seawall	Recreational motor boating	Commercial boats, planes, ships	Boat mooring	Marina
English Bay						
Spanish Banks (near UBC)	X	Х	X			
Spanish Banks (near Jericho Park)	X	Х	Х		Х	Х
Point Grey Road	X	Х	Х			
False Creek	•					
Granville Island		Х	Х			Х
False Creek Central		Х	Х			Х
False Creek East		Х	Х			
Downtown Vancouver Shoreline	,					
Kitsilano Point / English Bay Beaches			Х			
Stanley Park	X	Х	Х	Х	Х	
Coal Harbour						
Coal Harbour		Х	Х	Х	Χ	
	•		X = in	dicates oth	er u	ses



OTHER CONSIDERATIONS

Various other considerations affect the opportunities and challenges related to non-motorized watercraft activities. Other conditions are indicated in Figure 18, including the following:

 Degree of shelter in water (from wind, waves and current), identified as sheltered or exposed (this rating is for areas, whereas previous rating was for points)

- Use of primary and secondary land uses, based on zoning
- Availability of food services or stores nearby
- Relative experience of nature along the shoreline mapped as urban, combination of urban/natural, and natural

Analysis

Vancouver's shoreline areas offer a wide variety of experiences, ranging from a fairly natural experience to a completely urban setting.

Strengths

 There are opportunities for non-motorized watercraft rentals in False Creek, where waters are more protected than in English Bay or near Granville Island

Challenges

 SUPs and small craft are rented to many novices at Granville Island but it is dangerous for them under the Granville Bridge because of strong currents and congestion of watercraft

FIGURE 18: OTHER CONSIDERATION	ONS						
Shoreline Units	Degree of shelter in water Primary land use		Secondary land use		Primary land use land use land use Food Services		Experience of nature on shoreline
Outer Basin of Burrard Inlet	•		•				
Spanish Banks (near UBC)	Exposed	Park	Single-family residential	X	Natural		
Spanish Banks (near Jericho Park)	Exposed	Park	Single-family residential	X	Urban / Natural		
Point Grey Road	Exposed	Park	Multi-family residential	X	Urban		
False Creek							
Granville Island	Sheltered	Comprehensive Development		X	Urban		
False Creek Central	Sheltered	Comprehensive Development		Х	Urban		
False Creek East	Sheltered		Industrial / Park	X	Urban		
Downtown Vancouver Shoreline							
Kitsilano Point / English Bay Beaches	Exposed	Park	Multi-family residential	X	Urban		
Stanley Park	Sheltered	Park			Natural		
Burrard Inlet							
Coal Harbour	Sheltered		Comprehensive Development	Х	Urban / Natural		
				X = indi	cates other consideration		

LESSONS AND PROGRAMMING

City of Vancouver community facilities host various lessons and programming involving non-motorized watercraft activities. Open to the public, the formats vary and include introductory workshops, day camps, private lessons, drop-in sessions and special events. Data from the city, summarized in Figure 19, shows the number and location of registrations over a 3-year period from August 2015 to August 2018 for select non-motorized watercraft activities.

Analysis

Vancouver offers a range of lessons and programming for non-motorized watercraft activities. The most popular activities are dragon boating and kayaking, which represent over three-quarters of registrations. There is also significant participation in paddling activities, most of which occurs at the Creekside Community Recreation Centre.

Kayaking is offered at the most locations.

According to recreation data from the Park

Board, there were 62 wait list registrations for
kayaking at various facilities that did not result in
enrollment, indicating that there may be potential
to expand this programming in the future.

Programming is geared towards a range of participant demographics. Approximately 50% of activities are for children, pre-teens or youth, 20% are for adults or seniors, and the remaining 30% are for participants of all ages.

Programs at pools complement the programs held in waterways. The indoor programs help to build skills and self-confidence, enabling some participants to continue their pursuit of watercraft recreation in open waters.

FIGURE 19: REGISTRATIONS IN CITY NON-MOTORIZED RECREATION PROGRAMS FROM AUGUST 2015 TO AUGUST 2018

Location	Dragon Boating	Kayaking	Paddling	Canoeing	Paddle boarding	Sailing
Open Water						
Creekside Community Recreation Centre	127	11	259	-	-	-
False Creek Community Centre	-	42	-	-	-	-
Jericho Park	-	4	-	-	-	-
Kitsilano Community Centre	-	7	-	-	7	2
Indoor						
Britannia Pool	48	-	-	-	-	1
Hastings Community Pool	-	39	-	-	-	1
Hillcrest Community Centre	-	42	-	-	-	-
Kensington Community Centre	31	-	25	-	-	-
Strathcona Community Centre	73	-	-	-	-	-
Unspecified / Other	436	320	9	51	4	-
TOTAL	667	507	293	51	11	2

Strengths

- Indoor and outdoor lessons and programming are available
- Programming is geared toward a variety of agelevels

Challenges

 There are waitlists not resulting in enrollment for kayak lessons and programming



GAP ANALYSIS

Through the documentation and inventory of the current services, a series of gaps have been identified. The following highlights the gaps discovered:

GAP ANALYSIS

INFRASTRUCTURE GAPS

- The majority of the shoreline facilities are not universally accessible.
- Few of the shoreline points offer multi-purpose amenities with opportunities for launching of watercraft, seating, social gathering areas, food services, and support infrastructure.
- There is insufficient watercraft storage to meet the demand, especially in the summer.
- There is demand for more and better facilities for paddling groups at Burrard Civic Marina and in other locations (to be determined).
- Creekside Community Centre is closed holiday Mondays, leaving no public washrooms accessible during those times.
- There is nowhere for the public to launch nonmotorized watercraft in Coal Harbour.
- Harbour Green Park Dock lacks amenities.
- Vancouver Rowing Club and Kitsilano Yacht Club operate differently than Park Board facilities.
- Most of the facilities have limited social spaces or capacity to host events.

INFRASTRUCTURE CONDITION GAPS

- Five facilities require upgrades—three are in fair condition, two are in poor condition (the two poor condition ferry docks are in the process of being upgraded).
- Most of the facilities have not been evaluated, and priorities for condition assessments have not been determined.

ACCESS TO SHORELINE POINTS GAPS

- Fourteen of the sites are not within easy access of transit.
- Creekside Community Centre has limited parking nearby and few spaces for accessible parking.
- Cyclists along the seawall can be a hazard for those using the Creekside Paddling Centre.

USES AND PROGRAMS GAPS

- There are few locations where the public can launch non-motorized watercraft and use support facilities without having a membership.
- Operators that rely on leases are limited in their ability to improve and expand amenities and programs.

- There are no designated locations identified for launching non-motorized watercraft at beaches, which can cause conflicts with swimmers and other beach users.
- Although ferry docks are listed as available for launching, the limited dock size, frequency of the ferry and lack of parking or storage nearby can make this challenging.

OTHER USES GAPS

- There is a shortage of space available in False Creek for non-motorized watercraft activities.
- There are few opportunities for the public to gain access to the water in False Creek.

OTHER CONSIDERATIONS GAPS

 There is nowhere with safe, sheltered water where SUPs and small craft are rented.

LESSONS AND PROGRAMMING GAPS

• There are waitlists not resulting in enrollment for kayak lessons and programming.

See On Water, Vancouver's Non-Motorized Watercraft Recreation Strategy for recommended Directions, Strategies and Actions to address identified gaps.





Overview

An analysis of current jurisdictional boundaries and roles is necessary to understand the current regulations of Vancouver's waters. This section provides a review of the mandate, legislation and jurisdiction of the organizations involved in regulating waterways in Vancouver. See Appendix D for additional detailed maps.

FOUR LEVELS OF JURISDICTION

With four levels of jurisdiction over Vancouver's waters (federal, provincial, municipal, and other) – each with multiple organizations involved – the jurisdictions within the study area are complex and have resulted in challenges with establishing and enforcing regulations within the shoreline units.

Understanding the various organizations involved – along with the roles played by each – identifies current conflicts and gaps in jurisdiction, authority and regulations.

Vancouver's waterways are complex with many authorities and regulatory bodies managing our waters each authority having different, and often overlapping, responsibilities. See the following page for a chart of the four levels of jurisdiction, as well as the overlapping responsibilities over our waters.

The following pages provides an overview of each authority and regulatory body, and their primary mandate, applicable legislation, and their application to Vancouver's waters.



FOUR LEVELS OF JURISDICTION

Federal

- Vancouver Fraser Port Authority
 (VFPA) / Port of Vancouver
- Fisheries and Oceans Canada
- Canadian Coast Guard
- Transport Canada
- Environment and Climate Change Canada

Provincial

- Ministry of Forests, Lands,
 Natural Resource Operations &
 Rural Development
- Ministry of Environment and Climate Change Strategy

Municipal

- City of Vancouver
- Vancouver Police Department (VPD)
- Vancouver Board of Parks and Recreation (Park Board)
- Metro Vancouver

Other

- Burrard Inlet Environmental
 Action Program and Fraser River
 Estuary Management Program
 (information only)
- Landowners fee simple
- Landowners industrial/port
- Public

JURISDICTION AND RESPONSIBILITY Park **Transport** Port of BC Fisheries and City of Vancouver Canada **FLNRO Oceans Canada** Board Vancouver Vancouver Police Dept. Moorage + anchoring Access points + launching Ecology / wildlife Water quality Abandoned boats Permits for events Marine structures Enforcement of safety regulations BC FLNRO: BC Ministry of Forests, Lands, Natural Resources Operations & Has primary responsibility Shares some responsibility A stakeholder, but no responsibility Rural Development

The governance model explained in the chart above does not preclude Indigenous rights and title to water resources. Moving forward, decision making about management of our shared waterways must include consultation and collaboration with local First Nations.



Federal

The Federal Government has jurisdiction over offshore waters (from the low water mark out to 12 nautical miles offshore) and the territorial seabed.

TRANSPORT CANADA

Mandate

- A safe and secure transportation system provides Canada with reliable and efficient movement of goods and people across the country and around the world. In an environmentally responsible way, it meets the challenges posed by topography and geography, linking communities and reducing the effects of the distance that separates people. These vital roles reflect transportation's interdependent relationship with all sectors of the economy and society.
- A transportation system in Canada that is recognized worldwide as safe and secure, efficient and environmentally responsible
- Common Law, Constitution Act (Federal Responsibility of Navigation & Shipping), CSA and VORR

"First, it is important to recognize the common law right of navigation in Canada. This means that a vessel can navigate anywhere in Canada when it's safe to do so, unless specifically prohibited by statute or regulations. The Minister of Transport is responsible for the administration the Canada Shipping Act, 2001 which is made to govern marine shipping and navigation. In addition, Sections 136 and 207 of the Canada

Shipping Act provide the ability for the Governor in Council, on the recommendation of the Minister of Transport, to make regulations to restrict navigation in order to protect the public interest and the environment. Vessel Operation Restriction Regulations (VORR) and its schedules outline restrictions for vessels for specific bodies of water."



Legislation

Canada Shipping Act 2001 (CSA)
http://www.tc.gc.ca/eng/acts-regulations/acts-2001c26.htm

Regulations and Orders Persuant to the Act:

Collision Regulations (C.R.C., c.1417

- Competency of Operators of Pleasure Craft Regulations (SOR/99-53)
- Small Vessel Regulations (SOR/2010-91)
- Vessel Operation Restriction Regulations (SOR/2008-120)
- Vessel Pollution and Dangerous Chemicals Regulations (SOR/2012-69)
- The Canadian Navigable Waters Protection Act, 2018 – applies to all waterways http://www.tc.gc.ca/eng/mediaroom/canadian-navigable-waters-act.html

The Canadian Navigable Waters Act restores lost protections for the public right to navigate on all navigable waters. Recreational boaters and Indigenous peoples will continue to navigate Canada's waterways safely.

 Navigable Waters Protection Act <u>http://www.tc.gc.ca/eng/programs-675.html</u>
 Order Amending Minor Works and Waters (Navigable Waters Protection Act) Order

Application to Vancouver

VORR application is required for any project or designation below high water that could interfere with vessel traffic, can take a very long time to process, likely a minimum of two years, often up to 10 years, major consultation process is required with all stakeholders and governments, including First Nations; some projects can be designated Minor Works, which allows for a faster process



Application to Vancouver (cont'd)

- The introduction of the List of Scheduled Waters (also referred to as the schedule) is one of the most significant changes in the 2012 amendments; the NPP refers to "scheduled" and "non-scheduled" navigable waters to indicate waterways that are or are not listed on the schedule to the Act; the Pacific Ocean (including False Creek, English Bay and Vancouver Harbour) are scheduled waters
- Navigable waters include False Creek, English Bay and Vancouver Harbour
- Transport Canada conducts project reviews in relation to navigation); they employ a Professional Reliance approach for most project types, where it is up to the proponent's consultants to determine if permits/authorizations are required
- Prohibits any person from anchoring a vessel within the waters of False Creek without obtaining a permit (regulation is implemented by City of Vancouver- see below)
- Transport Canada Marine Sector Pacific Region may mark, remove or cause to be removed any vessel in the navigation channel that constitutes a significant interference to navigation
- Office of Boating Safety issues permits for events in False Creek (permits are needed from CoV as well) and facilitates communication between event planner and operators; also maintains Events and Practices Schedules, Operators Schedules (False Creek Ferries have to cross the creek every 10 minutes)

In August 2017, the Oceans Protection Plan introduced the Abandoned Boats Program, which provides funding to cover the costs of disposing of abandoned boats at anchor or washed up on shore, education to small-boat owners on how to responsibly manage their end-of-life boats, and research on boat recycling and environmentally responsible boat design. The City of Vancouver is a participant in this program.

www.tc.gc.ca/eng/abandoned-boats-program.

<u>htm</u>

VANCOUVER FRASER PORT AUTHORITY (VFPA) / PORT OF VANCOUVER

Mandate

- Crown corporation established under federal legislation to manage major harbours that are under federal Crown Lands, such as Victoria, Metro Vancouver, Port Alberni, Prince Rupert and Nanaimo Harbours
- The Vancouver Fraser Port Authority is the federal agency responsible for maintaining the safe and efficient movement of marine traffic within the Port of Vancouver. Practices and procedures are updated regularly to reflect international best practices, and current and future operational and safety requirements.
- Committed to facilitating Canada's trade objectives, ensuring goods are moved safely, while protecting the environment and considering local communities
- Port authorities are responsible for overseeing harbour development, and managing their port efficiently and cost-effectively
- Port of Vancouver extends from Roberts Bank and the mouth of the Fraser River up to and including Burrard Inlet; port's jurisdiction covers more than 600 km of shoreline in the region



- Port Information Guide contains information on all aspects of port operations, including the following:
 - Notification, documentation and reporting, which includes dangerous goods, marine mammal critical habitat, and marine events
 - Port navigation, including vessel spacing, vessel operations, entry, departure, anchorage, berthing, movement, and recreational vessels
 - Clearance of ships to enter waters of a port
 - Port safety and security
 - Locations for non-motorized watercraft

Legislation

- Canada Marine Act (1998, c.10)
- Port Authorities Management Regulations (SOR/99-101)
- Port Authorities Operations Regulations (SOR/2000-55)
 Only applies to the Port of Vancouver as Port Authorities

Application to Vancouver

 Burrard Inlet includes "all the foreshore and bed of Burrard Inlet and the area adjacent to the entrance thereto lying east of a line drawn south astronomically from the southwest corer of the Capilano Reserve Number Five (5) to high water mark of Stanley Park"

- Port has a Safe Boating Guide with the following designations:
 - Busy port area no anchoring crabbing, fishing, sailing, rowing, paddling, jet skiing or waterskiing
 - Deep-sea transit route
 - 5 knot speed zones
 - Aircraft operations zone
 - Commercial anchorages not for recreational use.
 - Deep-sea terminal
 - Recreational anchorage areas
- Events with activities on waterways other than False Creek may require a Marine Event Permit from the Vancouver Fraser Port Authority (VFPA)
- Divestiture of False Creek by VFPA in August 2000
- In October 2017, in response to community input, the VFPA amended the vessel traffic safety control zone at First Narrows, increasing recreational boating and fishing access at Stanley Park, including Ferguson Point, Third Beach and Siwash Rock
- Port currently does not have a program for ticketing so they just inform boaters of the regulations; they are working towards enforcement in an update to the Canada Marine Act

FISHERIES AND OCEANS CANADA (DFO)

Mandate

- Has the lead federal role in managing Canada's fisheries and safeguarding its waters, including responsibility for navigation and marine mammal protection
- Supports economic growth in marine and fisheries sectors by supporting exports and advancing safe maritime trade; supports innovation through research in expanding sectors such as aquaculture and biotechnology; contributes to a clean and healthy environment and sustainable aquatic ecosystem through habitat protection, ocean management and ecosystem research
- Authority to prevent entry into Canada, powers of arrest, and search and seizure
- Authority to lead and coordinate marine protected areas
- Establishes location of, and Canada's authority in, the territorial seabed and subsoil of submarine areas
- Regulates foreign fishing vessels' access to, and activities in, Canadian fisheries waters and ports; governs the licensing of foreign vessels to fish in Canada fisheries waters

Legislation

- Oceans Act
- Fisheries Act



- Species at Risk Act
- Coastal Fisheries Protection Act
- Canada Shipping Act (Transport Canada led see below)

Application to Vancouver

- Manages and protects anadromous fish populations and habitats, including shoreline "riparian" habitats
- Conducts project reviews under the Fisheries
 Act (no harm to fish); they employ a Professional
 Reliance approach for most project types,
 where it is up to the proponent's consultants to
 determine if permits/authorizations are required



CANADIAN COAST GUARD

Mandate

- Special Operating Agency within DFO responsible for services and programs that contribute to the safety, security, and accessibility of Canada's waterways
- Owns and operates the federal government's civilian fleet, and provides key maritime services to Canadians
- Mandate includes marine safety, service and environmental protection

Legislation

- Canada Shipping Act
 - Vessel Pollution and Dangerous Chemical Regulations (includes regulations on sewage from boats)

Application to Vancouver

- Canadian Coast Guard has enabling legislation to manage anchoring in False Creek, though a Memorandum of Understanding has delegated this to the City
- Vessels of Concern (e.g., liveaboard, not seaworthy, falling apart) are covered by Canadian Coast Guard/DFO. As part of the Oceans Protection Plan-2016, DFO and Canadian Coast Guard are conducting an inventory on Vessels of Concern followed by a risk assessment.

ENVIRONMENT AND CLIMATE CHANGE CANADA (ECCC)

Mandate

- The federal agency responsible for conserving and protecting all aspects of our environment: land, water, air and wildlife. With respect to project review, Environment Canada's main responsibilities often relate to pollution prevention under the Fisheries Act.
- Monitoring air and water quality and emissions of greenhouse gases
- Water Act provides framework for federal/ provincial cooperation for the development and use of Canada's water resources

Legislation

Canada Water Act

Application to Vancouver

- Monitoring air and water quality and emissions of greenhouse gases
- Pollution prevention



Provincial

MINISTRY OF FORESTS, LANDS, NATURAL RESOURCE OPERATIONS & RURAL DEVELOPMENT (FLNRO)

Mandate

- Responsible for stewardship of Provincial Crown Land and natural resources
- Province does not proactively plan the allocation of tenures on Crown Land but responds to requests by individuals, local governments, and businesses interested in using Crown Land
- The provincial government owns most of the foreshore, as well as the beds of inland seas. Land adjacent to foreshore may be privately owned but in common law the public retains the privilege or "bare license" to access the foreshore. Individuals cannot build on or develop aquatic Crown land, including Crown foreshore, without the Province's authorization – even if they own adjacent property or "upland."
 - Foreshore is the land between the high and low watermarks of streams, rivers, lakes, and the ocean. Aquatic Crown Land is all the land, including the foreshore, from the high water mark out to the limits of provincial jurisdiction. This includes all submerged land between the BC mainland to the east and Vancouver Island and Haida Gwaii to the west, as well as all submerged land within bays on the west coasts of these islands.

- Province can grant a foreshore lease, permit or license of occupation – the leaseholder may be granted permission to restrict public access to the leased area; tenures in the form of a permit or license of occupation do not allow the holders to restrict access
- Authorization of existing or new docks is provided through granting of a tenure (application or general permission); no part of the bed or shore of the body of water below its natural boundary passes or is deemed to have passed to the person acquiring the grant, unless explicitly outlined
- The construction, placement and use of private moorage facilities on Crown Land require authorization from the Ministry of Forests, Lands and Natural Resource Operations; private moorage facilities include docks, boat ways/ ramps or boat lifts that are used for private residential use

Legislation

- Land Act
- Land Titles Act

Application to Vancouver

- Ministry has a marine enforcement unit that reviews trespass and compliance with Land Act dispositions; it applies to all waterways around Vancouver
- Province can allocate a land lease /license or a head lease for partial or full transfer of administrative control of a water area

LAND ACT MANAGEMENT OPTIONS: FALSE CREEK

The following are some options for administration under the *Land Act*, which is administered by the Province of British Columbia.

Crown Land Lease and/or License

A lease or a license could be a first step towards management of False Creek, with a head lease as a potential later phase. The City could apply for a lease / license for areas without previous lease, license, or ownership. Locations are site-specific and exclude existing mooring buoy locations and the Safe Harbour area near Science World. Often feasibility studies or environmental assessments are requested to support the application. The target time for processing an application is approximately 6 months, but typically takes significantly longer.

Local examples: Bowen Island has a License of Occupation for mooring buoy management in Mannion Bay. A zoning bylaw was revised to identify acceptable and unacceptable uses such as restrictions on long-term anchoring and vessels used as floating storage. Gorge Waterway in Victoria is a tidal inlet popular for non-motorized watercraft recreation, and has also been used for long-term anchorage. The City has leases for specific locations, and a license of Occupation for the portion of the waterway not under other leases or licenses.



Head Lease

The intent of a head lease is to shift control from the Province to the City; the City could then provide sub-tenures to other users. Each agreement for a head lease is unique so there is no set application, but a collaborative process to define the specific head lease agreement. Head leases are infrequently granted and often require the applicant to accept financial, professional, or legal burdens. The process is takes several years to complete and involves the following steps:

- Define goals and objectives of head lease
- Review ownership and agreement status of all involved lands
- Consult with First Nations
- Inform and consult with stakeholders
- Confirm obligations of the applicant
- Identify term, survey, revenue, performance standards, environmental schedule, insurance and security, rights to be held back in the public interest, assignment, and termination of the head lease

Local example: The District of West Vancouver has a head lease over the foreshore area extending approximately 300m from the shoreline. This gives the District more control over bylaw enforcement and foreshore encroachments.

Benefits: A head lease could give the City more control over uses of the water area of False Creek including bylaw enforcement and encroachments.

MINISTRY OF ENVIRONMENT & CLIMATE CHANGE STRATEGY

Mandate

- Oceans and Marine Fisheries Division leads provincial strategies and initiatives related to ocean resources and marine fisheries
- The Environmental Protection Division works to prevent pollution, and promote and restore environmental quality
- The Environmental Sustainability and Strategic Policy Division has a mission to maintain and restore the natural diversity of provincial ecosystems, fish, wildlife species and their habitat; to provide fish and wildlife recreation services and opportunities to British Columbians and visitors; to provide overall leadership of provincial government strategies and initiatives related to ocean resources and marine fisheries
- Parks and Protected Areas Branch BC is responsible for the designation, management and conservation of provincial parks and other protected areas; throughout coastal BC there are currently 128 provincially-designated coastal marine parks; most of these are in rural or natural locations - the two closest to the Lower Mainland are Indian Arm and Porteau Cove

Legislation

- Water Sustainability Act (WSA)
- Environmental Assessment Act (EAA)

Application to Vancouver

- WSA includes stronger protection for aquatic ecosystems
- EAA requires review of major projects from an environmental perspective



Municipal

CITY OF VANCOUVER

Mandate

- Authority to plan and regulate land use within City boundaries, which may extend over foreshore and nearshore areas
- Regulate land use through official community plans, zoning, development permits, subdivision authority, building permits and other regulatory bylaws
- Council may provide for widening, deepening, straightening, diverting, or otherwise improving natural and other watercourses, and protecting the same from encroachment and injury
- Due to high E. coli levels in False Creek, the City conducted a study showing "a primary contributor to E. coli contamination in False Creek is sewage dumping from marinas and recreational vessels (e.g. liveaboards not connected to the sewer system, fishing boats, pleasure crafts); the City found many liveaboards and other boaters in False Creek were not using the free pump-out services introduced in 2015 at the civic marinas and were dumping waste into the water

Legislation

- Zoning Bylaw
- Vancouver Charter

Application to Vancouver

- City has a Memorandum of Understanding with Transport Canada to implement mooring regulations in False Creek. Boaters need to get a permit to anchor in False Creek when they are:
 - Anchoring more than eight hours during the day (9:00 am to 11:00 pm) or
 - Anchoring anytime between 11:00 pm and
 9:00 am the following day
 - Permits are available at Heather Civic Marina. They are free of charge. The permit will allow boaters to anchor a maximum of 14 full or partial days of 30 days during high season (April 1 to September 30) and 21 days of 40 days in low season (October 1 to March 31). Boaters may extend their stay in False Creek by moving to a marina after their allowable anchoring time has expired.
- City's Engineering department deals with asset management of public docks, especially those used by ferries, and lease payments, including:
 - Aguatic Centre
 - Hornby Street
 - David Lam Park
 - Stamps Landing
 - Spyglass
 - Science World
 - Creekside (management/repair to some extent)
- City manages but does not own docks at:
 - Quayside privately-owned
 - Plaza of Nations
 - Maritime Museum

When boats are tied up to city or private property, or are abandoned, the boats are removed and kept in a fenced "impound lot" of sorts at Burrard Civic Marina

VANCOUVER POLICE DEPARTMENT (VPD)

Mandate

 Patrol waters off Vancouver, including the Fraser River



Legislation

- Sources of Police Enforcement Authorities under the Canada Shipping Act 2001 http://www.tc.gc.ca/eng/marinesafety/police-enforcement-authorities-4367.html
 - Part 5 Vessel Operation Restriction Regulations (VORR)
 - Part 10 Pleasure Craft, CSA 2001, Sec 2
 - Small Vessel Regulations (as they apply to pleasure craft)
 - Competency of Operators of Pleasure Craft Regulations (COPCR)
 - Vessel Operation Restriction Regulations
- Contraventions Regulations

Application to Vancouver

- VPD can issue a ticket for any violations of the 5-knot speed zones in Coal Harbour and False Creek
- Sailing is not permitted in the False Creek area (area lying east of a line drawn from Kitsilano Point 045° (T) across the mouth of the creek) unless special permission is obtained from Harbour Master
- Tickets for mooring too long are issued under the Federal Contraventions Act;

VANCOUVER PARK BOARD

Mandate

 Provide, preserve, and advocate for parks and recreation services to benefit all people, communities, and the environment

Legislation

Parks Bylaw

Application to Vancouver

- No person shall use any boat, motor-boat, sea sled, water skis, power saw, or other contrivance or thing near any bathing beach that does or may endanger, disturb or otherwise interfere with the free use of the water for bathing and swimming purposes
- No person shall fish from or adjacent to any bathing beach so posted as prohibited, or cast or haul in any net or other fishing contrivance therein or therefrom



Airioin.



Other Jurisdictions

BURRARD INLET ENVIRONMENTAL ACTION PROGRAM AND FRASER RIVER ESTUARY MANAGEMENT PROGRAM (BIEAP / FREMP) (DISMANTLED IN 2013)

Mandate

- Intergovernmental program that coordinated environmental management reviews and decision-making on conservation and development in the estuaries among more than 30 agencies representing federal, provincial and local governments, port authorities and First Nations
- Streamlined the environmental reviews for anyone working on a project that may impact the water or foreshore in the Lower Mainland
- Contacted all the relevant agencies and consolidated their feedback into one coordinated response
- Conducted studies and mapping of environmental resources and shoreline productivity

Application to Vancouver

- The FREMP-BIEAP Habitat Atlas continues to be available to the public through the Community Mapping Network; it includes current habitat information, shoreline colour coding and shoreline videos
- Vancouver Fraser Port Authority conducts project reviews for sites under their jurisdiction

LANDOWNERS - FEE SIMPLE

Mandate

Landowners enjoy "riparian rights" that run
with the upland property; includes the right to
unimpeded access to and from any point along
the natural boundary of their property to deep
water, for navigation purposes

Legislation

"Common Law"

Application to Vancouver

 Structures along any shoreline need to respect private landowner's riparian rights

LANDOWNERS - INDUSTRIAL/PORT

Mandate

 Have rights to conduct business, established mostly through Port regulations

Application to Vancouver

Industrial owners need free access for large vessels and equipment

PUBLIC

- The public enjoys a privilege to use the foreshore and other aquatic lands held by the Crown
- Public has a right to land boats on and embark from foreshore in case of emergency, and the rights of navigation, anchoring, mooring and fishing over lands covered by water

METRO VANCOUVER'S EXPERIENCE THE FRASER

Experience the Fraser by Metro Vancouver is a unique vision to connect communities, parks, natural features, historic and cultural sites and experiences along the Lower Fraser River. The Canyon to Coast Trail and Recreational Blueway are the backbone of the project, connecting Hope to the Salish Sea by means of over 550 kilometers of trail (43% of which is already in place) and via the river itself. The concept plan does not include the North Arm of the Fraser River (Vancouver portion), but the intent is to include that in the long term.



Jurisdiction Analysis

Strengths

The following are aspects of the jurisdictions and regulations that are currently working well:

- VPD regularly patrols the waterfront, conducts a significant amount of education, and issues tickets for mooring too long in False Creek
- Port of Vancouver regularly patrols the waterfront
- Ministry of FLNRO has an enforcement unit
- Port of Vancouver's Safe Boating Guide provides information on some key regulations
- Transport Canada has good communications with user groups and event organizers
- New program aims to remove abandoned boats more expeditiously

Challenges

The following are some current challenges in relation to the current jurisdictions and regulations:

- Anchoring is allowed anywhere, and False
 Creek and the Kitsilano/Jericho Beach area are
 experiencing significant numbers of anchored
 boats; many liveaboards anchor at Kitsilano when
 not under permit in False Creek
- There is a high level of watercraft and boating activity in False Creek, which can lead to conflicts, e.g., conflicts between non-motorized watercraft events and operators on False Creek

- Parks Board has delineated several swimming areas with buoys, but these areas are not recognized by Transport Canada as prohibiting boats (the City or Park Board could apply for gazetted marker buoys)
- Regulations regarding the seawall vary depending on whether it is a park (Parks Board responsibility) or City (engineering responsibility)
- Port of Vancouver Harbour Patrol does no enforcement, informs police of issues
- Vancouver Police Department has minimal authority to enforce regulations
- No jurisdiction has specific responsibility or budget to deal with derelict boats at anchor, and these can pose safety and environmental hazards
- Abandoned Boats Program does not apply to derelict boats if they are not abandoned
- There are few public tie-up facilities for nonmotorized watercraft to access the shoreline
- Unregulated moorage (dinghy tie-ups) to passenger ferry floats is occurring in False Creek

GAP ANALYSIS

Through the analysis of Vancouver's waters jurisdiction, a series of gaps have been identified. The following highlights the gaps discovered:

GAP ANALYSIS

- There are no regulations on anchoring or sewage disposal in the Kitsilano/Jericho Beach area.
- The buoys around swimming areas are not recognized by Transport Canada as prohibiting boats.
- Port of Vancouver Harbour Patrol has no mandate for enforcement.
- Vancouver Police Department has minimal authority to enforce regulations.
- Anchoring is free everywhere per federal regulations, which has led to extensive mooring in False Creek and Kitsilano Beach.
- No jurisdiction previously had responsibility or budget to deal with derelict boats at anchor or washed up on shore, which pose safety and environmental hazards.
- There is no established plan or procedures for allocating space and minimizing conflicts between users in False Creek.
- There is no system in place to identify and address private marinas in False Creek that encroach beyond their designated waterlot.

See On Water, Vancouver's Non-Motorized Watercraft Recreation Strategy for recommended Directions, Strategies and Actions to address identified gaps.

Literature Review



Park Board Meeting: June 10, 2019



The development of *On Water* included review of and guidance from numerous Park Board and City of Vancouver policy and key strategic documents.

Relevant policy documents referenced during the research, analysis, and development of the *On Water Strategy* include:

- Park Board Strategic Framework (Park Board, 2012)
- Sport for Life: Vancouver Sport Strategy (Park Board and City of Vancouver, 2008)
- Greenest City 2020 Action Plan (City of Vancouver, 2011) and Greenest City 2020 Action Plan Part Two: 2015-2020 (City of Vancouver, 2015)
- Transportation 2040 (City of Vancouver, 2012)
- A Healthy City for All: Vancouver's Healthy City Strategy 2014-2025 (Phase I) (City of Vancouver, 2014) and Healthy City Strategy - Four Year Action Plan 2015-2018 (Phase II) (City of Vancouver, 2015)
- Biodiversity Strategy (Park Board, 2016)
- Vancouver Bird Strategy (City of Vancouver, 2015)
- Framework for City of Reconciliation (City of Vancouver, 2014)
- Southeast False Creek Official Development Plan (City of Vancouver, 2007)
- VanPlay: Imagine Parks and Recreation (Park Board, 2018)
- Northeast False Creek Area Plan (City of Vancouver, 2018)

Relevant ongoing processes referenced during the research, analysis, and development of the *On Water Strategy* include:

- VanSplash Aquatics Strategy
- False Creek South neighbourhood planning
- Ongoing changes in marine and on-water regulations
- Initiatives to improve water quality in False Creek
- Vancouver Park Board's Concession Strategy

Other key documents referenced during the research, analysis, and development of the *On Water Strategy* include:

- Blueways Draft Document (Water Opportunities Advisory Council, 1997)
- Non-motorized Boating Services Review False Creek Non-Motorized Boating Facility (McFarland Marceau, 2014)
- Project Definition Report on the False Creek Non-Motorized Boating Facility - Phase 1 (McFarland Marceau, 2014)
- Vancouver Waterfront Inventory (Park Board, 2011)
- Existing marine facility condition assessments
- State of the Waterfront (Georgia Straight Alliance, 2017)
- Vancouver Tourism Master Plan (Tourism Vancouver, 2013)
- Vancouver Economic Action Strategy (Vancouver Economic Commission, 2011)
- Guidelines for Universal Access to New Public Docks in False Creek (City of Vancouver, 2012)

Appendix

Α	Public Engagement Report - Phase 1	87
В	Public Engagement Report - Phase 2	145
С	Public Engagement Report - Phase 3	181
D	Services Inventory and Jurisdiction Mapping	257



Appendix A

Appendix A, B, and C document the public engagement process of *On Water*.

The reporting is divided into three appendices: Phase 1, 2, and 3. Each appendix begins with a summary of the engagement process during the associated phase of *On Water* and follows with the results and a record of the public survey conducted.





PHASE 1 ENGAGEMENT

INTRODUCTION

The Vancouver Park Board is exploring ways to improve non-motorized watercraft opportunities throughout city waters. Non-motorized watercraft activities include any on-water recreation activities that involve small watercraft powered by people and other natural elements.

On Water: Vancouver's Waterway Recreation Strategy will help the Park Board:

- Identify priority areas for developing and managing facilities, infrastructure and programs over the next 10 years, including opportunities for collaborative programming and coordination among service providers
- Identify optimum service levels aligned with facility use and future population growth

- Provide guidance to the Park Board to inform decisions that impact non-motorized watercraft activities, and
- Provide user-friendly resources showing the best place to engage in non-motorized watercraft activities safely.

To develop the *On Water* strategy, the Park Board is undertaking a three-phase engagement process (illustrated below).

This Phase 1 Engagement Summary Report summarizes key input gathered between in 2017 as part of Phase 1 of the *On Water* strategy.

What follows is a summary of what we did and what we heard in Phase 1 – gathered through multiple public engagement methods.



WHAT WE DID SUMMARY

In Phase 1, the Park Board conducted a preliminary survey from June 15 to August 30, 2017 to better understand who participates in Vancouver's non-motorized watercraft activities, what activities they partake in, and popular times and locations for undertaking these activities. Park Board staff promoted the survey online and through posters and signage at key recreation areas and attended four public engagement events.









WHAT WE HEARD SUMMARY

The survey asked respondents to share what they value most about non-motorized watercraft activities in Vancouver, which activities they participate in, when and where they participate, and ideas for improving non-motorized watercraft activities.

The most popular activities listed by respondents included kayaking, paddle boarding, canoeing, dragon boating, and small craft sailing.

Respondents indicated that generally they participate in an organized club or competitive team for dragon boating and outrigger; whereas, other activities like kite surfing, canoeing, paddle boarding, kayaking, wind surfing, surf skiing, sailing, and rowing tend to be more solo or informal group activities.

Respondents noted that they participate in non-motorized watercraft activities on a weekly or monthly basis in the summer, spring, and fall. Generally, participants reported that they are active in later mornings and afternoons during spring, summer, and fall, and evenings during the summer. Participants in more organized and competitive sports tend to be more active year-round and in early morning.

Survey respondents listed False Creek and English Bay as popular launch sites and destinations for their activities.

Respondents indicated that they travel to or launch from many other sites in Greater Vancouver, particularly in North Vancouver and West Vancouver.

Respondents noted that what they value most about Vancouver's waterways is their close proximity, the opportunities for outdoor recreation, and the natural beauty they provide.

The barriers and opportunities for improvement followed a similar theme, focusing on access points, facilities and their amenities, and the quality of the natural environment.

Responses were not substantially different by type of user (past, current, future) or type of activity.

- Top areas of satisfaction included: access points to the water, facilities for washing equipment and showers, equipment storage, and helpful information.
- Top barriers for participation included: fear of conflicting with other users, lack of storage, lack of parking, the cost to participate, and fears about water quality.
- Top ideas for improvement included: improving water quality and the natural marine environment, adding access points and new/upgraded facilities, increasing education, and providing more separation from motorized and anchored boats and ships.

Other comments noted that Vancouver's waterways provide an opportunity to build community and advance reconciliation with Indigenous peoples. Respondents' also noted Vancouver's waterways should be accessible for all. There is also a need to improve enforcement of speeding, unauthorized mooring, and dumping.

* The On Water Strategy and preliminary survey was advertised at community and watercraft facilities advertising a project email and social media channels for anyone to send comments and questions. Motorized boat users have been encouraged to provide input and participate in upcoming engagement phases.

NEXT STEPS

The Park Board will use the findings from the survey, along with technical research findings, to develop preliminary *On Water* recommendations.



PHASE 1 ENGAGEMENT SUMMARY

1 WHAT WE DID	
2 WHAT WE HEARD	
3 NEXT STEPS	33
APPENDIX A: PUBLIC SURVEY PARTICIPATION	34

1 WHAT WE DID

1.1 OVERVIEW

Vancouver benefits from many unique opportunities for onwater recreation. False Creek, Coal Harbour, Jericho and Spanish Banks as well as the other waters and beaches of English Bay are spectacular on water playgrounds thanks to scenic vistas of Stanley Park, the skyline and mountains beyond.

The Vancouver Board of Parks and Recreation (Park Board) and the City of Vancouver have long provided non-motorized watercraft access for both local and regional residents. Over time levels of investment have varied in facility maintenance and partnerships without a larger strategic vision. This has resulted in varying levels of facility quality, public access, and engagement with stakeholders.

The Park Board is using *On Water: Vancouver's Waterway Recreation Strategy* to better understand and enhance the public's use of and access to non-motorized water recreation opportunities. The Park Board will use a research and data informed process as well as comprehensive public engagement to provide clarity on existing use, needs and opportunities to guide future planning relating to non-motorized recreation, existing facilities and emerging waterfront opportunities.

Initially, the Park Board has performed outreach for a preliminary survey and will undertake two additional phases of engagement.

This report summarizes the activities and results from this preliminary engagement and survey.

1.2 ENGAGEMENT PROCESS

The Vancouver Park Board conducted a preliminary survey over summer 2017 to gauge the current user profile of Vancouver's non-motorized watercraft community, frequency and distribution of existing use, challenges, opportunities, and priorities for improvement and future planning. The survey was live from June 15 until August 30. Staff attended MEC Paddlefest at Jericho Beach, three days of the International Dragon Boat Festival east of False Creek, and two Canada 150+ Reconciliation events, including the Gathering of the Canoes event at Vanier Park and the Drum is Calling Festival at Larwill Park, to engage the public on the upcoming strategy and promote the survey.

A project webpage was set up at <u>vancouver.ca/onwater</u> with a link to the online survey, available in English and Chinese. English and Chinese *On Water* posters advertising the survey were hung at all 26 Community Centres, 7 neighbourhood houses, 22 libraries, Heather and Burrard Civic Marinas, the Jericho Sailing Centre and the Boating Welcoming Centre. Four large format chloroplast signs were hung at Jericho Sailing Centre and Burrard Civic Marina. SUCCESS and MOSAIC assisted in outreach with the Chinese community. An *On Water* social media campaign, including Facebook advertisements, ran throughout the time the survey was open. An Instagram photo competition asked participants to post photos of themselves on water using <u>#vanonwater</u>. The submissions were featured with a live feed set up on the project webpage.

2 WHAT WE HEARD

2.1 PUBLIC SURVEY

From June 15 to August 30, 2017, a public survey gathered input from 1,246 people. This section summarizes what we heard. The survey is included in Appendix A.3.

ON WATER VALUES

The survey opened with an open-ended question, "What do you value and enjoy about Vancouver's waterways?" We received 1153 responses, that came under three themes:

- 1. Access (517 comments)
- 2. Recreational opportunities (458 comments)
- 3. Scenery and landscape (367 comments)

1. ACCESS

Nearly half of the comments indicated that respondents value *access (517 comments)* to multiple waterways within the city. Many respondents reported that they value being able to get to or on the water easily, with a variety of waterways being located a short distance from their home and can be accessed by foot, bike, public transit or a short drive. Example responses included:

- "The vast expanse of publicly accessible waterfront which, for the most part, allows for uninterrupted walking and cycling by the water."
- "Their location. They are right in the heart of our city."

- "I value the opportunity to be out in the open air, close to nature, yet close to home. Our waterways lend themselves beautifully to lots and lots of healthy team activities."
- "That they are abundant, pristine and mostly easily accessible. That's certainly the case for the downtown core, Stanley Park and western beaches."

2. RECREATIONAL OPPORTUNITIES

Comments also reflected the value they place on the *recreational* opportunities (458 comments) that come with living in a city with abundant waterways. Within the theme of recreation, many respondents specifically mentioned placing value on being able participate in a *non-motorized recreation* (236 comments) activity such as kayaking, windsurfing, paddle boarding, sailing, or dragon boating. Many comments indicated that *swimming* (78 comments) is a valued recreation activity, while some comments referred to the value of Vancouver's waterways to get *exercise* or participate in sport (41 comments).

Other water based recreation activities that respondents mentioned include walking the seawall or beaches (18 comments), motorized boating (4 comments), or simply using the waterways for unspecified recreation (81 comments). Example responses included:

- "I enjoy the recreation opportunities in English Bay and False Creek, including kayaking, canoeing and stand up paddle boarding. They're great forms of exercise, socializing, and a way to appreciate the beautiful skyline from a different vantage point."
- "I like that we are able to get on the water to some extent via renting kayaks, canoes, etc. I also value the fact that the waterway can be a gateway for young people to get into water sports (e.g. OC, Dragon boat, etc.) without going out of their way to find a place where they can do these activities."

3. SCENERY AND LANDSCAPE

Scenery and landscape (367 comments) also emerged as something that many respondents place high value on, remarking on the beauty and the views of the city that the waterways offer, as well as the opportunity to watch the city and

its people from another perspective. Example responses included:

- "I enjoy the beauty and serenity of being on the water here."
- "Beautiful to look at, like spotting animals (like seals and herons), I like the breezes by the water/walks along the water."

Within this theme, many comments indicated that the waterways which surround Vancouver are intrinsic to Vancouver's Identity (56 comments), and are a reason why people come here to both live and visit. Example responses included:

- "One of the best things about Vancouver is it's many waterways; gorgeous to look at, a cooling effect on warm days and welcoming for the soul! They offer opportunities for unique activities including kayaking, boating, fishing and even a running/walking experience is enhanced by the beauty of our waterways!"
- "Vancouver is a water-city, bounded on 4 sides by water: False Creek, English Bay, Coal Harbour and the rain clouds above."

4. OTHER

Other values raised by respondents included specific features of the waterfront public realm, benefits from being on the water, and the environmental quality of Vancouver's waterways. The following points summarize these other values:

- Clean Waterways (181 comments): Comments mentioned the value of both clean water and beaches.
- Nature and wildlife (118 comments): Comments
 expressed an appreciation for the role that waterways
 play in providing a home for many types of wildlife and
 connecting residents with nature.

- Multiple uses (105 comments): Comments indicated valuing the diversity of ways in which one can experience Vancouver's waterways.
- Safety (75 comments): Comments mentioned they value the safety of Vancouver's waterways.
- Beaches (56 comments): Comments explicitly stated that respondents value Vancouver's beaches.
- Mental Health (54 comments): Comments highlighted the role that being on or near water plays in mental health and wellbeing.
- Community facilities (40 comments): Comments focused on the value of the community facilities connected to the waterways such as boat launches, amenities, and community centres.
- Open space (40 Comments): Comments expressed an appreciation for the freedom, quiet, and open space that Vancouver's waterways provide.
- Community (32 comments): Comments expressed valuing the sense of community and social opportunities that the waterways offer.
- Seawall (33 comments): Comments explicitly stated that the seawall is of value to respondents.
- Connectivity (25 comments): Comments highlighted the value of the waterways to move people and cargo around Vancouver.
- Water taxis (24 comments): Comments stated that the water taxis are a feature of Vancouver's waterways that respondents value.
- Free or low cost (23 comments): Comments mentioned that respondents value the ability to interact with waterways as a low or no cost activity.

- Commercial / economic (15 comments): Comments value to contributions to the local economy that our waterways provide.
- Ecosystem (15 comments): Comments valuing how the waterways are connected to marine and land based wildlife.
- A way to cool down (11 comments): Comments
 mentioning how respondents value being able to use the
 waterways as respite from the heat.
- Events / festivals (10 comments): Comments expressing that respondents value community programming taking place on the waterways, including regattas, races, and concerts.
- Places for activities with dogs (10 comments): Comments stating the value of enjoying he waterways with a dog.
- Physical health (9 comments): Comments in which respondents stated they value how Vancouver's waterways contribute to their physical health.
- Fishing (7 comments): Comments expressing that respondents value being able to fish on Vancouver's waterways.
- Parking (5 comments): Comments indicating that respondents value having access to parking at waterways.
- Parks (4 comments): Comments mentioning the parks adjacent to waterways as something respondents value.
- History (3 comments): Comments acknowledging the historic value of Vancouver's waterways.

ON WATER PARTICIPATION AND ACTIVITIES

The survey asked respondents to identify whether they currently, previously, or plan to participate in any non-motorized watercraft activities.

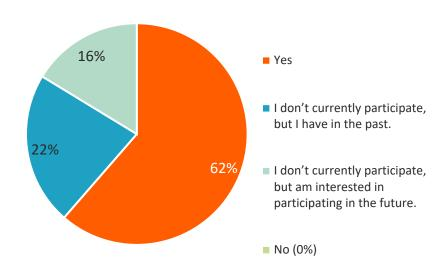


Figure 1: Percent of respondents who participate in non-motorized watercraft activities (1,246 responses)

The following questions in this section were answered by the 765 (62%) of respondents who currently participate in non-motorized watercraft activities.

TYPES OF USERS BY ACTIVITIES

The survey asked respondents about their experience with one or more of the following activities: canoeing, dragon boating, kayaking, rowing, outrigger, paddle boarding, surf ski, wind surfing, kite surfing, and small craft sailing. There was an opportunity to write in other non-motorized watercraft activities, and these responses are included below.

The top three activities reported by respondents (respondents could select more than one) included:

- Kayaking (52%)
- Paddle boarding (33%)
- Canoeing (32%)

When asked to select their favourite non-motorized watercraft activity, the top three activities became:

- Kayaking (34%)
- Dragon boating (13%)
- Small craft sailing (15%)

The survey asked participants whether they participate in the activity for leisure or competition and whether they participate in the activity solo/informally or with a club/team. Specifically, the survey asked respondents whether they take part in leisure, sport, competitive, or adaptive activities, and whether they participate in activities as part of a competitive team, recreational club, informal group, or alone for all ten activities provided.

The diagram below shows how respondents answered, and the percent of respondents per activity who reported that they participate in a club or competitive program. For example, 90 percent of dragon boat respondents participate in a competitive team (52%) or a club team (38%).

Appendix A.1 contains more details for each activity.

Other On Water Activities

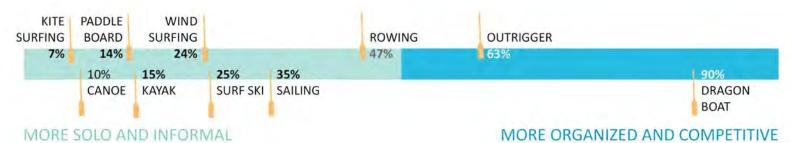
We received 67 "other" responses from respondents, with most respondents adding a non-motorized activity that they partake in alone (57%) or with an informal group (43%). The most common non-motorized activity mentioned was swimming (22 comments), which included long-distance swimming, open water swimming, and swimming at a local beach.

*Note that swimming is out of scope for this project.

Other types of non-motorized activities reported include:

- Inflatable float device (7 comments)
- Sailboat (7 comments)
- Dinghy (4 comments)
- Skim board (4 comments)

- Surf board (3 comments)
- Anchored Boat (3 comments)
- Keel Boat (3 comments)
- Walking the beach (2 comments)
- Kayak (2 comments)
- Flare Craft (1 comment)
- Foil Board (1 comment)
- Solo Boat (1 comment)
- Prone Paddle (1 comment)
- Radio Controlled (1 comment)
- Raft (1 comment)
- Standing Board (1 comment)
- Voyageur (1 comment)
- Water taxi (1 comment)
- Yacht (1 comment)
- Dog (1 comment)
- Nothing / Anything (2 comments)



This figure outlines the percentage of respondents who report they participate in a club or competitive program by activity type.

PREFERRED TIMES, ORIGINS, AND DESTINATIONS

FAVORITE ACTIVITY

After asking respondents about their experience with all ten non-motorized watercraft activities, the survey asked respondents to select <u>one</u> activity and share information about preferred activity times, origins, and destinations.

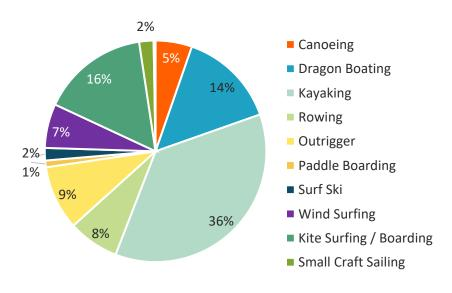


Figure 2: Favourite non-motorized watercraft activity (765 responses)

ACTIVITY FREQUENCY AND PREFERRED TIMES BY SEASON

The survey asked participants to report on the times of day and times of year that they participate in their preferred on water activity.

Respondents noted that they typically participate on a weekly or monthly basis in the summer, spring, and fall. Generally, the most popular times of day to participate in non-motorized watercraft activities are later mornings and afternoons in spring, summer, and fall, followed by summer evenings.

More organized and competitive sports are an exception to this pattern. Respondents reported a higher proportion of year-round early morning, year-round evening, and winter activities for dragon boating, rowing, sailing, and outrigger.

Appendix A.2 contains more information on frequency of participation in each activity by time of year and the preferred activity times by season for each activity.

ORIGINS AND DESTINATIONS BY ACTIVITY

The most popular launch sites reported include:

- Spanish Banks and Locarno Beaches, plus Jericho Sailing Centre for more windy activities, such as wind surfing, kite surfing/boarding, and sailing. Other sailing launch sites included Burrard Civic Marina and False Creek Community Centre.
- Burrard Civic Marina and False Creek Community Centre were popular origins for outrigger, rowing, surf ski, and dragon boating.
- Despite kayaking being reported as the most popular on water activity, the only major site reported in Vancouver for launching was Locarno Beach.

The most popular destinations reported include:

- False Creek for rowing, dragon boating, kayaking, canoeing, and outrigger.
- English Bay for canoeing, outrigger, paddle boarding, wind surfing, small craft sailing, kite surfing/boarding, and kayaking.

English Bay near the West End, English Bay around Stanley Park, and the Coal Harbour areas were not widely reported as destinations for on water activities.

Appendix A.2 outlines more information on the top three origins and top three destinations for each activity.

OTHER

Activity Frequency And Preferred Times By Season

When respondents indicated that they participated in other on water activities, they indicated that they were active during spring, summer, and fall on a weekly basis, both during the day and (most popular) in the afternoons.



MEC Paddlefest

Origins And Destinations By Activity

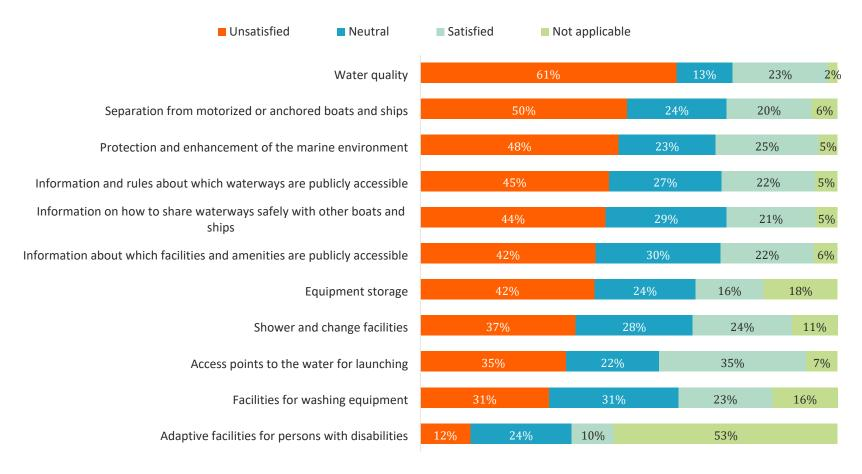
Respondents left 464 other comments, indicating that they use, or would like to be using, a wide variety of launch sites not on the list, including local, regional, provincial and international locations. Most sites mentioned were in or around North Vancouver (154 comments), Greater Vancouver (144 comments), and West Vancouver (66 comments).

Included in the launching site comments were 85 comments that did not indicate a specific site. The breakdown of the unspecified comments is as follows:

- Lower Mainland (34 comments)
- Outside of the Lower Mainland (22 comments)
- "Anywhere" or "Too many" launch site option to choose (23 comments)
- Unspecified other yacht club or regatta launch site (7 comments)
- Unspecified lakes, islands or provincial parks (5 comments)
- Own boat with no location mentioned (1 comment) "N/A," "No Boat" or "None" constituted 43 of the comments, many of these comments provides suggestions for expanding launch sites. Example comments included:
 - "Numerous locations in & around the Lower Mainland where lakes or streams/rivers exist."

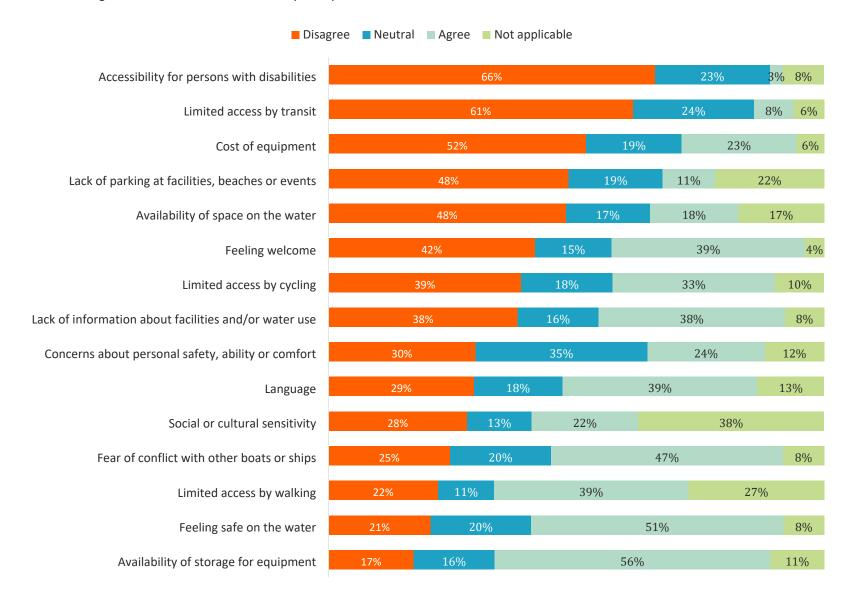
BARRIERS TO PARTICIPATION AND LEVEL OF SATISFACTION

The survey asked participants to identify which challenges or barriers prevent them from fully engaging in non-motorized boating activities, to rate their level of satisfaction with nonmotorized boating activities, to identify three priorities to improve non-motorized boating and to identify the most important considerations for future planning. The following chart summarizes overall areas of satisfaction



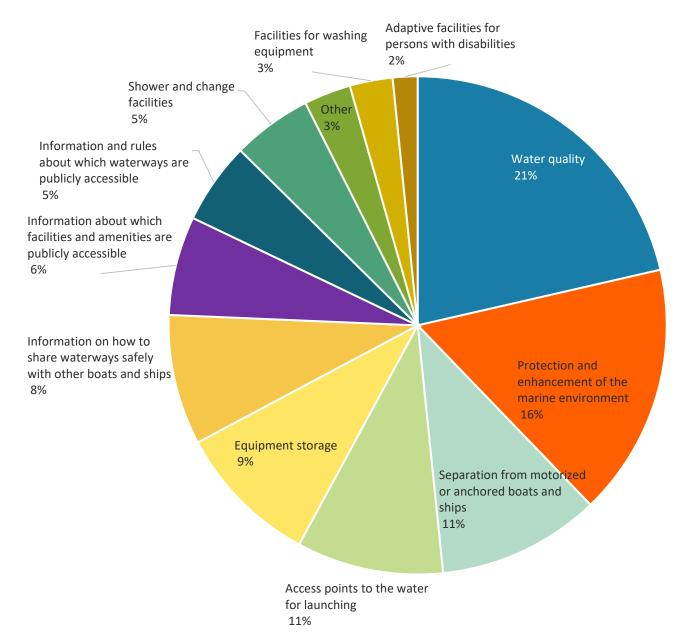
APPENDIX B

The following chart shows overall barriers to participation.

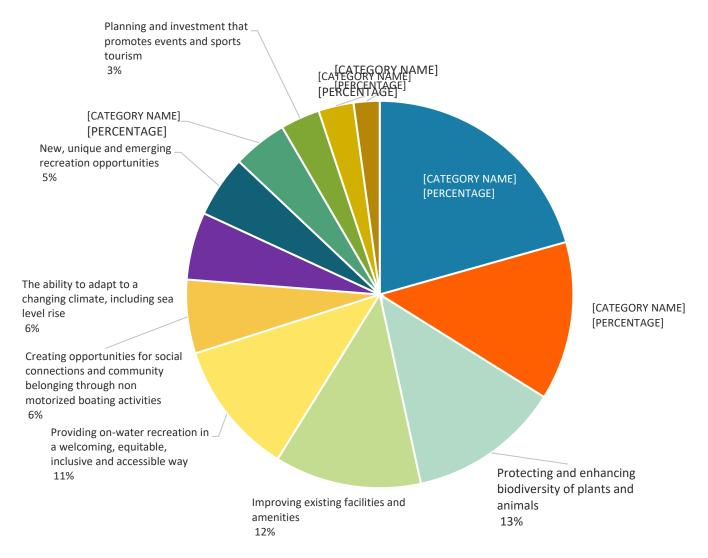


APPENDIX B

The following charts show participants priorities for improvements to all activities.



The following chart identifies considerations for future planning.



ANALYSIS BY ACTIVITY

This section of the report identifies the top barriers, areas of satisfaction, priorities for improvement, and factors to consider when making improvements organized by the type of activity.

Popular amenities, barriers, and priorities for improvement by activity

The following table summarizes input received on the top amenities, barriers, and priorities for improvement.

	Most satisfying amenities	Top barriers	Top priorities for improvement	Top priorities for planning improvements
Canoeing	 Access points to the water Water quality Facilities for washing equipment Shower and change facilities 	 Fear of conflict with other boats or ships Lack of parking Availability of storage for equipment 	 Protect and enhance the marine environment Access points to the water for launching Separation from motorized or anchored boats and ships 	 Provide on-water recreation in a welcoming, equitable, inclusive, and accessible way Protect and enhance biodiversity of plants and animals Improve water quality
Dragon Boating	 Access points to the water Facilities for washing equipment Equipment storage 	 Fear of conflict with other boats or ships Lack of parking Availability of storage for equipment 	 Water quality Separation from motorized or anchored boats and ships Protection and enhancement of the marine environment 	 Improve water quality Improve existing facilities and amenities Provide recreation in a welcoming, equitable, inclusive, and accessible way
Kayaking	 Access points to the water Protection and enhancement of the marine environment Water quality 	 Availability of storage for equipment Fear of conflict with other boats or ships Lack of parking 	 Water quality Protect and enhance the marine environment Access points to the water for launch 	 Improve water quality Protect and enhance the biodiversity of plants and animals Natural spaces for passive, relaxing recreation by locals and visitors
Rowing	 Access points to the water Information on how to share waterways safely with other boats and ships 	 Fear of conflict with other boats or ships Availability of storage for equipment 	 Separation from motorized or anchored boats and ships Water quality Equipment storage 	 Improve existing facilities and amenities Improve water quality Provide recreation in a

	Most satisfying	Тор	Top priorities for	Top priorities for planning
	amenities	barriers	improvement	improvements
	 Information and rules about publicly accessible waterways 	Availability of space on the water		welcoming, equitable, inclusive, and accessible way
Outrigger	 Access points to the water Facilities for washing equipment Equipment storage Information and rules about 	 Lack of parking Fear of conflict with other boats or ships Availability of storage for equipment 	Water qualityShower and change facilitiesEquipment storage	 Improve water quality Improve existing facilities and amenities Provide recreation in an equitable, inclusive and accessible way
Paddle Boarding	 Access points to the water for launching Separation from motorized or anchored boats or ships Protect and enhance the marine environment 	 Availability of storage for equipment Lack of parking Cost of equipment 	 Availability of storage for equipment Lack of parking Cost of equipment 	 Improve water quality Improve existing facilities and amenities Natural spaces for passive, relaxing recreation by locals and visitors
Ski Surf	 Information on how to share waterways safely with other boats and ships Facilities for washing equipment 	Availability of storageFear of conflict with other boats or ships	 Water quality Equipment storage Separation from motorized or anchored boats or ships 	 Improve water quality Improve existing facilities and amenities New, unique and emerging recreation opportunities
Wind Surfing	 Shower and change facilities Access points to the water for launching 	 Availability of storage Fear of conflict with other boats or ships Cost of equipment Availability of space on water 	 Water quality Protect the marine environment Separation from motorized or anchored boats or ships 	 Improve water quality Improve existing facilities Protect and enhance biodiversity of plants and animals
Kite Surfing / Boarding	 Separation from motorized or anchored boats or ships Information on sharing waterways safely with other boats and ships 	 Feeling welcome Lack of parking Concerns about personal safety, ability, comfort 	 Access points to the water for launching Water quality Protect and enhance the natural environment 	 Facilities for washing equipment Access points to the water for launching Shower and change facilities
Small Craft Sailing	 Facilities for washing equipment Access points to the water for launching 	Cost of equipmentAvailability of storage for equipmentLimited access by transit	Water qualityProtect and enhance the natural environmentEquipment storage	 Improve existing facilities Improve water quality Provide recreation in a welcoming, equitable, inclusive

Most satisfying	Тор	Top priorities for	Top priorities for planning
amenities	barriers	improvement	improvements
Shower and change facilities	Lack of parking		and accessible way

Other

For respondents who identified that they participate in another activity, that was not listed in the survey, the top priorities were:

- Natural spaces for passive, relaxing recreation by locals and visitors.
- Improving existing facilities and amenities.

- Improving water quality.
- Access points to the water for launching.
- Information on how to share waterways safely (plus actual separation from motorized or anchored boats and ships).

ANALYSIS BY USER TYPE

The following summary is categorized by user type: current user, past user, or plan to participate in on water activities in the future.

Current Users

 The top barriers are: Availability of storage for equipment Fear of conflict with other boats or ships Lack of parking at facilities, beaches or events 	The most satisfying amenities are:
The top priorities for improvement are: • Water quality • Protection and enhancement of the marine environment • Access points to the water for launching	The top priorities to consider when planning non-motorized watercraft improvements are: • Improving water quality • Improving existing facilities and amenities • Protecting and enhancing biodiversity of plants and animals

Past Users

 The top barriers are: Cost of equipment Availability of storage for equipment Fear of conflict with other boats or ships 	 The most satisfying amenities are: Access points to the water for launching Protecting and enhancing biodiversity of plants and animals Water quality
 The top priorities for improvement are: Water quality Protection and enhancement of the marine environment Separation from motorized or anchored boats and ships 	The top priorities to consider when planning non-motorized watercraft improvements are: • Improving water quality • Natural spaces for passive, relaxing recreation by locals and visitors • Protecting and enhancing biodiversity of plants and animals

Future Users

 The top barriers are: Cost of equipment Lack of information about facilities and/or water use Availability of storage for equipment 	 The most satisfying amenities are: Access points to the water for launching Protection and enhancement of the marine environment Water quality
 The top priorities for improvement are: Water quality Protection and enhancement of the marine environment Information about which facilities and amenities are publicly accessible 	The top priorities to consider when planning non-motorized watercraft improvements are: • Improving water quality • Natural spaces for passive, relaxing recreation by locals and visitors • Protecting and enhancing biodiversity of plants and animals

OTHER COMMENTS

Barriers

649 responses were received to the question "Do you have any comments you would like to add about your experience with challenges or barriers to your participation? Each comment does not represent one respondent. Many respondents provided multiple comments each.



MEC Paddlefest

Shared Waterways And Conflicts

Shared waterways (123 comments) emerged as a significant barrier, with comments highlighting respondents concerns around both the number and mix (skill level, motorized and non, parked and stationary, race and leisure) of users within Vancouver's waterways. Within this theme, some comments further citied crowding, safety and traffic flow as actual or potential barriers they have experienced. Example comments included:

- "Having a safe place to participate that is free of motorized craft can be a significant challenge; similarly, having a space for races/events that is free of large craft at anchor is a frequent challenge."
- "Too much traffic from motorized crafts and aqua buses and fear of collision.

Water Quality

Comments also highlighted that the *Water Quality (94 comments)* of Vancouver's waterways is a barrier for many users, with many comments specifically mentioning False Creek as a site of concern. Example comments included:

- "Access to a safe, clean, calm waterway is all that is required. Too many motorized boats causing unsafe, foul water is not ideal."
- "I would be on the water much more if it wasn't for how disgusting the water can get in False Creek and surrounding areas. Constantly having to dodge floaties, boats that are moored for extended periods of time, and the smell of sewage is a huge deterrent."

Physical Access

Some respondents indicated *Physical Access* (66 Comments) to the water is a barrier to partaking in waterway activities. Most these comments referenced a transportation *related barrier* (25 comments) such as not owning a vehicle, car shares not having enough vehicles that can take gear, and lack of secure bike parking at launch sites. Some respondents noted a lack of launch sites *close to their residence* (16 comments), while a few reported *structural barriers* (7 comments), such as the sea wall or rocky shoreline. Some comments indicated that their barrier is related to *facilities* (10 comments) that do not accommodate people who use wheelchairs or other mobility devices. Example comments included:

- "The seawalls in False Creek and Coal Harbour are huge barriers to the shoreline. We need more openings, gateways to access the water."
- "I just live pretty far from the water. Dragging a kayak around isn't practical. I would love to kayak more often but I don't have a car, so I have to go to Deep Cove and rent one. I find the English Bay/False Creek area too busy with all the big boats around."
- "As an active member of a para-paddling community (I have a minor disability), I do feel that some dock spaces are not adequately set up to accommodate others with disabilities (i.e., wheelchair access) (i.e., Alder bay docks are multi-level. Not acceptable for folks in chairs."

Affordable And Secure Storage

Comments also indicate that the lack of affordable and secure storage facilities (56 comments) is a challenge for waterway users, with some users expressing that their apartment or residence does not have a place to store personal gear, or that they would like temporary storage to park and enjoy waterfront amenities. Example comments included:

- "The storage is the most important thing. When you live in an apartment you often can't store your water craft so you need affordable storage and ideally storage for paddles and PFDs etc. So you can ride your bike to paddle. Or storage closer to home so you can walk your equipment to and fro."
- "Biggest barrier is lack of storage in my apartment for kayak, canoe, or paddle board. Have rented occasionally but would love a more subsidized or city-run share or borrowing system."
- "Places to safely keep your boat for short intervals at destinations. (i.e. a place to park your kayak or canoe while going to a restaurant, event etc.)."

Other Barriers and Challenges

The following are other types of barriers and challenges raised by respondents.

- Knowledge / skill (50 comments): Comments stated that a lack of knowledge or skill in where and how to launch and/or participate.
- Cost (41 comments): Comments indicated that the cost purchasing or renting equipment is a barrier to their participation.

- Facilities (40 comments): Respondents expressed that a lack of amenities such as showers, gear rinsing stations, dock space and washrooms, or facilities in need of upgrading are a barrier.
- Kiteboarding (40 comments): Many respondents used this question to voice multiple barriers and challenges that they feel the current restrictions on kiteboarding imposes. Many felt that there should be additional sites to kiteboard, stating that the elements and sharing the beach with off-leash dogs, does not make the site user friendly for those wishing to partake in the sport.
- Parking (35 comments): Comments focused on the need for affordable or free parking close to the launch site to ease participation.
- Etiquette (33 comments): Comments expressed that the actions or behavior of other users, such as disregarding rules, ignoring right of way protocol, reckless boating or confrontation was a barrier.
- Equipment (32 comments): Comments indicated that access to the equipment was a barrier to participation, either in purchasing or access to a rental facility at their preferred launch site.
- Not enough time (14 comments): Comments indicated that respondents did not have enough time to participate in on-water activities.
- Participant age (10 comments): Comments indicating that respondents felt that their senior age was a barrier to them participating in on water activities.

- Party Boats (6 comments): Comments stating that respondents saw the presence of party boats as a barrier to using Vancouver's waterways.
- Weather (3 comments): Comments stating that weather was the only barrier respondents faced.
- Lack of dog-friendly facilities (2 comments): Comments mentioning a lack of dog friendly parks, beaches and launch sites is a barrier to respondents' participation.
- Stationary boats (1 comments): Comments indicating that anchored and moored boats in the waterways is barrier to participation.



Dragon Boat Festival

Areas of Improvement

Respondents shared 478 responses related to other ideas for improvements to Vancouver's waterways.

Water Quality

Most the comments for this question reflected the respondents concerns about the current and future water quality of Vancouver's waterways, with many comments expressing the need to work with users and governments to improve and protect the water quality (119 comments). 14 comments suggested other environmental protections and 8 comments called for limited or banning oil tankers from Vancouver's waterways. Example comments included:

- "Clean and preserve False Creek waterways. Keep tankers out of the bays, they can anchor offshore."
- "Clean up the water in False Creek. Provide information to the public about rules for safe use of the water with other water traffic. Equipment renters should be required to get safe use instruction."
- "Monitor and control boater sewage disposal. Glad to see the City is offering free service and would like to see enforcement stepped up. Would also like to see enforcement of cleanup for wayward sailboats that end up on Sunset Beach after every storm."

Increased Education

Many respondents felt that increased education (91 comments) for users could help improve the experience on Vancouver's waterways. Comments reflected that users feel there is a need to clearly communicate information to boaters, such as: where launch sites are; waterway rules; general etiquette and procedures like rights of way; and, wayfinding and locations of facilities. Comments suggest that this information could be shared through signage, a City of Vancouver website, posted at rental facilities and Community Centres, an *On Water* smart phone app, email list, and through lessons. Comments included:

- "Have information on City of Vancouver website telling kayakers where they are able to access waterways."
- "Why not a pamphlet with a grid telling what is available where?"
- "Rules of the water and water safety are prompted with by most of the clubs and organizers of events. Newbies and renters seem to have very little to no knowledge of rules and safety. Some form of basic water craft rules and safety training should be mandatory. I understand this will be difficult to enforce."
- "More signage, more City/Community Centre run services, more info about efforts to keep water clean/unpolluted, more straight access docks with equipment and separated swimming spaces available (no ramps) where motorized boats etc. aren't permitted."
- "More posted signage about right of ways and enforce fines for recklessness. Information on how the marine environment is protected and enhanced. Posted information of the toxic levels in the water throughout the year."

Upgrading Existing Facilities

Many comments indicated that respondents felt Vancouver's waterways could be improved with upgrades to existing facilities (70 comments). Specific upgrades mentioned include washrooms and showers, gear rinsing stations, adaptations for those who use mobility aids, cleanliness measures, more access to running water, and drop off zones. Comments included:

- "Railings on docks for mobile people who feel safer having a hand rail."
- "Parking for people who need equipment for children."
- "At Jericho... Hoses do have nozzles but are often hard to use/control."
- "It is wonderful to have the Disabled Sailing Association at Jericho, but it would be great to have a dock to launch the boats from making it easier for volunteers to launch and come back in and make it easier for clients to get in the boats."
- "More space for water craft. Maybe move the Jericho pier and expand the JSCA. Or take over the beach on the eastern shoreline. Classes conflict with club boats and it would be better if we had more space to launch craft from JSCA."
- "The shower and change facilities are merely adequate and could be modernized."

Managing Anchored Boats

Some respondents felt that waterways could be improved by managing the amount of anchored boats (39 comments).

- "It seems to me the number of boats anchored around the city has multiplied in recent years, and the navigable space and water quality has suffered."
- "Anchored ships are part of being a major port city.
 Shipping is vital to the Canadian economy but it would be nice to reduce the number of ships anchored in the South Side of the bay. They have impacted the ability to set fair sailboat race courses. A bigger concern is derelict vessels anchored in English Bay."
- "Stop boats anchoring all over the place. Stringent enforcement of no dumping. Clean up derelicts, especially after a storm."

Other ideas for improvement

The following are other ideas for improvement raised by respondents.

- Limiting motorized boats (30 comments): Comments reflected a desire to restrict motorized vessels in Vancouver's waterways, perhaps through a designated motorized zone, or through a ban in certain areas. Other comments in this theme suggested limiting use to jet skis and sea-dos to users who have completed a lesson.
- Facilities (30 comments): Respondents indicated that they felt having more sites to launch, particularly on the East side of Vancouver, would improve their participation in on-water activities.
- Storage (29 comments): Comments mentioned the need for more facilities that offer secure and affordable gear storage.
- Enforcement (27 comments): Respondents would like to see increased enforcement in Vancouver's waterways, particularly for speeding, polluting and long-term mooring.
- Access (25 comments): Comments expressed that overall access to waterways, clubs and activities could be improved, with 4 comments specifically calling for better access for users with disabilities.
- Kiteboarding (18 comments): Respondents indicated they would like to see an increased number of sites to kiteboard at.

- Traffic Issues (15 comments): Comments mentioned crowding and safety issues related to traffic and more boaters / users on the waterways.
- Parking (9 comments): Comments stating that increasing the number of parking spots and keeping parking affordable would be an improvement. One comment in this theme suggested a drop off zone at launch sites
- Cost (5 comments): Respondents indicated that costs such as equipment and storage does impact participation in water activities.
- Rentals (4 comments): Comments mentioned that more rental sites could improve the user experience.
- Coast Guard (3 comments): Comments referencing the contribution of the Coast Guard to Vancouver's waterways.
- Other (43 comments): Comments that could not easily be organized into above themes
- No Comment (13 comments)
- Unsure (5 comments)

OTHER COMMENTS

Overall, when asked to share anything else related to improving non-motorized watercraft experiences in Vancouver respondents (252 comments) used this question to reiterate themes that emerged through the previous questions in the survey, resulting in consistent feedback, especially in the areas of more facilities, creating community, water quality, improving access, improving enforcement, and environmental protections.

The following are ideas for consideration raised by respondents:

- More facilities (22 comments): Comments calling for rental facilities, gear storage facilities, and parking.
- Creating community (29 comments): Comments
 highlighting the role that Vancouver waterways play in
 creating community through programming, sport,
 events, parks, and links with City strategies and
 community groups. A few comments also stressed the
 importance of keeping the waterways public.
- Water quality (25 comments): Comments stressing the importance of improving and protecting the water quality and noting that poor water quality is a barrier to participation.
- Improving access (28 comments): Comments referencing
 the importance of improving public access, including the
 need for on-water access to be affordable, and
 improving physical access for those with disabilities,
 from public transit, and for youth.
- Improving enforcement (24 comments): Comments suggesting that more could be done to address speeding, pollution, recklessness, and bylaw infractions, as well as enforcement of unauthorized mooring.

- Environmental protection (21 comments): Comments
 expressing a desire to see more environmental
 protections for Vancouver's waterways and connected
 wildlife, including protecting waterways from
 development and restricting tanker access.
- Restricting Motorized boats (16 comments): Comments calling for stricter limits or banning of motorized boats in shared waterways.
- Kiteboarding (15 comments): Comments expressing a desire for more sites that allow kiteboarding on Vancouver's waterways.
- Traffic (15 comments): Comments regarding the safety challenges that high traffic waterways pose.
- Process (12 comments): Comments regarding the process of establishing a non-motorized watercraft strategy or the related survey.
- Information (8 comments): Comments calling for more access to information and education about on-water activities and safety.
- No intervention needed (4 comments): Comments stating that the City does not need to implement a strategy for Vancouver's waterways.
- Beauty (3 comments): Comments referencing the beauty or peacefulness of Vancouver's waterways.
- Motorized Boat Access (2 comments): Comments emphasizing that motorized boat users also have a right to partake in Vancouver's waterways.
- Other (16 comments): Comments did not fit into the above theme
- No Comment (7 comments)

3 NEXT STEPS

The Park Board will use the findings from the survey, along with technical research findings, to develop preliminary *On Water* recommendations.



APPENDIX A: PUBLIC SURVEY PARTICIPATION

The survey concluded by asking participants to share demographic information. This information helps the Park Board evaluate how representative the responses are.

ABORIGINAL PEOPLES

Of the 1,246 people who responded to this question:

- 20 indicated that they identify as First Nations, and
- 11 indicated that they identify as Metis.

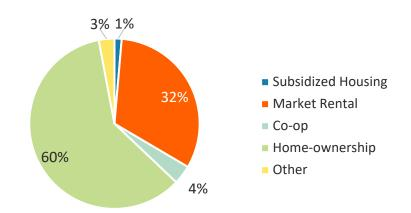
PEOPLE WITH DISABILITIES

Of the 1,246 people who responded to this question:

- 69 indicated that they identify as a person with disabilities or limited mobility, and
- 46 indicated that they would prefer not to answer the question.

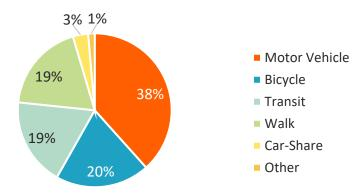
HOUSING TENURE OF RESPONDENTS

Sixty percent of the survey respondents indicated that they are home-owners. The other 40 percent of respondents represent people who live in subsidized housing, market rental housing, coops, or other forms of housing tenure.



PRIMARY TRANSPORTATION MODE OF RESPONDENTS

Forty percent of the survey respondents indicated that they primarily travel by automobile. The other 60 percent of respondents represent people who travel by bicycle, transit, walking, car-sharing, and other modes.

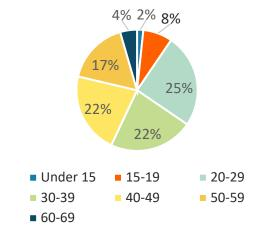


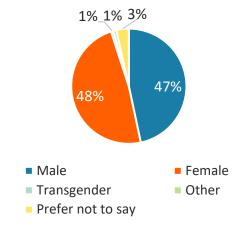
LOCATION

Of the 644 people who shared their location on the survey, 602 participants reported that they live in Vancouver. Of the other 42 respondents, 11 are in Burnaby, and the remainder indicated other communities in Metro Vancouver.

AGE AND GENDER

Of the 600 people who answered questions about age and gender, respondents represented a balance of people who identify as male and female.





TYPES OF USERS BY ACTIVITIES

The survey asked respondents to share more information about the types of activities they currently participate in. The survey asked respondents whether they take part in leisure, sport, competitive, or adaptive activities, and whether they participate in activities as part of a competitive team, recreational club, informal group, or alone.

CANOEING

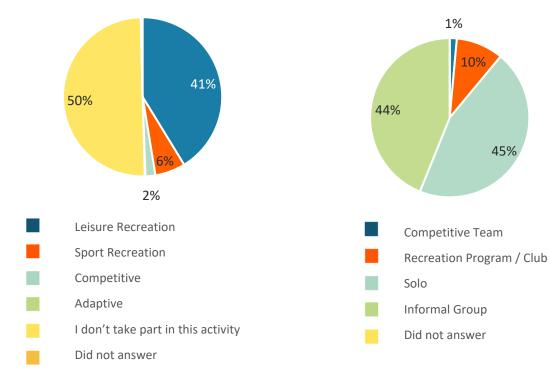


Figure 3: Nature of participation in activity (795 responses) Figure 4: Individual or group activity (417 responses)

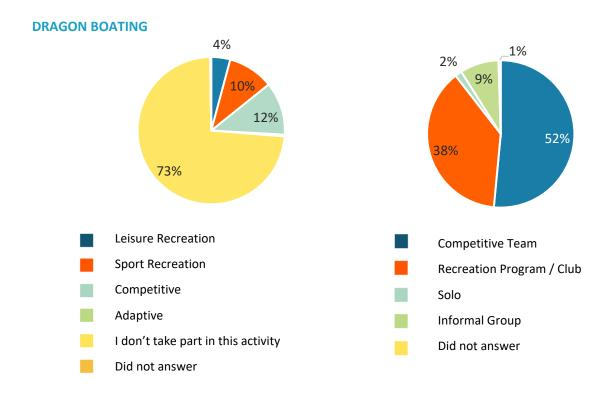


Figure 5: Nature of participation in activity (815 responses)

Figure 6: Individual or group activity (200 responses)

KAYAKING

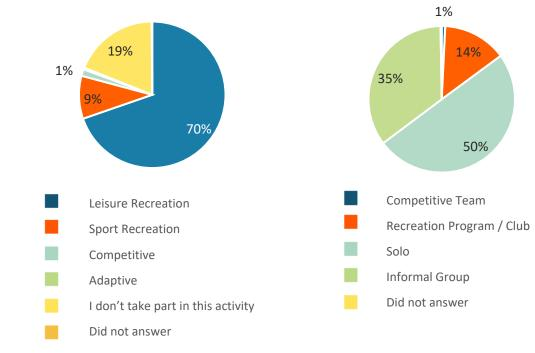


Figure 7: Nature of participation in activity (802 responses)

Figure 8: Individual or group activity (772 responses)

APPENDIX B

ROWING

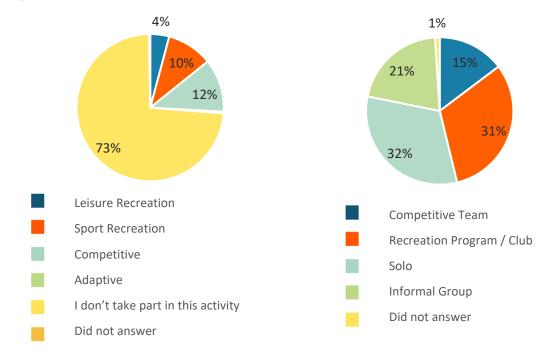


Figure 9: Nature of participation in activity (786 responses) Figure 10: Individual or group activity (197 responses)

APPENDIX B

OUTRIGGER

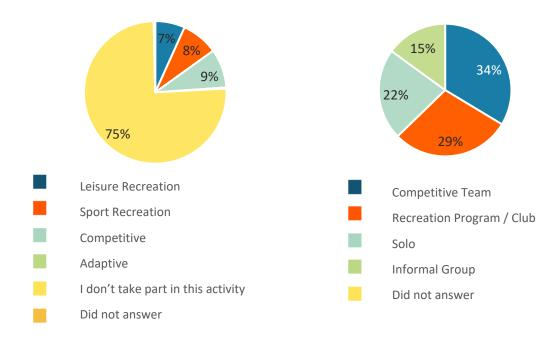


Figure 11: Nature of participation in activity (816 responses)

Figure 12: Individual or group activity (220 responses)

PADDLE BOARD

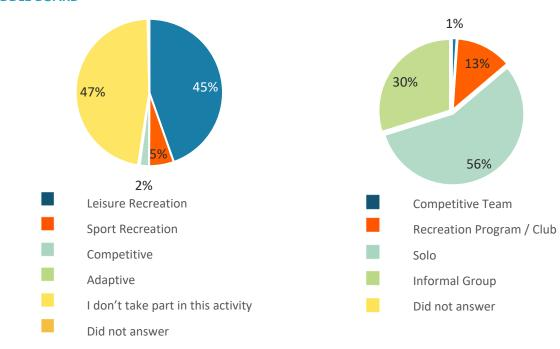
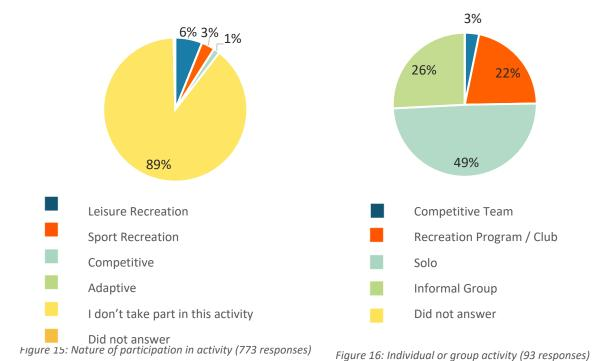


Figure 13: Nature of participation in activity (789 responses)

Figure 14: Individual or group activity (463 responses)

APPENDIX B

SURF SKI



WIND SURFING

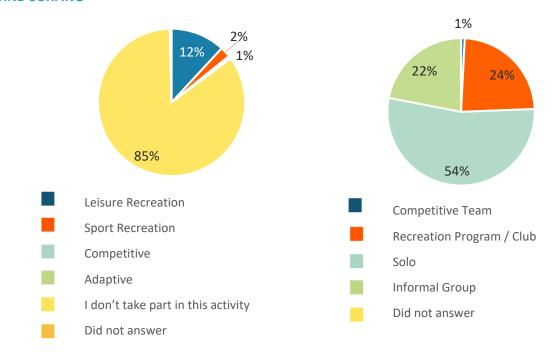


Figure 17: Nature of participation in activity (774 responses)

Figure 18: Individual or group activity (123 responses)

KITE SURFING / BOARDING

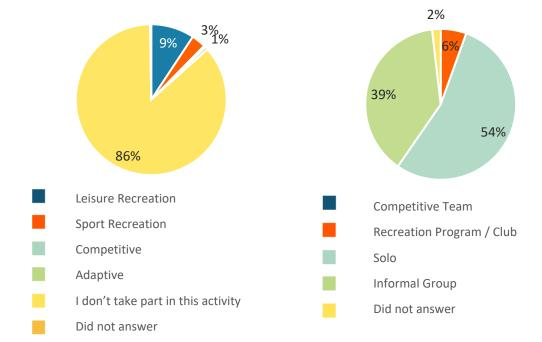


Figure 19: Nature of participation in activity (785 responses)

Figure 20: Individual or group activity (109 responses)

APPENDIX B

SMALL CRAFT SAILING

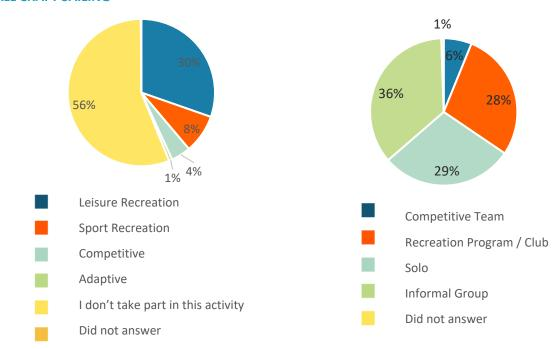


Figure 21: Nature of participation in activity (837 responses)

Figure 22: Individual or group activity (374 responses)

PREFERRED TIMES, ORIGINS, AND DESTINATIONS

The survey asked participants to identify one preferred activity, and then share information about their preferred times, origins, and destinations for that activity.

CANOEING

Preferred Times

The following table shows how frequently respondents undertake this activity by season:

	Winter	Spring	Summer	Fall
Every day				
Every Week	2	9	12	5
Every Month	7	10	17	15
Every few months	4	14	8	11
Once in last year	6	2	1	2
Don't participate in this season	19	3		5

The following preferred times for this activity were reported by respondents:

	Winter	Spring	Summer	Fall
Early morning (before 9am)	2	7	8	8
Later Morning (9am to noon)	6	19	25	18
Afternoon (noon to 6pm)	11	19	20	22
Evening (after 6pm)		10	21	4
Don't participate in this season	21	3		5

Origins & Destinations

The most frequent launch sites are:

- Kitsilano Yacht Club
- Other sites outside of Vancouver, Deep Cove, and New Brighton Park
- Locarno Beach
- Kitsilano Beach

The most frequent destinations are:

- English Bay near Spanish Banks, Jericho Beach, and Kitsilano
- False Creek, all areas

The least frequent launch sites are:

- Vancouver Rowing Club
- Kitsilano Yacht Club
- Heather Civic Marina
- Habitat Island

- Burrard Inlet, near Stanley Park
- English Bay, near Stanley Park
- English Bay, near the West End

DRAGON BOATING

Preferred Times

The following table shows how frequently respondents undertake this activity by season:

	Winter	Spring	Summer	Fall
Every day	5	20	23	9
Every Week	48	79	75	60
Every Month	9		3	5
Every few months	3	1	1	7
Once in last year	2	1		2
Don't participate in this season	35	1		19

The following preferred times for this activity were reported by respondents:

	Winter	Spring	Summer	Fall
Early morning (before 9am)	13	18	22	13
Later Morning (9am to noon)	27	42	44	35
Afternoon (noon to 6pm)	14	22	24	15
Evening (after 6pm)	36	75	79	56
Don't participate in this season	35	1		19

Origins & Destinations

The most frequent launch sites are:

- Creekside Paddling Centre
- False Creek Community Centre
- Burrard Civic Marina (Vanier Park)

The most frequent destinations are:

• False Creek, all areas

The least frequent launch sites are:

- Third Beach
- Vancouver Rowing Club
- Second Beach
- Sunset Beach
- Heather Civic Marina
- English Bay Beach

- Burrard Inlet, near Stanley Park
- English Bay, near Stanley Park, West End, Jericho Beach

KAYAKING

Preferred Times

The following table shows how frequently respondents undertake this activity by season:

	Winter	Spring	Summer	Fall
Every day	1	2	11	3
Every Week	10	43	133	45
Every Month	35	90	66	90
Every few months	37	61	32	57
Once in last year	17	39	16	32
Don't participate in this season	157	23	1	30

The following preferred times for this activity were reported by respondents:

	Winter	Spring	Summer	Fall
Early morning (before 9am)	7	24	53	24
Later Morning (9am to noon)	32	91	133	91
Afternoon (noon to 6pm)	80	168	162	160
Evening (after 6pm)	9	43	119	36
Don't participate in this season	154	23	2	35

Origins & Destinations

The most frequent launch sites are:

- Locarno Beach
- Other locations in Metro Vancouver (Deep Cove, Granville Island, Poteau Cove, Belcarra, Bowen Island), Sunshine Coast

The most frequent destinations are:

- English Bay, near Spanish Banks, Jericho Beach, Kitsilano
- False Creek, all areas
- Other locations in West Vancouver, North Vancouver, Gulf Islands, and Belcarra

The least frequent launch sites are:

- Vancouver Rowing Club
- Heather Civic Marina
- Habitat Island
- Jericho Sailing Centre
- Third Beach
- Second Beach

- Burrard Inlet, near Stanley Park
- English Bay, near Stanley Park, West End

ROWING

Preferred Times

The following table shows how frequently respondents undertake this activity by season:

	Winter	Spring	Summer	Fall
Every day	1	12	18	10
Every Week	29	32	32	36
Every Month	5	5	2	2
Every few months	6	2		3
Once in last year	2	1	1	
Don't participate in this season	10	1		2

The following preferred times for this activity were reported by respondents:

	Winter	Spring	Summer	Fall
Early morning (before 9am)	17	26	33	30
Later Morning (9am to noon)	17	9	10	11
Afternoon (noon to 6pm)	14	12	13	15
Evening (after 6pm)	2	26	34	18
Don't participate in this season	10	1	1	2

Origins & Destinations

The most frequent launch sites are:

- Vancouver Rowing Club
- Burrard Civic Marina
- Other sites, including Burnaby Lake

The most frequent destinations are:

- False Creek, all areas
- Burrard Inlet, near Stanley Park

The least frequent launch sites are:

- Heather Civic Marina
- Habitat Island
- Kitsilano Yacht Club

- English Bay, near Spanish Banks
- Burrard Inlet, near Stanley Park

OUTRIGGER

Preferred Times

The following table shows how frequently respondents undertake this activity by season:

	Winter	Spring	Summer	Fall
Every day	3	8	13	5
Every Week	35	42	38	45
Every Month	8			
Every few months		1		
Once in last year				
Don't participate in this season	5			1

The following preferred times for this activity were reported by respondents:

	Winter	Spring	Summer	Fall
Early morning (before 9am)	11	11	15	12
Later Morning (9am to noon)	31	33	33	34
Afternoon (noon to 6pm)	10	10	13	9
Evening (after 6pm)	22	37	37	34
Don't participate in this season	5			1

Origins & Destinations

The most frequent launch sites are:

- Burrard Civic Marina
- False Creek Community Centre
- Creekside Paddling Centre

The most frequent destinations are:

- English Bay, all sites
- False Creek, all sites

The least frequent launch sites are:

- Heather Civic Marina
- Habitat Island
- Vancouver Rowing Club
- Sunset Beach, English Bay Beach, Second Beach, Third Beach

The least frequent destinations are:

• Burrard Inlet, near Stanley Park

PADDLE BOARDING

Preferred Times

The following table shows how frequently respondents undertake this activity by season:

	Winter	Spring	Summer	Fall
Every day			4	
Every Week	7	15	32	14
Every Month	6	14	21	20
Every few months	4	11	8	12
Once in last year	7	8	2	7
Don't participate in this season	43	19		14

The following preferred times for this activity were reported by respondents:

	Winter	Spring	Summer	Fall
Early morning (before 9am)	5	10	16	5
Later Morning (9am to noon)	14	17	22	20
Afternoon (noon to 6pm)	15	31	44	38
Evening (after 6pm)	3	14	38	15
Don't participate in this season	40	19		13

Origins & Destinations

The most frequent launch sites are:

- Jericho Sailing Centre
- Spanish Banks Beach
- Locarno Beach
- Kitsilano Beach

The most frequent destinations are:

• English Bay: Jericho Beach, Spanish Banks, and Kitsilano

The least frequent launch sites are:

- Heather Civic Marina
- Habitat Island
- Vancouver Rowing Club
- Creekside Paddling Centre

- Burrard Inlet: Stanley Park
- English Bay: near West End, near Stanley Park
- False Creek: all sites

SURF SKI

Preferred Times

The following table shows how frequently respondents undertake this activity by season:

	Winter	Spring	Summer	Fall
Every day			4	1
Every Week	2	6	3	5
Every Month	2	1		
Every few months	2			1
Once in last year				
Don't participate in this season	1			

The following preferred times for this activity were reported by respondents:

	Winter	Spring	Summer	Fall
Early morning (before 9am)	1	1	3	1
Later Morning (9am to noon)	2	3	2	1
Afternoon (noon to 6pm)	2	1	1	3
Evening (after 6pm)	1	4	4	4
Don't participate in this season	1			

Origins & Destinations

The most frequent launch sites are:

- Burrard Civic Marina
- False Creek Community Centre

The most frequent destinations are:

- English Bay, all locations (in particular Kitsilano)
- False Creek, all locations

The least frequent launch sites are:

- Kitsilano Yacht Club
- Heather Civic Marina
- Habitat Island
- Third Beach, Second Beach, English Bay, and Sunset Beach

The least frequent destinations are:

• Burrard Inlet, near Stanley Park

WIND SURFING

Preferred Times

The following table shows how frequently respondents undertake this activity by season:

	Winter	Spring	Summer	Fall
Every day			2	
Every Week	1	7	10	10
Every Month	4	4		1
Every few months		1	1	1
Once in last year	2	1		
Don't participate in this season	6			1

The following preferred times for this activity were reported by respondents:

	Winter	Spring	Summer	Fall
Early morning (before 9am)	1			
Later Morning (9am to noon)	3	4	5	4
Afternoon (noon to 6pm)	4	10	13	11
Evening (after 6pm)		3	4	2
Don't participate in this season	7			1

Origins & Destinations

The most frequent launch sites are:

- Jericho Sailing Centre
- Locarno Beach

The most frequent destinations are:

• English Bay, near Spanish Banks and Kitsilano

The least frequent launch sites are:

- Heather Civic Marina
- Habitat Island
- Creekside Paddling Centre
- Vancouver Rowing Club

- False Creek, all locations
- Burrard Inlet, near Stanley Park

KITE SURFING / BOARDING

Preferred Times

The following table shows how frequently respondents undertake this activity by season:

	Winter	Spring	Summer	Fall
Every day	2	4	4	4
Every Week	10	21	28	20
Every Month	14	12	8	13
Every few months	9	7	4	5
Once in last year	3		1	
Don't participate in this season	8	2	1	4

The following preferred times for this activity were reported by respondents:

	Winter	Spring	Summer	Fall
Early morning (before 9am)	8	11	12	10
Later Morning (9am to noon)	18	19	17	17
Afternoon (noon to 6pm)	31	40	38	39
Evening (after 6pm)	7	8	13	8
Don't participate in this season	9	1	1	3

Origins & Destinations

The most frequent launch sites are:

- Spanish Banks Beach
- Other sites in the region, including Boundary Bay, White Rock, Squamish

The most frequent destinations are:

• English Bay, near Spanish Banks and Jericho Beach

The least frequent launch sites are:

- Burrard Civic Marina
- False Creek Community Centre
- Heather Civic Marina
- Habitat Island
- Creekside Paddling Centre
- Vancouver Rowing Club

- False Creek, all locations
- Burrard Inlet, near Stanley Park

SMALL CRAFT SAILING

Preferred Times

The following table shows how frequently respondents undertake this activity by season:

	Winter	Spring	Summer	Fall
Every day		1	10	
Every Week	8	44	81	42
Every Month	19	31	16	38
Every few months	17	16	4	13
Once in last year	8	8	1	7
Don't participate in this season	60	12		12

The following preferred times for this activity were reported by respondents:

	Winter	Spring	Summer	Fall
Early morning (before 9am)	2	4	8	4
Later Morning (9am to noon)	17	32	42	33
Afternoon (noon to 6pm)	41	83	101	83
Evening (after 6pm)	5	27	50	24
Don't participate in this season	61	11		13

Origins & Destinations

The most frequent launch sites are:

- Jericho Sailing centre
- False Creek Community Centre
- Burrard Civic Marina

The most frequent destinations are:

• English Bay, near Spanish Banks, Jericho Beach, and Kitsilano

The least frequent launch sites are:

- Habitat Island
- Creekside Paddling Centre
- Third Beach
- Second Beach
- English Bay Beach
- Sunset Beach

- False Creek, all locations
- Burrard Inlet, near Stanley Park



Appendix B

Appendix B





PHASE 2 ENGAGEMENT EXECUTIVE

INTRODUCTION

The Vancouver Park Board is exploring ways to improve non-motorized watercraft opportunities throughout the city waters. Non-motorized watercraft activities include any on-water recreation activities that involve small watercrafts powered by people and other natural elements.

On Water: Vancouver's Waterway Recreation Strategy will help the Park Board:

- Identify priority areas for developing and managing facilities, infrastructure and programs over the next 10 years, including opportunities for collaborative programming and coordination among service providers
- Identify optimum service levels aligned with facility use and future population growth

- Provide guidance to the Park Board to inform decisions that impact non-motorized watercraft activities, and
- Provide user-friendly resources showing the best place to engage in non-motorized watercraft activities safely.

To develop the *On Water* strategy, the Park Board is undertaking a three-phase engagement process (illustrated below).

This Phase 2 Engagement Summary Report summarizes key input gathered between February and March 2018 as part of Phase 2 of the *On Water* strategy. Phase 2 was designed to gather public and stakeholder input on two main components of the strategy: Vision and Directions.

What follows is a summary of what we did and what we heard in Phase 2 – gathered through multiple public engagement methods.



WHAT WE DID SUMMARY

As part of the public engagement process in Phase 2, the public and members of key groups and organizations were invited to participate and provide input in the following ways:


- Survey (available online and at events)
- Three drop-in Open Houses and Community Workshops

In addition, the Park Board held stakeholder meetings with the *On Water* Advisory Committee, Regulatory Working Group, and Staff Working Group.

The Park Board promoted Phase 2 activities through local media, email invitations, partner organizations and posters at key community locations. In addition, over 50 organizations were invited to send representatives to attend the community workshops and to complete the online survey. To ensure broad representation, organizations were identified as potential stakeholders in Phase 1 using multiple criteria, including geographic reach, area of interest and knowledge, and participation in relevant engagement events.







APPENDIX B

WHO WE REACHED







WHAT WE HEARD SUMMARY

Phase 2 engagement asked participants to review a draft Vision and Strategic Directions, and to provide ideas for actions.

The survey asked respondents to rate how well the draft Vision Statement captured what non-motorized watercraft activity should be in the future. Overall, there was support for the draft Vision, with 85 percent of survey respondents indicating that it reflected their *On Water* vision "very well" (37 percent) or "fairly well" (48 percent).

Feedback from the community open houses/workshops and the openended survey questions indicated a desire to see more detail in the Vision to strengthen it or make it bolder. Many respondents also felt that it could better reflect the need to acknowledge accessibility in all water-based recreation activities and the importance of promoting shared waterways for motorized and non-motorized watercraft.

Respondents also ranked the importance of the draft Strategic Directions. The top three directions ranked by respondents as "very important" were: "protect and enhance the environment", "improve safety", and "provide greater opportunity". Respondents provided their ideas for actions for each direction:

- Protect and enhance the environment: Top actions included user education, environmentally-sensitive design, and stewardship and volunteer activities. Additional comments included improving water quality, increasing regulation and enforcement, and restricting motorized watercraft.
- Improve safety: Top actions included clearly marked access points, dedicated recreational areas to avoid use conflicts, and access to information about rules and etiquette. Additional comments

- focused on educational programming, emergency and water emergency services, and creating recreation-specific areas.
- Provide greater opportunity: Top actions included public facilities for non-motorized watercraft, access to equipment, and affordable programs. Additional comments focused on access, storage, and amenities.
- Reduce barriers: Top actions included adding storage space, seawall access, change facilities, and adding launch sites and cleaning stations. Additional comments included affordability, parking and accessibility, and facilities expansions and upgrading.
- Increase access: Top actions included enforcing moorage infractions, adding launch sites, designating moorage locations, and separating launch sites. Additional comments focused on restricting moorage and anchoring, and adding more and/or improved launch sites (and launch site parking).
- Foster and encourage community building: Top actions included designated amenity spaces, more programs, and mapped routes/destination. Additional comments focused on supporting a range of users, better access to gear, improved amenities, and more training opportunities.

Throughout the engagement process participants indicated areas that they felt were missing. Key themes included improving launch site amenities (rental, storage, food, rinse stations), providing greater physical access (parking, adapted sport opportunities, drop-off, transit connections, creating more launch sites, upgrading facilities, sharing knowledge to new users, improving enforcement of regulations related to motorized craft and moorage, and considering safety in the context of access.

APPENDIX B

NEXT STEPS

The Park Board will use the findings from the survey, along with technical research findings, to develop preliminary recommendations for Directions, Strategies and Actions for the *On Water* Strategy. Phase 3 public engagement will take place in Spring 2018.



PHASE 2 ENGAGEMENT SUMMARY

1	WHAT WE DID	8
2	WHAT WE HEARD	12
3	NEXT STEPS	2 3
APP	ENDIX A: PHASE 2 SURVEY	. 23
APP	ENDIX B: PUBLIC SURVEY PARTICIPATION	3 3

1 WHAT WE DID

1.1 OVERVIEW

Vancouver benefits from many unique opportunities for on-water recreation. False Creek, Coal Harbour, Jericho and Spanish Banks as well as the other waters and beaches along English Bay are spectacular on-water playgrounds thanks to the scenic vistas of Stanley Park, the skyline and North Shore mountains beyond.

The Vancouver Board of Parks and Recreation (Park Board) and the City of Vancouver have long provided non-motorized watercraft access for both local and regional residents. Over time levels of investment have varied in facility maintenance and partnerships without a larger strategic vision. This has resulted in varying levels of facility quality, public access, and engagement with stakeholders.

The Park Board is developing *On Water: Vancouver's Waterway Recreation Strategy* to better understand and enhance the public's use of and access to non-motorized, water recreation opportunities. The Park Board will use a public engagement, research and data informed process to provide clarity on existing uses, needs and opportunities and to guide future planning of non-motorized recreation, facilities and emerging waterfront opportunities.

To develop the *On Water* strategy, the Park Board began public outreach and engagement in the summer of 2017, with the aim to complete Phase 2 and 3 engagement in 2018. This report summarizes the activities and results of the Phase 2 public engagement.

1.2 ENGAGEMENT PROCESS

SUMMER 2017

In Phase 1, the Park Board heard from 1246 respondents that helped identify what people value most about non-motorized watercraft activities in Vancouver, which activities they participate in, when and where they participate, and ideas for improving non-motorized watercraft activities.

WINTER 2018

In Phase 2, the Park Board drafted and tested a proposed Vision and Directions. The draft Vision and Directions were developed based on public, staff, stakeholder and technical input. The Park Board heard from 942 survey respondents and approximately 100 participants at three Community Workshops and Open Houses. Based on public engagement, the team clarified and refined the Vision and Directions to form the foundation of the *On Water* strategy.

The draft Vision is: Vancouver's marine environment is celebrated as THE place for non-motorized watercraft experiences for all.

The draft Directions are:

- 1. Create Greater Opportunity
- 2. Improve Safety
- 3. Protect and Enhance the Environment
- 4. Foster and Encourage Opportunities to Socialize and Build Community
- 5. Increase Physical Access to the Water

To achieve the overall Vision and each of the five Directions, the team will develop draft Strategies and Actions focused on attainable outcomes. The strategies and actions will be tested with the public and key stakeholders in the summer of 2018.

1.3 ENGAGEMENT

PUBLIC SURVEY

The Park Board designed and administered a public survey to invite input on the Vision and Directions. The survey was live February 19 to March 19, 2018 and available in English and Chinese.

The survey was promoted through English and Chinese posters at all 26 Community Centres, the Heather and Burrard Civic Marinas, the Jericho Sailing Centre and the Boating Welcoming Centre, as well as a social media campaign, including through Facebook advertisements, Talk Vancouver and emails to Park Board listservs and organizations.

ADVISORY COMMITTEE MEETINGS

In Phase 1, the Park Board formed an *On Water* External Advisory Committee with representatives from a diverse range of community experts. The advisory group meets in each phase to help guide the development of the strategy. During Phase 2, Park Board staff met with the Advisory Committee to gather their input on the Vision and Directions and engagement process.

The Park Board also attended two Council Advisory Committee meetings to gain insight about the diverse interests and needs of water recreation user groups:

- 1. Children and Youth Advisory Committee Meeting, March 20
- 2. Mobility Access Working Group, March 13

OPEN HOUSES AND COMMUNITY WORKSHOPS

Three drop-in open houses and community workshops were held between February 27 and March 10.

The purpose of the events were to:

- Increase awareness about the *On Water* strategy;
- Report back on what we heard during Phase 1 and how we reflected feedback:
- Discuss the draft Vision and Directions;
- Gather further feedback; and
- Build trust with community groups and on water users.

The three events were:

- 1. Creekside Community Centre, February 27, 5:30pm to 9pm
- 2. City Lab, March 5, 5:00pm to 8:30pm
- 3. Jericho Sailing Centre, March 10, 10:30am to 2pm

The three events were held in a similar format -- with the first hour dedicated to a drop-in Open House and the remaining two hours dedicated to a facilitated Community Workshop.

At the Open House, participants were invited to review information displays that provided an overview of the project, what we heard in Phase 1, and the draft Vision and Directions.

At the Community Workshops, staff opened with a presentation on the *On Water* strategy, a summary of the Vision, Directions, and results from Phase 1. Then participants took part in small group discussions.

Approximately 100 people attended the three Open Houses and Community Workshops. Stakeholders and community members from a diversity of water-based recreation groups attended the events.









2 WHAT WE HEARD

During Phase 2, hundreds of comments were gathered at the public Open Houses and Community Workshops and in the public survey.

The Phase 2 engagement results are summarized by questions posed to the public and key stakeholders. This input will be used to refine and finalize the Vision, Directions, Strategies and Actions.

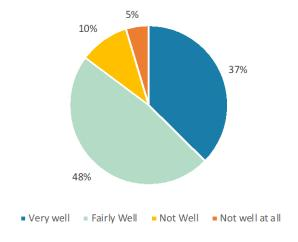






2.1 VISION

The *On Water* public survey asked respondents to rate how well the draft Vision statement captured what non-motorized watercraft activity should be in Vancouver in the future. The chart below illustrates the public's level of support for the draft Vision.



Note: Chart represents 942 respondents.

The majority of survey respondents (85% combined) indicated the Vision statement captured what non-motorized watercraft activity should be in the future. 10% of respondents indicated "not well" and 5% of respondents indicated "not well at all".

When asked why participants supported or did not support the draft Vision, the top three themes heard were: the Vision needs more detail, the Vision should reflect a greater need for accessibility and the Vision should reflect the diversity of non-motorized watercraft recreation user groups.

14% of respondent comments indicated a desire for a more comprehensive and detailed Vision. The following comments highlight

respondents concern for the Vision statement being too general, vague and/or lacking specifics:

- "I don't see specifics, such as what kind of watercraft could be used where."
- "Seems a very general statement to me. Doesn't really say much beyond not encouraging motorized activities."
- "Really is too vague and general and doesn't convey anything to me – and there are so many motorized activities there now."

Other common concerns were lack of boldness, need for inclusive language, safety, environmental protection, and shared use of the waterways with motorized watercraft recreation users. In addition, respondent comments indicated concern for the term "treasured" in the Vision.

Other comments indicated general support for the *On Water* Strategy planning process. A small number of comments indicated the Vision statement should address common user issues such as restricting motorized activity, reducing congestion and increasing parking, managing commercial use and multi-modal travel along waterways, improving water quality management and acknowledging local First Nations.

At the open house, participants indicated similar input and feedback, as follows:

- Concerns about the use of the word "treasured"
- Concerns about inclusivity and phrasing "As a place, not THE place"
- Concerns about accessibility, such as: "Vancouver's marine environment is THE place for safe and accessible on water: experiences"

2.2 DIRECTIONS

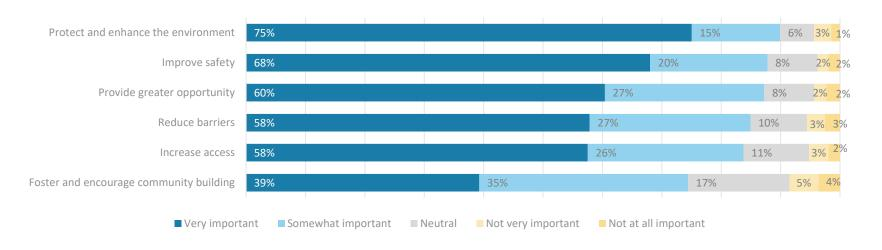
Draft Directions were developed based on public input received in Phase 1 and preliminary research into best practices and precedents from around the world.

The public survey asked respondents to rate the importance of each of the six draft Directions. Responses are illustrated below.

The majority of respondents identified each of the Directions as being very important or somewhat important to them.

- 1. "Protecting and enhancing the environment" was the most important strategic direction, with 90% of respondents indicating it is "very or somewhat important"
- 2. "Improving safety" was the second most important Direction, with 88% of respondents indicating it is very or somewhat important

- 3. "Providing greater opportunity" was the third most important Direction, with 87% of respondents indicating it is very or somewhat important
- 4. "Reducing barriers" was the fourth most important Direction, with 85% of respondents indicating it is very or somewhat important
- 5. "Increase access" was the fifth most important Direction, with 84% of respondents indicating it is very or somewhat important.
- 6. "Fostering and encouraging community building" was the fifth most important Direction, with 74% of respondents indicating it is very or somewhat important.



APPENDIX B

Additional comments by participants who participated in the survey and from the Open Houses and Community Workshops are described below.

WATER EXPERIENCES FOR ALL (31 COMMENTS)

Some respondents indicated an interest in seeing the Directions reflect safe and accessible non-motorized watercraft experiences for all, including specifically supporting the inclusion of motorized watercrafts, sailing, swimming and kiteboarding.

AFFORDABILITY (20 COMMENTS)

Some respondents indicated the importance of affordability of nonmotorized watercraft experiences, with some indicating the costs of gear, membership, space, parking and programming are prohibitive to use.

ENVIRONMENTAL PROTECTION (12 COMMENTS)

Some respondents indicated the importance of protecting and enhancing the quality of the watershed and environment to ensure non-motorized watercraft recreation is safe and reduces the impact of human use on the water system.

WATER QUALITY (10 COMMENTS)

Some respondents indicated the importance of protecting and enhancing the quality of the city's waterways to ensure non-motorized watercraft recreation is safe and accessible.

PARKING (9 COMMENTS)

Some respondents indicated the importance of having adequate launch site parking for non-motorized watercrafts and vehicles.

PARTNERSHIPS AND COORDINATION BETWEEN SERVICE PROVIDERS (8 COMMENTS)

Some respondents indicated the importance of coordinating services between clubs for a more streamlined, accessible and easy non-motorized watercraft experience for residents and visitors.

DESIGNATED USE AREAS (8 COMMENTS)

Some respondents indicated there is a need to restrict motorized watercraft recreation and/or to designated use areas to protect and enhance the non-motorized watercraft user experience.

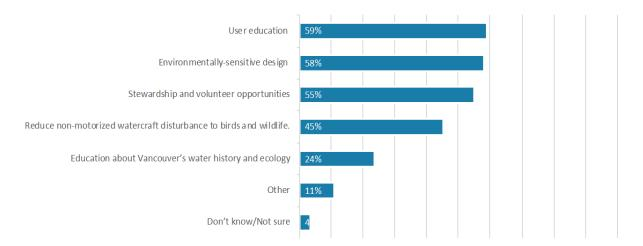
2.3 IMPLEMENTING THE VISION

Participants were invited to provide feedback on preliminary ideas and to add new ideas on how to implement the six draft Directions.

942 respondents provided implementation ideas in the public survey. The responses and key insights are described below by Direction.

DIRECTION: PROTECT AND ENHANCE THE ENVIRONMENT

Roughly an equal number of respondents identified education (59%) and environmentallysensitive design (58%) as the most important action for protecting and enhancing the environment, followed by stewardship and volunteer opportunities and nonmotorized watercraft disturbances to birds and wildlife. Roughly 25% expressed that education about Vancouver's water history and ecology as most important.



OTHER IDEAS

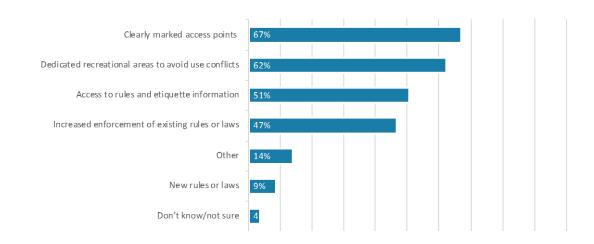
Other comments from the online survey and in-person open houses and community workshops include improving water quality, regulation and enforcement, restricting motorized watercraft / designated areas, restricting moorage and anchoring options, and improved cross-stakeholder collaboration.

- Enforce laws against pollution by oil, chemicals and fecal matter from freighters, motor and sail boats.
- Policy and enforcement of bylaws and laws that improve our waterway cleanliness and make them ecologically viable for the indigenous species to our regions waterways.

- Reduce use of motorized craft in sensitive areas
- Boats moored in False Creek or off Kits Beach are likely a source of pollution. Inspect each boat (holding tank use compulsory) before issuing moorage permit. Also keep anchored boats further away from swimming areas.

DIRECTION: IMPROVE SAFETY

Clearly marked access points (e.g. signage and maps), dedicated recreational areas to avoid use conflicts, and access to rules and etiquette information (e.g. web-based interactive tools) were the top three most highly rated actions for improving safety on water. Increased enforcement of existing rules or laws was the fourth most popular action, with new rules or laws being the lowest ranked action.



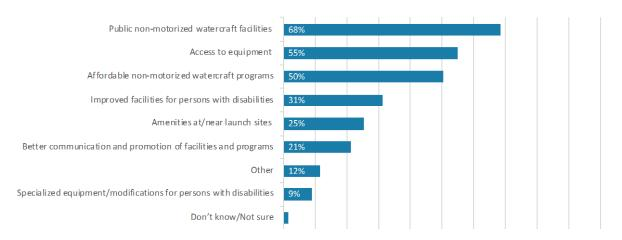
OTHER IDEAS

Additional comments from the online survey and in-person open houses and community workshops highlighted the need for educational programming, emergency services, improved and expanded on water emergency services, increased safety interventions, and the establishment of restricted / designated use areas (12 comments).

- Better education for people new to the marine environment (education)
- Ensure presence of coast guard/rescue organizations (emergency services)
- Water safety training and access to safety/resource equipment (safety)
- Buoys/markers to restrict motorized watercraft. (restricted areas)

DIRECTION: PROVIDE GREATER OPPORTUNITY

Over half of respondents identified public non-motorized watercraft facilities (e.g. docks, clubhouses), access to equipment (e.g. sharing programs) and affordable non-motorized watercraft programs as the top three most important actions that will serve to provide greater opportunity for on water activities. Improved facilities and amenities at/near launch sites were ranked next in terms of importance followed by specialized equipment/modifications for persons with disabilities.



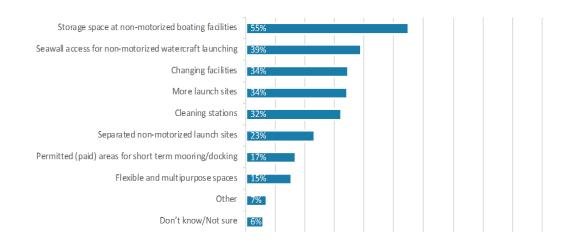
OTHER IDEAS

Additional comments reflect the value respondents' placed on access, storage, amenities, and scenery. Other comments focused on accommodating kiteboarding activities (e.g. a request for a launch site for kiteboarding at Spanish Banks), improving safety standards, parking and storage, upgrading existing clubs, and facilities, expanding educational and family programming, and establishing restricted or designated use areas.

- Give access to all to beach and docks. Ask me to pay a permit for my watercraft, I will (access)
- Warm showers and bathrooms at access points (amenities)
- Storage facilities for kayaks etc. at launching facilities (storage)

DIRECTION: REDUCE BARRIERS

Over half (55%) of respondents felt that storage space at non-motorized boating facilities was the most important action for reducing barriers to on water recreation. Seawall access for non-motorized watercraft launching was the second most important action identified by respondents. Changing facilities and more launch sites were equally identified as the third most important action for reducing barriers. Flexible and multipurpose spaces was ranked least important.



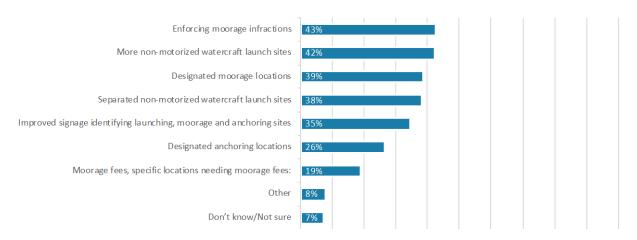
OTHER IDEAS

Additional comments focused on the themes of affordability, issues related to launch-site parking (access, accommodating persons with disabilities, and storage at launch sites), access to gear and equipment, and improvements existing or building new facilities. The Jericho Sailing Club and Vanier were identified as facilities that are currently working well to reduce barriers.

- Funding to ensure low-income individuals have equal access! (affordability)
- Parking / availability to bring watercrafts close to launch site (parking)
- Make waterfront easier to get to for those that don't live near it. For example, how does someone from Marpole get to Locarno Beach? (access)
- Covered outdoor sitting areas to visit in after sports. (facilities)

DIRECTION: INCREASE ACCESS

Nearly an equal number of respondents identified enforcing moorage infractions (43 percent) and more non-motorized watercraft launch sites (42 percent) as the most important actions that would support increased access to the water for non-motorized recreation. Designated moorage locations (ranked as most important by 39 percent of respondents) and separated non-motorized watercraft (38 percent) were nearly equally identified as the second most important actions.



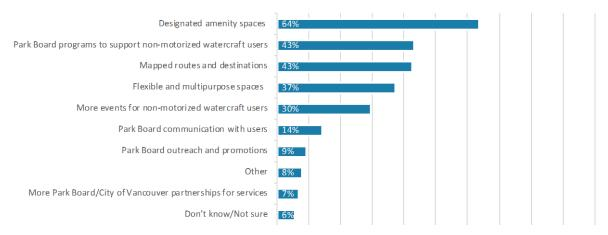
OTHER IDEAS

Additional comments focused on restricting moorage and anchoring, expanding launch site parking, improving and expanding launch sites, and increasing the number of kiteboarding sites.

- Create areas where moorage is NOT allowed and strongly enforce, only allow very temporary moorage in other areas. (restrict moorage)
- Either have reasonable cost parking near launch sites for those transporting their own equipment, or make equipment available at launch sites on a shared or rental basis (launch site parking)
- Higher quality launch sites i.e. docks (improve launch sites)

DIRECTION: FOSTER AND ENCOURAGE COMMUNITY BUILDING

Designated amenity spaces (e.g. equipment storage, changing facilities, sauna) was identified as the most important action by the majority of respondents (64 percent) for fostering and encouraging community building. Park Board programs to support non-motorized watercraft users and mapped routes and destinations were equally identified as the second most important by 43 percent of respondents. Flexible and multipurpose spaces (e.g. rooms for gathering, hosting events, café) was



ranked as the third most important action by 37 percent of respondents.

OTHER IDEAS

Additional comments for this Strategic Direction highlighted the need to consider a mix / range of users, access to gear, amenities (food, shopping, etc.), lessons or other training / education. Other comments focused on increased children's programming, better relationships between users and clubs, and engagement with First Nations. The Jericho Sailing Club and Granville Island were commonly mentioned as places of community gathering.

- Equipment sharing, facilities and education (gear)
- Beach side licenced cafes with public washrooms (amenities)
- Learn to sail programs (lessons)

2.4 OTHER IDEAS

Participants were asked to share their ideas for action. The top themes that emerged include:

IMPROVE LAUNCH SITE AMENTIES (66 COMMENTS): Provide more services at or near launch sites to improve the on water experience such as rentals, storage facilities, food options, rinse stations and saunas.

PHYSICAL ACCESS (49 COMMENTS): Mitigate some of the logistical barriers to getting on water, including affordable parking, adapted sport opportunities, opportunities for all ages, drop off areas, improved transit options, steep stairs, equipment rentals and gear or boat share programs as a means to increase access.

FOSTER PARTNERSHIPS AND IMPROVE RELATIONSHIPS (42 COMMENTS): Support collaboration between clubs, facilities, community centers, users, and the Park Board to promote greater inclusivity.

FACILITIES (41 COMMENTS): Need for new facilities such as public boathouses and upgrades to existing. The Jericho Sailing Club was highlighted as a model for on water facilities and the positive role it plays in on water access, education and community.

ENVIRONMENTAL PROTECTION (40 COMMENTS): Protect the marine environment, and improve water quality, particularly by ending sewage overflow into the storm water system.

LAUNCH / LAND SITES (38 COMMENTS): Need more places and ways to get on and off the water. Ideas include improving beach launch sites, a hop-on / hop-off mode of rental and short term moorage sites, and better kite board access.

GENERAL SUPPORT (37 COMMENTS): General support for the process or the strategy.

INCREASE REGULATION AND ENFORCEMENT (32 COMMENTS): Increase regulation, particularly on which boats can park and where, as well as enforcement of violations and supervision of waterways.

INCREASE USER KNOWLEDGE (29 COMMENTS): Share ways share relevant information with users through education, maps, suggested routes, safety bulletins and signage.

RESTRICT MOTORIZED WATERCRAFT RECREATION (29 COMMENTS): Create restrictions on motorized crafts or areas designated for non-motorized use only.

PUBLIC SAFETY (27 COMMENTS): Enhance safety measures, provide better resource emergency services such as life guard and the coast guard, and provide better support for inexperienced users.

NON-MOTORIZED WATERCRAFT RECREATION FOR ALL 924 COMMENTS): Promote a culture of sharing for non-motorized and motorized users are both a part of Vancouver's waterways.

AFFORDABILITY (18 COMMENTS): Keep access and programming affordable.

INTEGRATE MOTORIZED WATERCRAFT RECREATION (16 COMMENTS): Comments mentioning that whether for pleasure or commerce, motorized boats have a place in Vancouver's waterways.

ON WATER EVENTS (14 COMMENTS): Create on water events including demo days, races, festivals and educational programming.

OTHER (14 COMMENTS): Comments from respondents indicating they do not support this process or strategy or are asking the Park Board to look to other cities such as Chicago and Tsawwassen for examples.

NON-MOTORIZED WATERCRAFT MODE OF TRANSPORTATION (11 COMMENTS): Develop the potential for Vancouver's waterways to be a mode of transportation for residents.

REVIEW REGULATIONS (9 COMMENTS): Watercraft use should not be over-regulated.

ACKNOWLEDGE AND COLLABORATE WITH LOCAL FIRST NATIONS (3 COMMENTS): Inclusion of local First Nations

3 **NEXT STEPS**

The Park Board will use findings from Phase 2 public engagement, along with technical research findings, to develop preliminary *On Water* Directions, Strategies and Actions.

APPENDIX A. ON WATER PHASE 2 SURVEY

On Water – Share your feedback on non-motorized watercraft recreation

The Park Board is developing a Waterway Recreation Strategy to guide future planning relating to non-motorized watercraft activities, including the facilities that support these activities and emerging waterfront opportunities for the next ten years.

Non-motorized watercraft activities include: canoeing, dragon boating, rowing, kayaking, outrigging, small-craft sailing, windsurfing, kite surfing/boarding, and stand-up paddle boarding.

To develop the On Water strategy, the Park Board is undertaking a three-phase engagement process:

In Phase 1, the Park Board heard from 1246 respondents as part of a preliminary survey to identify: what people value most about non-motorized boating activities in Vancouver, which activities they participate in, when and where they participate, and ideas for improving non-motorized boating activities.

We are currently in Phase 2. Today, we want your feedback on the directions we've developed for *On Water*, specifically:

- The Vision and Strategic Directions for *On Water*;
- Ideas to achieve the Vision and Strategic Directions

Your feedback will help us develop and recommend actions to improve non-motorized watercraft experiences and opportunities in Vancouver.

Area 1: Testing Our Vision and Strategic Directions

The *On Water* vision is a forward-looking statement that sets the direction for the goals, strategies and actions that will inform Park Board decisions over the next 20 years.

The vision statement assumes that we are 20 years in the future having successfully implemented the *On Water* Strategy. *Imagine....*

Vancouver's marine environment is treasured as the place for non-motorized watercraft experiences for all.

1. How well do you think this vision captures what "non-motorized watercraft activity" should be in Vancouver's future?

Very well

Fairly Well

Not Well

Not well at all

1b. Why is that? And is the vision missing anything? Please explain what and why:

Using our waterways for non-motorized watercraft activities has long been a part of Vancouver's identity. However, the facilities for these activities and the way service providers support these activities have developed informally over time. The On Water strategy will provide an overarching framework with strategic directions that will guide the delivery of services and non-motorized watercraft experiences into the future.

Area 2: Strategic Directions

2. The draft strategic directions were developed based on public feedback and preliminary research into best practices and precedents from around the world. How important are each of these proposed strategic directions to you?

	Very important	Somewhat important	Not very important	Not at all important
Provide greater opportunity : Vancouver is a place that welcomes, invites, and encourages all				
people to engage in non-motorized watercraft recreation.				
Improve safety: Vancouver is a safe and healthy place to engage in non-motorized watercraft recreation.				
Protect and enhance the environment: Vancouver is a place where planning for non- motorized watercraft recreation focuses on protecting and enhancing the natural environment.				
Foster and encourage community building: Vancouver is a place where people connect and create community through non-motorized watercraft recreation.				
Increase access: Vancouver is a place that balances open access to the water for non-motorized watercraft recreation with necessary restricted access.				
Reduce barriers: Vancouver is a place that provides the necessary facilities, amenities, and services to build capacity for non-motorized watercraft recreation.				

Note: water quality improvement is being dealt with in a separate process by the City of Vancouver's Environmental Services group (see here).

2b. Did we miss anything? Please explain what and why:

2: Implementing our Vision

Following the phase 2 engagement, we will draft strategies and actions that will implement the six strategic directions. To help us develop this content, we would like to know what you think is needed. In this section, we will ask you to select potential items to help achieve the strategic directions.

Provide greater opportunity: Vancouver is a place that welcomes, invites, and encourages all people to engage in non-motorized watercraft recreation.

- 3. In your opinion, which of these items are most important to achieving this strategic direction? Select your top 3.
 - ... Access to equipment (e.g. sharing programs)
 - ... Affordable non-motorized watercraft programs
 - ... Public non-motorized watercraft facilities (e.g. docks, clubhouses)
 - ... Amenities at/near launch sites (e.g. food services, meeting rooms)
 - ... Improved facilities (e.g. docks, ramps) for persons with disabilities
 - ... Specialized equipment/modifications (e.g. seats, paddles) for persons with disabilities
 - ... Better communication and promotion of facilities and programs
 - ... Other:
 - ... Don't know/Not sure

Improve safety. Improving safety means that we create a safe and healthy place to engage with the water through non-motorized watercraft activities.

- 4. In your opinion, which of these items are most important to achieving this strategic direction? Select your top 3.
 - ... Access to rules and etiquette information (e.g. web-based interactive tools)
 - ... Dedicated recreational areas to avoid use conflicts
 - ... Clearly marked access points (e.g. signage and maps)
 - ... Increased enforcement of existing rules or laws
 - ... New rules or laws
 - ... Other:_____
 - ... Don't know/not sure

Protect and enhance the environment. Protecting and enhancing the environment means that we take action to limit impacts and look for ways to restore our terrestrial and marine ecosystems. Note: water quality improvement is being dealt with in a separate process (see details here).

5. In your opinion, which of these items are most important to achieving this strategic direction? Select your top 3.

	User education (e.g. washing watercraft before launching in new waters)
	Environmentally-sensitive design (e.g. naturalized edges, reduced light pollution)
	Reduce non-motorized watercraft disturbance to birds and wildlife.
	Education about Vancouver's water history and ecology
	Stewardship and volunteer opportunities (e.g. Beach clean-up events, adopt-a-beach initiatives)
	Other:
	Don't know/Not sure
create com	munity through non-motorized watercraft recreation.
6. Please ra	ank the following topics, according to In your opinion, which of these items are most important to achieving this strategic direction?
	Flexible and multipurpose spaces (e.g. rooms for gathering, hosting events, café)
	Designated amenity spaces (e.g. equipment storage, changing facilities, sauna)
	- 2 00.6.1.4.0.4.4.1.5.1.4.7.4.4.1.4.1.4.1.4.1.4.1.4.1.4.1.4.1
	Mapped routes and destinations
	Mapped routes and destinations
	Mapped routes and destinations More events for non-motorized watercraft users

... Park Board programs to support non-motorized watercraft users

... Other: _____

... Don't know/Not sure

Increase access. Increasing access means halancing onen access to the water for non-motorized watercraft recreation with necessary restricted

access. For	example, the City of Vancouver manages moorage in False Creek through an agreement with federal authorities. While there is o cost for moorage, permits are required and have time restrictions.
•	opinion, which of these items are most important to achieving this strategic direction? Select your top 3. Designated moorage locations
•••	. Designated anchoring locations
•••	. Enforcing moorage infractions
	. Moorage fees, specific locations needing moorage fees:

- ... Separated non-motorized watercraft launch sites ... More non-motorized watercraft launch sites
- ... Improved signage identifying launching, moorage and anchoring sites
- ... Other:
- ... Don't know/Not sure

Reduce barriers. Reducing barriers means providing the necessary facilities, amenities, services and access to information to build capacity for non-motorized watercraft recreation.

- 8. In your opinion, which of these items are most important to achieving this strategic direction? Select your top 3.
 - ... Storage space at non-motorized boating facilities?
 - ... Changing facilities
 - ... Cleaning stations
 - ... More launch sites
 - ... Permitted (paid) areas for short term mooring/docking
 - ... Seawall access for non-motorized watercraft launching
 - ... Separated non-motorized launch sites
 - ... Flexible and multipurpose spaces (e.g. rooms for meetings, food and beverage services)
 - ... Other:
 - ... Don't know/Not sure

Area 4: Other ideas?

- 9. Do you have any specific ideas for actions or strategies for non-motorized watercraft recreation in Vancouver?
- 10. What other comments would you like to share?

Area 5: About you!

We want to make sure that this process reflects ideas and input from a diversity of people. The following questions help us better understand who has participated in this process. Individual answers are anonymous.

- 1. Do you participate in non-motorized watercraft activities? Please select one
- a. Yes
- b. Not currently, but I used to
- c. Not currently, but I would like to
- 2. Which of the following are your primary activities? *Please select all that apply.*
- a. Canoeing
- b. Dragon Boating
- c. Kayaking
- d. Rowing
- e. Outrigger
- f. Paddle Boarding
- g. Surf Ski
- h. Wind Surfing
- i. Kite Surfing / Boarding
- j. Small Craft Sailing
- k. Other
- 3. Which best describes your relationship to the equipment you use in your primary activities? *Please select one.*
- a. Rent
- b. Own
- c. Use equipment belonging to a club
- 4. What is your postal code?

5. Do you identify as:? Please select one. a. Female b. Male c. Transgender d. None of the above. I identify as
6. On-water activities have historically been important for many indigenous cultures. Do you identify as Indigenous? <i>Please select all that apply</i> . a. Yes, First Nations b. Yes, Metis c. Yes, Inuit
d. No
7. Do you identify as a person with disabilities or limited mobility? Please select one.
a. Yes
b. No
c. Prefer not to say
8. Which one of the following age groups do you fall into?
a. Under 15 years
b. 15-19 yrs
c. 20-29 yrs
d. 30-39 yrs
e. 40-49 yrs
f. 50-59 yrs
g. 60-69 yrs
h. 70-79 yrs.
i. 80 yrs. or over
9.Which best describes your housing situation?
a. Rent
b. Own

40 M/Link hoot describes a second of the constation 2
10. Which best describes your primary mode of transportation?
a. Drive/Car
b. Public Transportation (Bus, SkyTrain, Sea Bus)
c. Bicycle
d. Walk
e. Other
11. How did you hear about the On Water Strategy?
Select all that apply.
a. Direct mail/Notification card
b. Newspaper ad
c. Vancouver.ca website
d. Media article
e. Other website
f. Facebook
g. Twitter
h. Email list
i. Friend (word of mouth)
j. Poster
k. Other (Please specify):
12. Please indicate how much you agree or disagree with each of the following statements:
[level of agreement question on 5 point scale]
The information presented was clear and understandable.
I understand how my input will be used in the process.
I felt that my input would make a difference.
I felt this was a valuable experience.
I had the opportunity to share my view.
I learned something new.
Thank you for taking the On Water survey! This survey will be open until DATE. Please share it with others who may be interested!
To stay involved in On Water, follow us with #VanOnWater and visit the project webpage at www.vancouver.ca/onwater.

APPENDIX B: PUBLIC SURVEY PARTICIPATION

The survey concluded by asking participants to share demographic information. This information helps the Park Board evaluate gain an understanding of the audiences that participated.

PARTICIPATION IN NON-MOTORIZED WATERCRAFT ACTIVITIES

Do you participate in non-motorized watercraft activities?

- 60% indicated Yes
- 23% indicated Not currently, but I used to
- 17% indicated Not currently, but I would like to

PRIMARY ACTIVITIES

Which of the following are your primary activities?

The top five primary activities were as follows:

- 60% indicated kayaking
- 29% indicated canoeing
- 27% indicated paddle boarding
- 22% indicated small craft sailing
- 18% indicated rowing

RELATIONSHIP TO EQUIPMENT USED IN PRIMARY ACTIVITIES

Which best describes your relationship to the equipment you use in your primary activities?

- 40% own equipment
- 36% rent equipment
- 25% use equipment belonging to a club

LOCATION

What is your postal code?

- 85% reported they live in Vancouver, of which 28 percent live in the Northwest, 21 percent in Downtown and the West end, 13 percent in the Northeast, 12 percent in the Southwest and 12 percent in the Southeast.
- The remaining 15% live in communities outside of the City of Vancouver.

GENDER IDENTITY

Do you identify as ...?

- 53% of respondents indicated they identify as male
- 42% of respondents indicated they identify as female
- 5% preferred not to say

INDIGENOUS PEOPLES

Do you identify as Indigenous?

- 90% of respondents indicated that they do not identify as Indigenous
- 6% of respondents indicated that they would prefer not to say
- 2% of respondents identify as First Nations or Metis.

PEOPLE WITH DISABILITIES / LIMITED MOBILITY

Do you identify as a person with disabilities or limited mobility?

- 8% of respondents indicate they identify as a person with disabilities or limited mobility
- 83% of respondents indicate they do not identify as a person with disabilities or limited mobility
- 5% of respondents indicated that they would prefer not to answer the question.

AGE

What is your age?

- 25% of respondents were between the ages of 50 and 59
- 22% of respondents were between the ages of 40 to 49
- 19% of respondents were between the ages of 30 to 39
- 16% of respondents were between the ages of 60 to 69
- 10% of respondents were between the ages of 20 to 29
- 7% of respondents were between the ages of 70 to 79
- 1% of respondents were ages 19 and under

HOUSING TENURE

What best describes your housing situation?

- 67% of respondents own a house
- 33% of respondents rent a house

PRIMARY TRANSPORTATION

Which best describes your primary mode of transportation?

- 43% of respondents indicate they primarily travel by motor vehicle
- 20% of respondents indicate they primarily travel by bus, SkyTrain, or other transit
- 16% of respondents indicate they primarily travel by walking

Appendix C

Appendix C







PHASE 3 ENGAGEMENT

INTRODUCTION

The Vancouver Park Board is exploring ways to improve non-motorized watercraft opportunities throughout city waters. Non-motorized watercraft activities include any on-water recreation activities that involve small watercraft powered by people and other natural elements. *On Water: Vancouver's Waterway Recreation Strategy* will help the Park Board:

- Identify priority areas for developing and managing facilities, infrastructure and programs over the next 10 years, including opportunities for collaborative programming and coordination among service providers
- Identify optimum service levels aligned with facility use and future population growth

- Provide guidance to the Park Board to inform decisions that impact non-motorized watercraft activities, and
- Provide user-friendly resources showing the best place to engage in non-motorized watercraft activities safely.

To develop the *On Water* strategy, the Park Board is undertaking a three-phase engagement process. This Phase 3 Engagement Summary Report summarizes input gathered between May and June 2018 as part of Phase 3 of the *On Water* strategy. Phase 3 was designed to gather public and stakeholder input on three main components of the strategy: Directions, Strategies and Actions.

What follows is a summary of what we did and heard in Phase 3 – gathered through multiple public engagement methods.





WHAT WE DID SUMMARY

As part of the public engagement process in Phase 3, the public and members of key groups and organizations were invited to participate and provide input in the following ways:

- Survey (available online and at events)
- Three drop-in Open Houses and Community Workshops
- Three Pop Up Open Houses

In addition, the Park Board held stakeholder meetings with the *On Water* Advisory Committee, Regulatory Working Group, and Staff Working Group.





The Park Board promoted Phase 3 activities through local media, email invitations, partner organizations and posters. Over 50 organizations were invited to send representatives to attend the community workshops and to complete the online survey. To ensure broad representation, organizations were identified as potential stakeholders in Phase 1 using multiple criteria, including geographic reach, area of interest and knowledge, and participation in relevant engagement events.





WHO WE REACHED





respondents





50+ organizations were communicated with in Phase 3



WHAT WE HEARD SUMMARY

PUBLIC SURVEY

From May 21 to July 2, 2018, a total of 487 people responded to the survey while 409 people provided specific input and feedback on the draft Strategies and Actions. Respondents were asked to prioritize the Actions and to provide any comments, suggestions or ideas.

The top Strategies and Actions prioritized by participants as a high priority are listed in the tables below.

proposed Actions capture what they'd like to see for non-motorized watercraft recreation in the future "Very well", and "Fairly well" while a minority of respondents (12%) indicated that the proposed actions capture their aspirations "Not well", and "Not well at all". Respondents also provided additional comments that indicated that the proposed Actions mainly reflect their values and priorities yet there is a critical need for more infrastructure and facilities to support non-motorized watercraft opportunities.

Overall, the majority of respondents (80%) indicated that the

1. DIRECTION: CREATE GREATER OPPORTUNITY

Respondent comments focused on expanding existing or creating new storage and maintenance facilities, creating more water recreation opportunities for all ages and abilities, and improving safety through public education and awareness efforts.

Strategy	Top Action
Develop and support programs and services for diverse activities and all users.	Include a diversity of non-motorized watercraft recreation uses and activity types at all new facilities
Provide facilities that serve all users	Complete facility assessments of existing facilities, docks, and launch points
Share information to enhance the quality and diversity of on-water experiences	Clearly define and communicate best areas for specific non-motorized watercraft activities



2. DIRECTION: IMPROVE SAFETY

Respondent comments highlighted the need for improved bylaw enforcement and increased public safety education for all users

Strategy	Top Action
Clearly communicating and sharing information necessary for safe non-motorized watercraft recreation	Provide signage at Park Board facilities with safety information about both water and site conditions were the highest priority Action
Minimize conflicts between users	Encourage limiting and designating specific motorized boat anchoring and mooring areas within False Creek and Kitsilano Beach to create more space for non-motorized watercraft activities
Support greater enforcement of marine reactions	Initiate more formal, ongoing coordination and collaboration with regulatory partners to better manage local motorized, and non-motorized water uses

3. DIRECTION: PROTECT AND ENHANCE THE ENVIRONMENT

Respondent comments focused on the need to improve water quality and manage sources of water contamination.

Strategy	Top Action
Support remediation, enhancement, and protection of marine and shoreline habitat	Promote enhancement and restoration of the shoreline in key locations
Encourage and support environmental stewardship	Support the continued work to eliminate combined storm water and sanitary sewer overflows, to improve local water quality

.



4. DIRECTION: FOSTER AND ENCOURAGE OPPORTUNITIES TO SOCIALIZE AND BUILD COMMUNITY

Respondent comments focused on fostering more opportunities to socialize and build community by creating more accessible and inclusive facilities, and developing and supporting more community-based events, destinations and amenities.

Strategy	Top Action
Expand partnerships with and among stakeholders as a key to implementation	Encourage and support an On Water User Group to promote collaboration with the Park Board and partners
Provide opportunities for engagement and creating community	Support accommodating multiple, compatible non-motorized watercraft uses at shared facilities to encourage interaction between diverse users

5. DIRECTION: INCREASE PHYSICAL ACCESS TO THE WATER

Respondent comments focused on increasing physical access to the water by maintaining free public access, creating more launch sites, and improving connectivity to parking and public transportation.

Strategy	Top Action
Increase access points for non-motorized watercraft throughout Vancouver's water edge	Consider accessibility by multiple modes of transportation when creating new and improved waterfront facilities





COMMUNITY WORKSHOP

At the three Community Workshops, 38 people participated. Participants commented on what they liked and did not like about each of the five Directions and associated Strategies and Actions, identified areas for improvement, and prioritized the Strategies and

Actions. What we heard in terms of what people "liked" and highly prioritized and were "concerned" about is summarized below. Across all Directions, participants were largely supportive of the Strategies and Actions.

1. DIRECTION: CREATE GREATER OPPORTUNITY

Develop and support programs and services for diverse activities and all users: Participants indicated they "liked" and highly prioritized: "Include and support diverse and affordable recreational programs for all ability levels". Participants indicated they were "concerned" about "Encourage clubs operating out of Park Board facilities to offer equipment sharing programs to reduce the individual cost of equipment".

Provide facilities that serve all users: Participants indicated they "liked" and highly prioritized: "Complete facility assessments of existing facilities, docks, and launch points, including evaluations for universal accessibility to establish priorities for maintenance and

improvement". Participants indicated they were "concerned" about "Support opportunities for on-water destinations such as floating platforms or cafes accessible by water".

Share information to enhance the quality and diversity of on-water experiences: Participants indicated they "liked" and highly prioritized: "Support the development of an online interactive map and web-based resources for non-motorized watercraft users" and "Provide attractive and informative user maps at water access points". Participants indicated they were "concerned" about "Clearly define and communicate the best areas for specific non-motorized watercraft activities".

2. DIRECTION: IMPROVE SAFETY

Clearly communicating and sharing information necessary for safe non-motorized watercraft recreation: Participants indicated they "liked" and highly prioritized: ""Provide signage at Park Board facilities with safety information about both water and site conditions".

Minimize conflicts between users: Participants indicated they "liked" and highly prioritized: "Encourage developing a formal On Water Safety Collaboration Group that convenes on a regular basis to discuss ongoing safety concerns and communication among users and user groups to reduce conflicts and share information about

user needs" and "Encourage limiting and designating specific motorized boat anchoring and mooring areas within False Creek and Kitsilano Beach to create more space for non-motorized watercraft activities (e.g., Alder Bay)".

Support greater enforcement of marine regulations: Participants indicated they "liked" and highly prioritized: "Initiate more formal, ongoing coordination and collaboration with regulatory partners to better manage local motorized, and non-motorized water uses."



3. DIRECTION: PROTECT AND ENHANCE THE ENVIRONMENT

Support remediation, enhancement, and protection of marine and shoreline habitat: Participants indicated that they "liked" and highly prioritized: "Promote enhancement and restoration of the shoreline in key locations".

Encourage and support environmental stewardship: Participants indicated that they "liked" and highly prioritized: "Support the continued work to eliminate combined storm water and sanitary sewer overflows, to improve local water quality".

4. DIRECTION: FOSTER AND ENCOURAGE OPPORTUNITIES TO SOCIALIZE AND BUILD COMMUNITY

Expand partnerships with and among stakeholders as a key to implementation: Participants indicated they "liked" and highly prioritized: "Encourage and support an On Water User Group, to promote collaboration with the Park Board and partners". Participants indicated they were "concerned" about "Review and update agreements with stakeholder groups and regulatory partners as needed to clarify responsibilities, accountability, equity, and financial responsibilities."

Provide opportunities for engagement and creating community: Participants indicated they "liked" and highly prioritized: "Support accommodating multiple, compatible non-motorized watercraft uses at shared facilities to encourage interaction between diverse users". Participants indicated they were "concerned" about "Consider both residents and tourists when developing new waterbased recreation opportunities, recognizing the benefits of non-motorized watercraft tourism."

5. DIRECTION: INCREASE PHYSICAL ACCESS TO THE WATER

Increase access points for non-motorized watercraft throughout Vancouver's water edge: Participants indicated they "liked" and highly prioritized: "Consider accessibility by multiple modes of

transportation when creating new and improved waterfront facilities.

NEXT STEPS

The engagement findings from all 3 phases, along with analysis and research will guide the *On* Water strategy that will be presented to Park Board Commissioners for consideration in 2019.



PHASE 3 ENGAGEMENT SUMMARY

1 WHAT WE DID	11
2 WHAT WE HEARD	17
APPENDIX A: PUBLIC SURVEY	56
APPENDIX B: PUBLIC SURVEY PARTICIPATION	56

1 WHAT WE DID

1.1 OVERVIEW

Vancouver benefits from many unique opportunities for on-water recreation. False Creek, Coal Harbour, Jericho and Spanish Banks as well as the other waters and beaches along English Bay are spectacular on-water playgrounds thanks to the scenic vistas of Stanley Park, the skyline and North Shore mountains beyond.

The Vancouver Board of Parks and Recreation (Park Board) and the City of Vancouver have long provided non-motorized watercraft access for both local and regional residents. Over time levels of investment have varied in facility maintenance and partnerships without a larger strategic vision. This has resulted in varying levels of facility quality, public access, and engagement with stakeholders.

The Park Board is using *On Water: Vancouver's Waterway Recreation Strategy* to better understand and enhance the public's use of and access to non-motorized, water recreation opportunities. We will use a public engagement, research and data informed process to provide clarity on existing uses, needs and opportunities and to guide future planning of non-motorized recreation, facilities and emerging waterfront opportunities.

To develop the *On Water* strategy, the Park Board began public outreach and engagement in the summer 2017, with the aim to complete the strategy by 2018. This report summarizes what we did and what we heard during Phase 3 public engagement.







1.2 ENGAGEMENT PROCESS

SUMMER 2017

In Phase 1, the Park Board heard from 1246 respondents that helped identify what people value most about non-motorized watercraft activities in Vancouver, which activities they participate in, when and where they participate, and ideas for improving non-motorized watercraft activities.

WINTER 2018

In Phase 2, the Park Board drafted and tested a proposed Vision and Directions. The draft Vision and Directions were developed based on public, staff, stakeholder and technical input. The Park Board heard from 942 survey respondents and approximately 100 participants at three Community Workshops and Open Houses. Based on public engagement, the team clarified and refined the Vision and Directions to form the foundation of the *On Water* strategy.



The draft Vision is: Vancouver's marine environment is celebrated as THE place for non-motorized watercraft experiences for all.

outcomes. The draft Strategies and Actions were developed based on public, staff, stakeholder and technical inputs.

SPRING 2018

In Phase 3, the Park Board heard from and sought public and key stakeholder feedback on the draft Strategies and Actions.

Each Action was categorized according to the degree of responsibility the Park Board has to implement:

- Park Board Lead Actions Actions that the Park Board has jurisdiction to implement.
- Park Board Enabled Actions Actions that the Park Board can implement with collaboration and partnerships.
- Park Board Supported Actions Actions that the Park Board can support and advocate for implementation.

The draft Directions are:

- 1. Create Greater Opportunity
- 2. Improve Safety
- 3. Protect and Enhance the Environment
- 4. Foster and Encourage Opportunities to Socialize and Build Community
- 5. Increase Physical Access to the Water

To achieve the overall Vision and each of the five Directions, the team developed Strategies and Actions focused on attainable

1.3 PHASE 3 ENGAGEMENT

PUBLIC SURVEY

The Park Board designed and administered a public survey during Phase 3 to invite input and feedback on the Strategies and Actions. The survey was live from May 21 to July 2, 2018 and was available in English and Chinese.

The survey was promoted through English and Chinese posters at all 26 Community Centres, the Heather and Burrard Civic Marinas, and the Jericho Sailing Centre and the Boating Welcoming Centre, an *On Water* social media campaign, including through Facebook

advertisements, Talk Vancouver and emails to Park Board listservs and organizations.

ADVISORY COMMITTEE MEETING

In Phase 1, the Park Board formed an *On Water* External Advisory Committee with representatives from a diverse range of community experts. The advisory group meets in each phase to help guide the development of the strategy. During Phase 3, Park Board staff met with the Advisory Committee on May 2, 2018 to gather their input and feedback on the Strategies and Actions and engagement



process. The Park Board hosted two additional meetings with regulatory partners and staff members to discuss the Strategies and Actions.

OPEN HOUSES AND COMMUNITY WORKSHOPS

Three drop-in Open Houses and Community Workshops were held between May 30 and June 21, 2018.

The purpose of the events were to:

- Increase awareness about the On Water strategy;
- Report back on what we heard during Phase 2 engagement and how we reflected feedback;
- Discuss the draft Strategies and Actions and help prioritize feedback;
- Gather feedback and encourage participants to complete the online survey; and
- Build trust with community groups and on water users.

The three events were:

- 1. Creekside Community Centre, Wednesday, May 30th from 5:00pm to 8:00pm
- 2. Jericho Sailing Centre, Saturday, June 9 from 11:00 to 2:00pm
- 3. False Creek Community Centre, Thursday, June 21 from 5:00pm to 8:00pm

The three events were hosted in a similar format -- with the first hour dedicated to a public drop-in Open House and the remaining two hours dedicated to a facilitated Community Workshop.

At the Open Houses, participants were invited to review information displays that provided an overview of the project, what we heard in Phases 1 and 2, and the draft Vision, Directions,

Strategies and Actions for consideration in Phase 3. Participants were also asked to participate in a participatory budgeting activity on the eleven Strategies, to identify how people would allocate their resources on the draft strategies. Park Board and the consultant team were present at all events.

At the Community Workshops, participants sat in small groups with a table facilitator. Staff opened with a brief presentation on the *On Water* strategy process, a summary of the Vision, Directions and Strategies, and results from Phases 1 and 2. An event facilitator then explained the group exercises. Participants took part in three to four rounds of discussions on different Directions.

For each Direction, participants engaged in the following two exercises:

- 1. Exercise 1: Identifying Support and Concerns
 - What do you like about the recommendations and why?
 - What are you concerns about the recommendations and why?
 - What could be improved?
- 2. Exercise 2: Prioritizing Actions
 - Prioritize which actions are most important to achieving the overall Vision and Directions?
 - Do you have any additional comments, ideas or suggestions to add?

Over 38 people attended both the Open Houses and Community Workshops. Participants from a diversity of groups and interests attended the events.



POP UP ENGAGEMENT

The Park Board attended three events and hosted pop-up engagement between May 14 and June 8, 2018 to engage with community members at on water activities

The three Pop Up events were:

- 1. MEC Paddlefest Jericho Beach, Saturday, June 16, 10am to 3pm
- 2. Concord Pacific Dragon Boat Festival False Creek, Friday, June 22 Sunday June 24th
- 3. MEC Big Chop Race Vanier Park, Thursday, June 28, 6pm to 8pm


Park Board engaged with over 1000 people at the three Pop Up events



2 WHAT WE HEARD

During Phase 3, hundreds of comments were gathered at the public Open Houses and Community Workshops and in the public survey.

The Phase 3 engagement results are summarized by public engagement method. This input will be used to refine and finalize the Vision, Directions, Strategies and Actions.









2.1 PUBLIC SURVEY

From May 21 to July 2, 2018, a public survey (using the TalkVancouver platform) gathered feedback and ideas from Vancouver residents. The survey included both open ended questions and prioritization questions.

A total of 487 respondents completed the demographic questions in the online and paper surveys. Of those, 409 respondents answered the policy content questions, sharing their feedback and ideas on each of the five Directions and associated Strategies and Actions. Hundreds of open-ended responses captured and 'coded' during analysis.

For each Strategy, respondents ranked the associated Actions from most to least important. While some actions have been ranked lower than others, this does not mean an action is necessarily low priority or not important.

The following sections provide a summary of what we heard.



DIRECTION: CREATE GREATER OPPORTUNITY

STRATEGY 1: DEVELOPING AND SUPPORTING PROGRAMS AND SERVICES FOR DIVERSE ACTIVITIES AND ALL USERS

Actions

Overall, respondents ranked "Include diverse and affordable recreation" as the highest priority.

"Encourage equipment share programs",
"Expand learn-to-paddle programs, "Explore
opportunities for the Leisure Access Program"
and "Encourage equipment sharing from clubs"
were all prioritized similarly by respondents
while "Support food services" was ranked lower.

Strategy 1 Prioritized Actions

This graph outlines respondents' prioritization of each Action, in order of percentage of "Highest Priority" respondents.

Include a diversity of non-motorized watercraft recreation uses and activity types at all new facilities. (Park Board Lead Actions)

Include and support diverse and affordable recreational programs for all ability levels (Park Board Lead Actions).

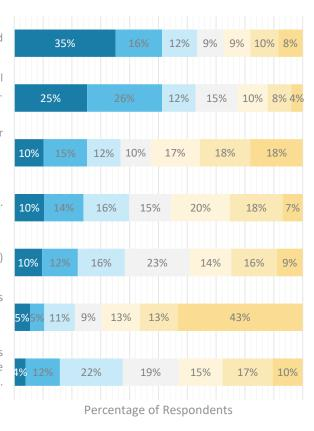
Encourage clubs operating out of Park Board facilities to offer equipment sharing programs to reduce the individual cost of equipment (Park Board Supported Action).

Encourage equipment share programs for multiple non-motorized watercraft activities (Park Board Enabled Action).

Expand programming dedicated towards learn-to-paddle programs for all ages and abilities. (Park Board Lead Action)

Support opportunities for food services at key launch sites (Park Board-Enabled Action).

Explore opportunities for the Park Board's Leisure Access Program (reduced program costs based on need) to include non-motorized watercraft recreation programming (Park...



■1 - Highest Priority ■2 ■3 ■4 ■5 ■6 ■7 - Lowest Priority



DIRECTION: CREATE GREATER OPPORTUNITY

STRATEGY 2: PROVIDING FACILITIES THAT SERVE ALL USERS

"Facility assessments" was the highest priority Action as ranked by respondents, receiving the most "Highest Priority" votes and highest weighted average ranking.

Ranked by weighted average, the next priorities for respondents were "New and improved public facilities and programming",

"Amenities in new developments" and "Universally accessible design", which respondents ranked similarly. "On-water destinations" was a lower priority for respondents, with over 50% of respondents ranking it as the lowest priority of the provided Actions.



Strategy 2 Prioritized Actions

This graph outlines respondents' prioritization of each Action, in order of percentage of "Highest Priority" respondents.

Complete facility assessments of existing facilities, docks, and launch points, including evaluations for universally accessibility to establish priorities for maintenance and...

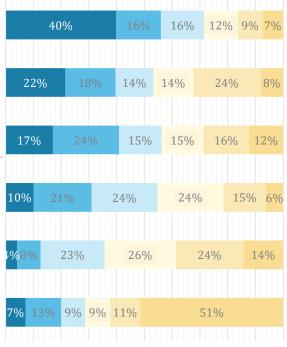
Support amenities for non-motorized watercraft in new waterfront developments. (Park Board Supported Actions)

Consider opportunities to provide new and improved public facilities and programming that supports non-motorized watercraft recreation. Seek opportunities to...

Integrate universally accessible design in new and existing improvement projects at facilities and docks (Park Board Lead Actions).

Highlight universal accessibility in facility operations maintenance programs to specifically maintain accessibility throughout the life of the facilities. (Park Board Lead...

Support opportunities for on-water destinations such as floating platforms or cafes accessible by water. (Park Board Supported Actions)



Percentage of Respondents

■1 - Highest Priority ■2 ■3 ■4 ■5 ■6 - Lowest Priority

Actions



DIRECTION: CREATE GREATER OPPORTUNITY

STRATEGY 3: SHARING INFORMATION TO ENHANCE THE QUALITY AND DIVERSITY OF ON-WATER EXPERIENCES

Respondents ranked "Define and communicate best areas" as the highest priority Action, followed by "Create on-water 'trail maps'".

"Provide attractive and informative user maps" received the third highest weighted average with 44% of respondents selecting it as their second or third priority.

Strategy 3 Prioritized Actions

This graph outlines respondents' prioritization of each Action, in order of percentage of "Highest Priority" respondents.

Clearly define and communicate the best areas for specific non-motorized watercraft activities. (Park Board Lead Actions)

Create on-water "trail maps" that illustrate potential routes for all levels and abilities. (Park Board Lead Actions)

Collect non-motorized watercraft use data to better understand the type and amount of local motorized and non-motorized watercraft activity. (Park Board Lead...

Foster a greater understanding of the population's current and historical use of local waterways, and their ecology. Including before and during colonialism, and...

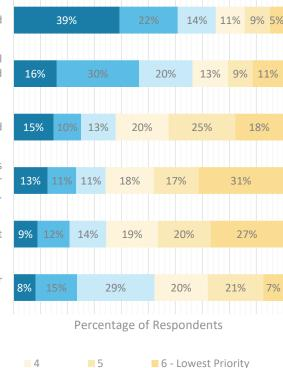
Support the development of an online interactive map and web-based resources for non-motorized watercraft users.(Park Board Supported Action)

Provide attractive and informative user maps at water access points. (Park Board Lead Action)

2

3

■ 1 - Highest Priority



\ctions



DIRECTION: CREATE GREATER OPPORTUNITY

ADDITIONAL COMMENTS

Of the 409 survey respondents who responded to the Strategies and Actions related to Direction: Create Greater Opportunity, 108 provided additional comments.

Respondents highlighted different ways to create greater opportunity by expanding existing or creating new storage and maintenance facilities (11 comments), creating more water recreation opportunities for all ages and abilities, in particular for new users, children and youth through school programs (11 comments), enabling new and emerging recreation opportunities

such as kiteboarding and surf parks (8 comments), increasing physical access to the water through more launch sites and parking (7 comments), and reducing equipment rental costs (7 comments).

Other common suggestions included the need for greater public safety education and awareness (10 comments) and more maps and user information (10 comments). Some wanted a survey design that allowed respondents to indicate the degree to which they prioritize or not prioritize the Actions (9 comments).

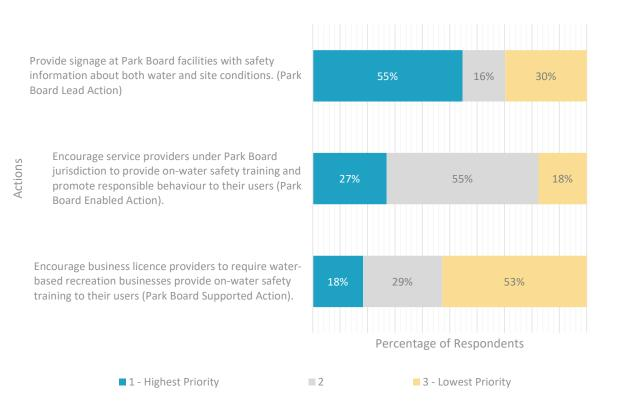


STRATEGY 4: CLEARLY COMMUNICATING AND SHARING INFORMATION NECESSARY FOR SAFE NON-MOTORIZED WATERCRAFT RECREATION

"Provide signage" was ranked by respondents as the highest priority Action for this strategy, followed by "Encourage safety training by service providers" and "Encourage business licence providers".

Strategy 4 Prioritized Actions

The graph outlines respondents' prioritization of each Action, in order of percentage of "Highest Priority" respondents.





STRATEGY 5: MINIMIZE CONFLICT BETWEEN USERS

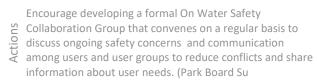
"Encourage limiting and designated specific motorized boat areas" was ranked by respondents as the highest priority Action for this strategy with almost 60% of respondents selecting it as their highest priority.

"Encourage developing an On Water Safety Collaboration Group" and "Advocate for special provisions in water-based event permits" were ranked second and third as priority Actions by respondents.

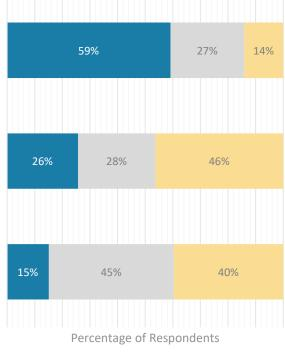
Strategy 5 Prioritized Actions

This graph outlines respondents' prioritization of each Action, in order of percentage of "Highest Priority" respondents.

Encourage limiting and designating specific motorized boat anchoring and mooring areas within False Creek and Kitsilano Beach to create more space for non-motorized watercraft activities (e.g., Alder Bay). The program should consider seasonal, short, and



Advocate for special provisions in water-based event permits that temporarily prioritizes the use of specific areas for non-motorized watercraft events and limits use by other water users in False Creek. (Park Board Supported Action)



■ 1 - Highest Priority

2

3 - Lowest Priority

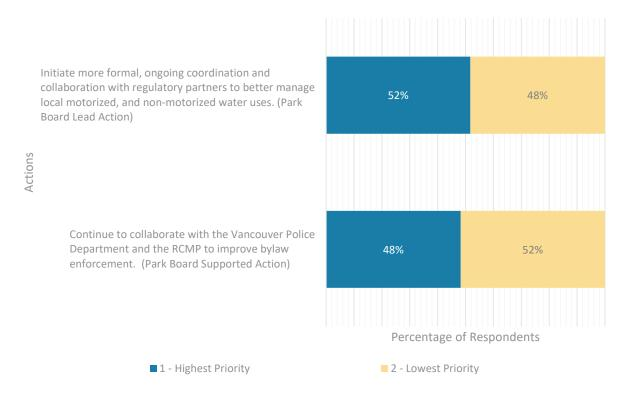


STRATEGY 6: SUPPORT GREATER ENFORCEMENT OF MARINE REGULATIONS

Slightly more respondents prioritized "Initiate formal coordination and collaboration with regulatory partners" over "Continue collaboration with Vancouver Police Department and RCMP".

Strategy 6 Prioritized Actions

This graph outlines respondents' prioritization of each Action, in order of percentage of "Highest Priority" respondents.





ADDITIONAL COMMENTS

409 survey respondents answered the Strategies and Actions questions related to Direction: Improve Safety, 87 of which provided additional comments.

Respondents highlighted the critical need for improved bylaw enforcement (21 comments) and public safety education for all users to reduce unsafe watercraft behaviour (20 comments).

Respondents also indicated concerns about the enforcement of motorized watercraft activities, including wanting more moorage and launch sites or more rules and restrictions in False Creek (8 comments).



DIRECTION: PROTECT AND ENHANCE THE ENVIRONMENT

STRATEGY 7: SUPPORTING REMEDIATION, ENHANCEMENT, AND PROTECTION OR MARINE AND SHORELINE HABITAT

Respondents indicated mixed priorities regarding the Actions for this Strategy. "Promote shoreline enhancement and restoration" was selected as the "Highest Priority" by the greatest number of respondents. This was followed by "Design facilities with environmentally sensitive design practices" (note that this action also received a large number of low-priority votes).

However, "Create more naturalized areas" received the highest weighted average, followed by "Promote shoreline enhancement and restoration" then "Support actions to increase fish and wildlife protection.



Strategy 7 Prioritized Actions

This graph outlines respondents' prioritization of each Action, in order of percentage of "Highest Priority" respondents.

Promote enhancement and restoration of the shoreline in key locations, e.g. through the Green Shores certification program, a rating system for restored shoreline ecosystems. (Park Board Lead Action)

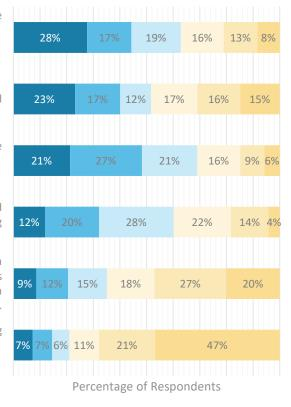
Design new public waterfront facilities and docks using environmentally-sensitive design practices.. (Park Board Lead Action)

Create more naturalized areas and wetlands to enhance biodiversity and improve water quality.. (Park Board Lead Action)

Support and guide actions that will increase fish and wildlife protection, including migratory birds, along Vancouver's waterfront. (Park Board Enabled Action)

Support the development of a shoreline grading system based on the ecological sensitivity of Vancouver's riparian and nearshore habitat. This grading system would inform the siting and management of new...

Support new policies that require environmental carrying capacity studies for proposals to expand or develop new marinas. (Park Board Lead Action)







DIRECTION: PROTECT AND ENHANCE THE ENVIRONMENT

STRATEGY 8: ENCOURAGING AND SUPPORTING ENVIRONMENTAL STEWARDSHIP

Respondents ranked "Support eliminating combine storm water and sanitary sewer outflows" as the highest priority Action with almost 50% of respondents selecting it as their Highest Priority.

Overall, "Provide water-based marks/signage" had the second highest weighted average from respondents, followed by "Provide educational information and on-site resources".

"Develop a beach stewardship program" received the second-most "Highest Priority" votes from respondents but had the fourth highest weighted average due to more low priority votes than the Actions above.



Strategy 8 Prioritized Actions

This graph outlines respondents' prioritization of each Action, in order of percentage of "Highest Priority" respondents.



Develop a beach stewardship program as part of the Park Board's park steward initiative to enhance Vancouver's waterfront environment. (Park Board Lead Action)

Provide water-based markers/signage to identify environmentally sensitive areas and encourage safe and respectful activity that does not disrupt or damage wildlife habitat. (Park Board Lead Action)

Provide educational information (e.g. wash watercraft before launching in new waters), and on-site resources (e.g. convenient waste receptacles) for users to help protect the environment and reduce pollution at launch...

Consider working with non-government partners to enhance broader water-based environmental public education initiatives. (Park Board Enabled Action)



■ 1 - Highest Priority

2

3

■4 ■ 5 - Lowest Priority



DIRECTION: PROTECT AND ENHANCE THE ENVIRONMENT

ADDITIONAL COMMENTS

409 survey respondents answered the Strategies and Actions questions related to Direction: Protect and Enhance the Environment, 80 of which provided additional comments.

Respondents expressed general support for the Strategies and Actions (18 comments). Respondents highlighted the importance of managing water contamination from boats and sewage outflows (16

comments) and improving water quality (9 comments). Additional comments supported stricter bylaw enforcement (6 comments), balancing human access with the preservation of natural areas (5 comments), limiting human activity to shorelines (5 comments) and increasing public education and awareness of on water ecosystems (5 comments).



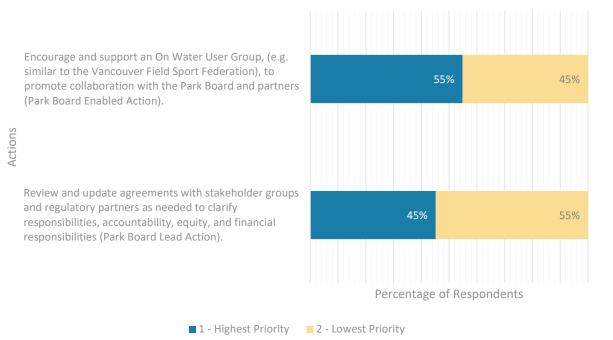
DIRECTION: FOSTER AND ENCOURAGE OPPORTUNITIES TO SOCIALIZE AND BUILD COMMUNITY

STRATEGY 9: EXPANDING PARTNERSHIPS WITH AND AMONG STAKEHOLDERS AS A KEY TO IMPLEMENTATION

More respondents selected the Action to "Encourage and support an On Water User Group" as a priority over "Review and update agreements with stakeholder groups/regulatory partners".

Strategy 9 Prioritized Actions

This graph outlines respondents' prioritization of each Action, in order of percentage of "Highest Priority" respondents.





DIRECTION: FOSTER AND ENCOURAGE OPPORTUNITIES TO SOCIALIZE AND BUILD COMMUNITY

STRATEGY 10: PROVIDING OPPORTUNITIES FOR ENGAGEMENT AND CREATING COMMUNITY

Respondents had a slight preference for "Support accommodated multiple uses at shared facilities" as the highest priority over "Consider both residents and tourists".

"Consider opportunities for public/private partnerships" was ranked as a third priority.



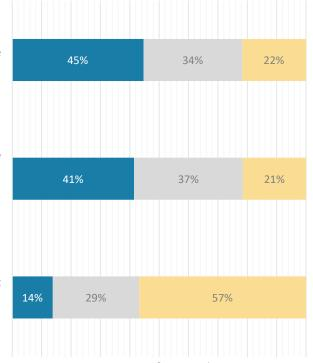
Strategy 10 Prioritized Actions

This graph outlines respondents' prioritization of each Action, in order of percentage of "Highest Priority" respondents.

Support accommodating multiple, compatible nonmotorized watercraft uses at shared facilities to encourage interaction between diverse users (Park Board Enabled Action).

Consider both residents and tourists when developing new water-based recreation opportunities, recognizing the benefits of non-motorized watercraft tourism (Park Board Lead Action).

Consider opportunities for public/private partnerships that facilitate connection to the water and other watercraft users (Park Board Enabled Action)



Percentage of Respondents

■1 - Highest Priority ■2 ■3 - Lowest Priority



DIRECTION: FOSTER AND ENCOURAGE OPPORTUNITIES TO SOCIALIZE AND BUILD COMMUNITY

ADDITIONAL COMMENTS

409 survey respondents answered the Strategies and Actions questions related to Direction: Increase Physical Access to the Water, 59 of which provided additional comments.

Many respondents highlighted the importance of creating more inclusive facilities and water recreation opportunities (8 comments),

more community-based events, and improved destinations and amenities (6 comments). Others indicated concern about public-private partnerships (6 comments) and identified the need to reduce financial barriers to water recreation (5 comments).



DIRECTION: INCREASE PHYSICAL ACCESS TO THE WATER

STRATEGY 11: INCREASING ACCESS POINTS FOR NON-MOTORIZED WATERCRAFT THROUGHOUT VANCOUVER'S WATER EDGE

The action "Consider accessibility by multiple modes of transportation" was ranked by respondents as the highest priority.

"Consider the need for temporary drop-off and storage areas" had the second highest weight average overall, ahead of "Consider

designated launch areas" despite receiving less votes as the "Highest Priority". This is because more respondents considered "Designated launch areas" to be a low priority action than "Temporary drop-off and storage areas".



Strategy 11 Prioritized Actions

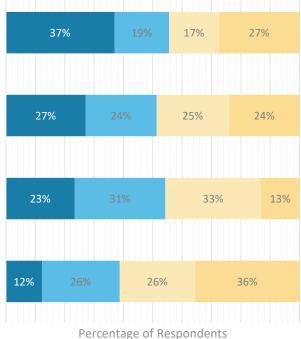
This graph outlines respondents' prioritization of each Action, in order of percentage of "Highest Priority" respondents.

Consider accessibility by multiple modes of transportation when creating new and improved waterfront facilities (Park Board Lead Action).

Consider providing designated launch areas, at Park Board managed beaches. (Park Board Lead Action)

Consider the need for temporary drop-off and storage areas for non-motorized watercraft at existing and new facilities and launch points, and expand where possible (Park Board Lead Action).

Consider providing and regulating dedicated space for shortterm moorage and storage of non-motorized watercraft at key destinations on the water. (Park Board Lead Action)



■ 1 - Highest Priority

2

3

4- Lowest Priority



DIRECTION: INCREASE PHYSICAL ACCESS TO THE WATER

ADDITIONAL COMMENTS

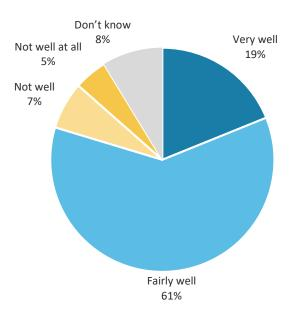
409 survey respondents answered the Strategy and Actions questions related to Direction: Increase Physical Access to the Water, 66 of which provided additional comments.

Many respondents supported the need to increase physical access to the water by maintaining free public access (12 comments), creating more launch sites (11 comments), and creating connectivity through parking and public transportation access. Other respondents indicated the need for secure storage facilities near beaches and waterways, as many residents lack storage space in their homes and lack capacity to transport watercrafts (8 comments), and the need for accessible facilities for persons with disabilities (3 comments).



PROPOSED ACTIONS LEVEL OF SUPPORT

Respondents were asked to indicate how well the proposed actions capture their aspirations. **This graph** illustrates the percentage of respondents who felt the proposed actions captured their aspirations very well, fairly well, not well, not well at all and those who didn't know.



The majority of respondents (80%) indicated that the proposed actions capture their aspirations "Very well", and "Fairly well" while a minority of respondents (12%) indicated that the proposed actions capture their aspirations "Not well", and "Not well at all". The remainder answered "Don't know".

Of the 487 respondents that answered this question, 182 provided detailed open-ended responses. Overall respondents indicated that the proposed actions reflect their priorities (40 comments), but there is a need for more storage facilities, launch sites and facilities (23 comments), improved environmental protection and restoration efforts along Vancouver's shoreline (20 comments) and improved public safety and education (17 comments). Others indicated the actions need to be more specific (22 comments) and there needs to be greater access to the water (17 comments). Additional comments expressed concerns about the survey such as length and clarify of questions (13 comments).



OTHER IDEAS

121 survey respondents shared ideas for *On Water* Strategies and Actions.

The most common ideas were: leveraging existing and building new partnerships with stakeholders to achieve the desired directions (12 comments) and ensuring safety through education (11 comments). Many respondents indicated the importance of infrastructure to improve non-motorized watercraft recreation, such as storage facilities (12 comments), launch sites (7 comments) and launch site amenities (8 comments).

Other ideas included easier access to equipment through rentals and equipment sharing (11 comments) and more programming that is inclusive of people of all ages, abilities and income levels (9 comments). Participants highlighted the Jericho Sailing Club as a successful example of a facility that provides storage and accessible programming (5 comments).



2.2 COMMUNITY WORKSHOP

Three community workshops were hosted on May 30, June 9, and June 21. Participants provided input at small table discussions on the five Directions and Strategies and Actions, discussed their preferences for the Strategies and Actions and their priority Actions

Below is a summary of what we heard. For each Direction, participants were asked to use green sticky dots to indicate Actions they "liked" and red sticky dots to indicate Actions they were "concerned" about. Participants were also asked to prioritize the Actions. The following sections outline participants' number of "likes" and "dislikes" for the Actions, priority Actions and comments.









DIRECTION: CREATE GREATER OPPORTUNITY

STRATEGY 1: DEVELOPING AND SUPPORTING PROGRAMS AND SERVICES FOR DIVERSE ACTIVITIES AND ALL USERS

Overall, respondents ranked "Include a diversity of non-motorized watercraft recreation uses and activities" as their highest priority, followed by "Include and support diverse affordable recreational programs for all ability levels". "Explore opportunities for the

Leisure Access Program to include non-motorized watercraft recreation programming" and "Expand learn-to-paddle programs" were equally ranked as the third priority Action.



Strategy 1 Likes & Dislikes

ACTIONS		"Likes"	"Dislikes	Comments
PARKS BOARD LEAD ACTIONS	Include and support diverse and affordable recreational programs for all ability levels.	5	0	 Youth programs Low barrier programs require leader support Integrate non-motorized watercraft into school physical-education programs and summer day camps Combine with "Expand programming dedicated towards learn to paddle programs for all ages and abilities".
PARKS BOARD ENABLED ACTIONS	Encourage equipment share programs for multiple non-motorized watercraft activities.	5	0	 Concern for liability of Park Board programs offered at private facilities Depends on who is leading it (clubs, PB etc.) Good idea, but needs to suit all levels of users
PARKS BOARD LEAD ACTIONS	Include a diversity of non-motorized watercraft recreation uses and activity types at all new facilities.	4	0	
PARKS BOARD LEAD ACTIONS	Expand programming dedicated towards learn-to-paddle programs for all ages and abilities.	4	1	 Learn to paddle can include basic navigation and boating rules (safety seminar) Too specific to learn to paddle - include all watersports. Focus on learn to paddle introductory programs and support clubs for intermediate/advanced training Everyone should learn to swim first
PARKS BOARD SUPPORTED ACTIONS	Encourage clubs operating out of Park Board facilities to offer equipment sharing programs to reduce the individual cost of equipment.	4	2	 Private clubs may not want public using equipment/facilities Could have designated shared equipment Boat co-ops + work parties (UBC Sailing)
PARKS BOARD LEAD ACTIONS	Explore opportunities for the Park Board's Leisure Access Program (reduced program costs based on need) to include non-motorized watercraft recreation programming.	3	0	
PARKS BOARD SUPPORTED ACTIONS	Support opportunities for food services at key launch sites.	3	0	



DIRECTION: CREATE GREATER OPPORTUNITY

STRATEGY 2: PROVIDING FACILITIES THAT SERVE ALL USERS

The highest priority Action for respondents was "Complete facility assessments of existing facilities, docks and launch points" followed

by "Consider opportunities to provide new and improved facilities and programming" then "Integrate universally accessible design"

Strategy 2 Likes & Dislikes

ACTIONS		"Likes"	"Dislikes"	Comments
PARKS BOARD LEAD ACTIONS	Complete facility assessments of existing facilities, docks, and launch points, including evaluations for universally accessibility to establish priorities for maintenance and improvement.	5	1	It is important, but not the biggest barrier
PARKS BOARD SUPPORTED ACTIONS	Support amenities for non-motorized watercraft in new waterfront developments.	4	0	
PARKS BOARD LEAD ACTIONS	Consider opportunities to provide new and improved public facilities and programming that supports non-motorized watercraft recreation. Seek opportunities to provide storage options for traditional Indigenous watercraft where appropriate.	3	0	
PARKS BOARD LEAD ACTIONS	Integrate universally accessible design in new and existing improvement projects at facilities and docks.	3	0	Integrate with "Highlight universal accessibility" action
PARKS BOARD SUPPORTED ACTIONS	Support opportunities for on-water destinations such as floating platforms or cafes accessible by water.	2	1	
PARKS BOARD LEAD ACTIONS	Highlight universal accessibility in facility operations maintenance programs to specifically maintain accessibility throughout the life of the facilities.	0	0	 Very wordy and confusing. How big of an issue is this? Regarding accessibility, work with province to implement standards + seek funding, much as the Ontario Disabilities Act requires



DIRECTION: CREATE GREATER OPPORTUNITY

STRATEGY 3: SHARING INFORMATION TO ENHANCE THE QUALITY AND DIVERSITY OF ON-WATER EXPERIENCES

Respondents' highest priority Action was "Provide attractive and informative user maps". Second and third priorities were "Clearly

define and communicate best areas for non-motorized watercraft activities" and "Create on-water trail maps".

Strategy 3 Likes & Dislikes

ACTIONS		"Likes"	"Dislikes"	Comments
PARKS BOARD SUPPORTED ACTIONS	Support the development of an online interactive map and web-based resources for non-motorized watercraft users.	5	1	 Best areas for non-motorized watercrafts, user and trail maps shown in online maps/interactive resources Make sure the public knows how to access the site Online system not necessarily accessible when in water Trails / wayfinding important Other activities more important
PARKS BOARD LEAD ACTIONS	Clearly define and communicate the best areas for specific non-motorized watercraft activities.	3	2	 Shared waterway with motorized watercrafts. Concern about "designating" areas Concern 'define' means 'enforce' Need to give beginners best area of use. Related to trail maps and user maps actions
PARKS BOARD LEAD ACTIONS	Provide attractive and informative user maps at water access points.	3	0	
PARKS BOARD LEAD ACTIONS	Foster a greater understanding of the population's current and historical use of local waterways, and their ecology. Including before and during colonialism, and the impact and legacy for future generations. Seek opportunities to partner with the Musqueam, Squamish and Tsleil-Waututh Nations in this effort.	1	0	
PARKS BOARD LEAD ACTIONS	Collect non-motorized watercraft use data to better understand the type and amount of local motorized and non-motorized watercraft activity.	1	0	 Need clarity on purpose Need for data to coordinate users and priorities



STRATEGY 4: CLEARLY COMMUNICATING AND SHARING INFORMATION NECESSARY FOR SAFE NON-MOTORIZED WATERCRAFT RECREATION

Respondents prioritized "Provide signage at Park Board facilities with safety information" as the most important Action, followed by

"Encourage business licence providers" and "Encourage service providers".

Strategy 4 Likes & Dislikes

ACTIONS		"Likes"	"Dislikes"	Comments
PARKS BOARD	Provide signage at Park Board facilities with safety	4	0	Depends on usage group
LEAD ACTIONS	information about both water and site conditions			
PARKS BOARD	Encourage business licence providers to require water-	4	0	Businesses can work with other organizations to incorporate
SUPPORTED	based recreation businesses provide on-water safety			safety requests.
ACTIONS	training to their users.			Concern that this can put on water users at risk.
				Need to consult motorized users
PARKS BOARD	Encourage service providers under Park Board	3	0	
ENABLED ACTIONS	jurisdiction to provide on-water safety training and			
	promote responsible behaviour to their users.			



STRATEGY 5: MINIMIZING CONFLICTS BETWEEN USERS

"Encourage developing a formal On Water Safety Collaboration group" was ranked the highest priority by participants, followed by "Encourage limiting and designating specific motorized boat

anchoring and mooring areas" then "Advocate for special provisions in water-based event permits".

Strategy 5 Likes & Dislikes

ACTIONS		"Likes"	"Dislikes"	Comments
PARKS BOARD SUPPORTED ACTIONS	Encourage developing a formal On Water Safety Collaboration Group that convenes on a regular basis to discuss ongoing safety concerns and communication among users and user groups to reduce conflicts and share information about user needs.	4	0	 Other actions come easier when this is in place. Create "culture of safety" Overarching group to define safety
	Encourage limiting and designating specific motorized boat anchoring and mooring areas within False Creek and Kitsilano Beach to create more space for non-motorized watercraft activities (e.g., Alder Bay). The program should consider seasonal, short, and long-term use, as well as safe anchorage for emergency use.	2	1	 Removal of all anchoring a concern Opportunity to set up a defined number of anchoring areas (giving non-motorized group "channel", e.g.: 50m area) Minimize conflicts between primary, secondary and tertiary users Prefer public education and training of users over enforcement Need broader dissemination of information Permanent 500m course east of Cambie
	Advocate for special provisions in water- based event permits that temporarily prioritizes the use of specific areas for non- motorized watercraft events and limits use by other water users in False Creek.	1	0	Concern for temporary prioritization



STRATEGY 6: SUPPORT GREATER ENFORCEMENT OF MARINE REGULATIONS

Participants prioritized "Initiate more formal, ongoing coordination and collaboration with regulatory partners" over "Continue to collaborate with the Vancouver Policy Department and the RCMP".

Strategy 6 Likes & Dislikes

ACTIONS		"Likes"	"Dislikes"	Comments
PARKS BOARD LEAD ACTIONS	Initiate more formal, ongoing coordination and collaboration with regulatory partners to better manage local motorized, and non-motorized water uses.	3	0	Water safety integrated in school curriculum
PARKS BOARD SUPPORTED ACTIONS	Continue to collaborate with the Vancouver Police Department and the RCMP to improve bylaw enforcement.	2	0	Create bylaws



DIRECTION: PROTECT AND ENHANCE THE ENVIRONMENT

STRATEGY 7: SUPPORTING REMEDIATION, ENHANCEMENT, AND PROTECTION OF MARINE AND SHORELINE HABITAT

Participants ranked "Promote enhancement and restoration of the shoreline in key locations" as the highest priority Action. "Design new public waterfront facilities and docks using environmentally sensitive design practices" and "Create more naturalized areas and wetlands" rounded out the top three.

Strategy 7 Likes & Dislikes

ACTIONS		"Likes"	"Dislikes"	Comments
PARKS BOARD LEAD ACTIONS	Promote enhancement and restoration of the shoreline in key locations, e.g. through the Green Shores certification program, a rating system for restored shoreline ecosystems.	2	0	
	Design new public waterfront facilities and docks using environmentally sensitive design practices.	2	0	
	Create more naturalized areas and wetlands to enhance biodiversity and improve water quality.	0	0	
PARKS BOARD ENABLED ACTIONS	Support and guide actions that will increase fish and wildlife protection, including migratory birds, along Vancouver's waterfront.	2	0	
PARKS BOARD SUPPORTED ACTIONS	Support the development of a shoreline grading system based on the ecological sensitivity of Vancouver's riparian and nearshore habitat. This grading system would inform the siting and management of new projects in environmentally sensitive waterfront areas.	0	0	
	Support new policies that require environmental carrying capacity studies for proposals to expand or develop new marinas.	0	0	



DIRECTION: PROTECT AND ENHANCE THE ENVIRONMENT

STRATEGY 8: ENCOURAGING AND SUPPORTING ENVIRONMENTAL STEWARDSHIP

Participants ranked "Develop a beach stewardship program" as the highest priority Action, followed by "Support the continued work to eliminate combined storm water and sanitary sewer overflows".

"Provide educational information" and "Consider working with nongovernmental partners" were equally ranked as the third priority Action.

Strategy 8 Likes & Dislikes

ACTIONS		"Likes"	"Dislikes"	Comments
PARKS BOARD SUPPORTED ACTIONS	Support the continued work to eliminate combined storm water and sanitary sewer overflows, to improve local water quality.	3	0	
PARKS BOARD LEAD ACTIONS	Develop a beach stewardship program as part of the Park Board's park steward initiative to enhance Vancouver's waterfront environment.	1	0	
	Provide water-based markers/signage to identify environmentally sensitive areas and encourage safe and respectful activity that does not disrupt or damage wildlife habitat.	1	0	
	Provide educational information (e.g. wash watercraft before launching in new waters), and on-site resources (e.g. convenient waste receptacles) for users to help protect the environment and reduce pollution at launch points and facilities.	1	0	
PARKS BOARD ENABLED ACTIONS	Consider working with non-government partners to enhance broader water-based environmental public education initiatives.	0	0	



DIRECTION: FOSTER AND ENCOURAGE OPPORTUNITIES TO SOCIALIZE AND BUILD COMMUNITY

STRATEGY 9: EXPANDING PARTNERSHIPS WITH AND AMONG STAKEHOLDERS AS A KEY TO IMPLEMENTATION

Participants prioritized the Action "Encourage and support an On Water User Group" over "Review and update agreements with stakeholder groups and regulatory partners".

Strategy 4 Likes & Dislikes

ACTIONS		"Likes"	"Dislike s"	Comments
PARKS BOARD ENABLED ACTIONS	Encourage and support an On Water User Group, (e.g. similar to the Vancouver Field Sport Federation), to promote collaboration with the Park Board and partners.	5	0	This will make "Review and update" easier
PARKS BOARD LEAD ACTIONS	Review and update agreements with stakeholder groups and regulatory partners as needed to clarify responsibilities, accountability, equity, and financial responsibilities.	1	1	 Need for public facility Explore pay-per-use principle Explore better "day use" Need to communicate different levels of service to diversity of users



DIRECTION: FOSTER AND ENCOURAGE OPPORTUNITIES TO SOCIALIZE AND BUILD COMMUNITY

STRATEGY 10: PROVIDING OPPORTUNITIES FOR ENGAGEMENT AND CREATING COMMUNITY

Participants prioritized "Support accommodating multiple compatible non-motorized watercraft uses at shared facilities", then "Consider opportunities for public/private partnerships" followed

by "Consider both residents and tourists when developing recreation opportunities".

Strategy 10 Likes & Dislikes

ACTIONS		"Likes"	"Dislikes"	Comments
PARKS BOARD ENABLED ACTIONS	Support accommodating multiple, compatible non- motorized watercraft uses at shared facilities to encourage interaction between diverse users.	5	0	
PARKS BOARD ENABLED ACTIONS	Consider opportunities for public/private partnerships that facilitate connection to the water and other watercraft users.	2	0	Private-Public partnerships can increase access to the water
PARKS BOARD LEAD ACTIONS	Consider both residents and tourists when developing new water-based recreation opportunities, recognizing the benefits of non-motorized watercraft tourism.	0	1	 Focus on residents Challenge to accommodate tourists Need for education for tourists + resident beginners



DIRECTION: INCREASE PHYSICAL ACCESS TO WATER

STRATEGY 11: INCREASING ACCESS POINTS FOR NON-MOTORIZED WATERCDRAFT THROUGHOUT VANCOUVER'S WATER EDGE

Participants ranked "Consider accessibility by multiple modes of transportation" as the highest priority, followed by "Consider providing and regulating dedicated space for short-term moorage

and storage of non-motorized watercraft" and "Consider providing designated launch areas at Park Board managed beaches".

Strategy 11 Likes & Dislikes

ACTIONS		"Likes"	"Dislikes"	Comments
PARKS BOARD LEAD ACTIONS	Consider accessibility by multiple modes of transportation when creating new and improved waterfront facilities.	3	1	 Explore transport watercrafts as part of transit system Explore car share parking in public parking lots
	Consider the need for temporary drop-off and storage areas for non-motorized watercraft at existing and new facilities and launch points and expand where possible.	3	1	
	Consider providing and regulating dedicated space for short- term moorage and storage of non-motorized watercraft at key destinations on the water.	2	0	This is connected with designated launch areas
	Consider providing designated launch areas at Park Board managed beaches.	2	0	



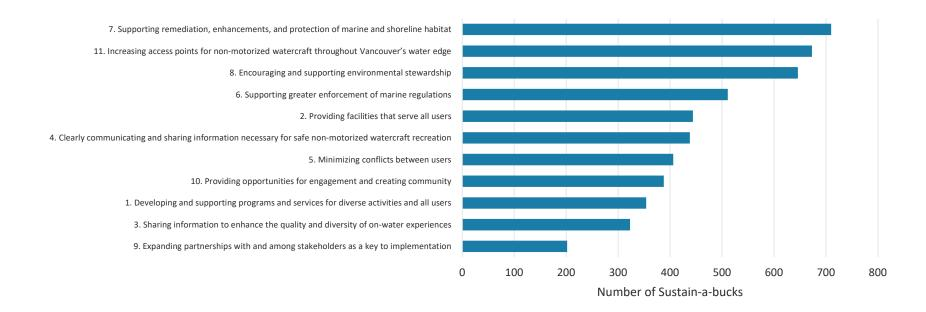
2.3 POP UP EVENTS

The Park Board hosted three Pop Up events where participants were asked to participate in a participatory budgeting activity to find out how people would prioritize the eleven strategies. Participants were given 11 tokens to distribute into jars labeled with each of the eleven strategies. Participants were encouraged to imagine how they would prioritize funding while balancing many needs and priorities.

The most highly prioritized Strategy was "Supporting remediation, enhancement, and protection of marine shoreline habitat". "Increasing access points for non-motorized watercraft throughout Vancouver's water edge" and "Encouraging and supporting environmental stewardship" were second and third highest priority respectively.

Strategy Sustain-a-bucks Prioritization

This graph outlines the number of tokens distributed by participants to each Strategy.





APPENDIX A PUBLIC SURVEY

On Water Questionnaire

Share your feedback on the Draft Strategies and Actions

The Vancouver Park Board is developing On Water, Vancouver's Non-Motorized Watercraft Strategy, to guide future planning and facilities for non-motorized watercraft activities. To develop the *On Water* strategy, the Park Board is undertaking a three-phase engagement process:

- In Phase 1, we heard what you value most about non-motorized watercraft activities, which activities you participate in, and your ideas for improving non-motorized watercraft recreation.
- In Phase 2, you helped refine the draft vision and strategic directions and provided your ideas for preliminary actions
- We are now in Phase 3, our final phase of engagement. Let us know what you think about the draft strategies and actions! We are looking for your feedback to help us prioritize which actions are most important to achieving the overall vision and directions.

Your feedback, along with technical research and analysis, will shape the final On Water strategy. The questionnaire is open until July 2, 2018.

${\bf Vision + Directions - } {\it Forward-looking \ aspirations}$

Based on your feedback in our last round of engagement, we have clarified and refined the draft vision and directions.

Draft Vision:

Vancouver's marine environment is celebrated as THE place for non-motorized watercraft experiences for all.



Draft Directions:

- 6. Create Greater Opportunity
- 7. Improve Safety
- 8. Protect and Enhance the Environment
- 9. Foster and Encourage Opportunities to Socialize and Build Community
- 10. Increase Physical Access to the Water

Strategies + Actions – *Outcomes for implementation*

To achieve each of the five directions and the overall vision, we've developed strategies and actions focused on attainable outcomes.

We would like your help to prioritize the specific actions that go along with each strategy. Keep in mind how well you think the actions would achieve the overall vision and directions of the On Water Strategy.

Each action is categorized according to the degree of responsibility that the Park Board has to implement.

Park Board Lead Actions – Actions that the Park Board has jurisdiction to implement
Park Board Enabled Actions – Actions that the Park Board can implement with collaboration and partnerships
Park Board Supported Actions – Actions that the Park Board can support implementation

1. a) Which of the following actions are the priorities for you? Prioritize the actions from top to lowest priority.

Create Greater Opportunity by...

Strategy: Developing and supporting programs and services for diverse activities and all users.

PARK BOARD LEAD ACTIONS	Rank Priority
	Scale of 1-5
	1=top, 5=lowest
Include a diversity of non-motorized watercraft recreation uses and activity	
types at all new facilities.	
Include and support diverse and affordable recreational programs for all	
ability levels.	
Explore opportunities for the Park Board's Leisure Access Program to include	
non-motorized watercraft recreation programming.	



Expand programming dedicated towards learn-to-paddle programs for all	
ages and abilities.	
PARK BOARD ENABLED ACTIONS	
Support opportunities for food services at key launch sites.	
Encourage equipment share programs for multiple non-motorized watercraft activities.	
PARK BOARD SUPPORTED ACTIONS	
Encourage clubs operating out of Park Board facilities to offer equipment sharing programs to reduce the individual cost of equipment.	

Strategy: Providing facilities that serve all users

PARK BOARD LEAD ACTIONS	Rank Priority Scale of 1-5 1=top, 5=lowest
Complete facility assessments of existing facilities, docks, and launch points, including evaluations for universally accessibility to establish priorities for maintenance and improvement.	
Consider opportunities to provide new and improved public facilities and programming that supports non-motorized watercraft recreation. Seek opportunities to provide storage options for traditional Indigenous watercraft where appropriate.	
Integrate universally accessible design in new and existing improvement projects at facilities and docks.	
Highlight universal accessibility in facility operations maintenance programs to specifically maintain accessibility throughout the life of the facilities.	



PARK BOARD SUPPORTED ACTIONS	
Support amenities for non-motorized watercraft in new waterfront developments.	
Support opportunities for on-water destinations such as floating platforms or cafes accessible by water.	

Strategy: sharing information to enhance the quality and diversity of on-water experiences.

PARK BOARD LEAD ACTIONS	Rank Priority Scale of 1-5 1=top, 5=lowest
Clearly define and communicate the best areas for specific non-motorized watercraft activities.	
Create on-water "trail maps" that illustrate potential routes for all levels and abilities.	
Provide attractive and informative user maps at water access points.	
Foster a greater understanding of the population's current and historical use of local waterways, and their ecology. Including before and during colonialism, and the impact and legacy for future generations. Seek opportunities to partner with the Musqueam, Squamish and Tsleil-Waututh Nations in this effort.	
Collect non-motorized watercraft use data to better understand the type and amount of local motorized and non-motorized watercraft activity.	
PARK BOARD SUPPORTED ACTIONS	
Support the development of an online interactive map and web-based resources for non-motorized watercraft users.	



b) Do you have any comments, suggestions or ideas to add?

2. a) Which of the following actions are the priorities for you? Prioritize the actions from top to lowest priority.

Improve Safety by...

Strategy: Clearly communicating and sharing information necessary for safe non-motorized watercraft recreation.

PARK BOARD LEAD ACTIONS	Rank Priority Scale of 1-5 1=top, 5=lowest
Provide signage at Park Board facilities with safety information about both water and site conditions.	
PARK BOARD ENABLED ACTIONS	
Encourage service providers under Park Board jurisdiction to provide onwater safety training and promote responsible behaviour to their users.	
PARK BOARD SUPPORTED ACTIONS	
Encourage business licence providers to require water-based recreation businesses provide on-water safety training to their users.	

Strategy: Minimize conflicts between users

PARK BOARD LEAD ACTIONS	Rank Priority Scale of 1-5 1=top, 5=lowest
PARK BOARD SUPPORTED ACTIONS	
Encourage developing a formal On Water Safety Collaboration Group that convenes on a regular basis to discuss ongoing safety concerns and communication among users and user groups to reduce conflicts and share information about user needs.	



Encourage limiting and designating specific motorized boat anchoring and	
mooring areas within False Creek and Kitsilano Beach to create more space	
for non-motorized watercraft activities (e.g., Alder Bay). The program should	
consider seasonal, short, and long-term use, as well as safe anchorage for	
emergency use.	
Advocate for special provisions in water-based event permits that	
temporarily prioritizes the use of specific areas for non-motorized watercraft	
events and limits use by other water users in False Creek.	

Strategy: Support greater enforcement of marine regulations

PARK BOARD LEAD ACTIONS	Rank Priority
	Scale of 1-5
	1=top, 5=lowest
Initiate more formal, ongoing coordination and collaboration with regulatory	
partners to better manage local motorized, and non-motorized water uses.	
PARK BOARD SUPPORTED ACTIONS	
Continue to collaborate with the Vancouver Police Department and the	
RCMP to improve bylaw enforcement.	

b) Do you have any comments, suggestions or ideas to add?



3. a) Which of the following actions are the priorities for you? Prioritize the actions from top to lowest priority.

Protect and Enhance the Environment by...

Strategy: Supporting remediation, enhancement, and protection of marine and shoreline habitat

PARK BOARD LEAD ACTIONS	Rank Priority Scale of 1-7 1=top, 7=lowest
Promote enhancement and restoration of the shoreline in key locations, e.g.	
through the Green Shores certification program, a rating system for restored	
shoreline ecosystems.	
Design new public waterfront facilities and docks using environmentally-	
sensitive design practices.	
Create more naturalized areas and wetlands to enhance biodiversity and	
improve water quality.	
PARK BOARD ENABLED ACTIONS	
Support and guide actions that will increase fish and wildlife protection,	
including migratory birds, along Vancouver's waterfront.	
PARK BOARD SUPPORTED ACTIONS	
Support the development of a shoreline grading system based on the	
ecological sensitivity of Vancouver's riparian and nearshore habitat. This	
grading system would inform the siting and management of new projects in	
environmentally sensitive waterfront areas.	
Support new policies that require environmental carrying capacity studies for	
proposals to expand or develop new marinas. Cumulative impact information	
could inform sizing and siting decisions as well as project approvals.	



Strategy: Encouraging and Supporting Environmental Stewardship

PARK BOARD LEAD ACTIONS	Rank Priority Scale of 1-5 1=top, 5=lowest
Develop a beach stewardship program as part of the Park Board's park steward initiative to enhance Vancouver's waterfront environment.	
•	•
Provide water-based markers/signage to identify environmentally sensitive areas and encourage safe and respectful activity that does not disrupt or damage wildlife habitat.	
Provide educational information (e.g. wash watercraft before launching in new waters), and on-site resources (e.g. convenient waste receptacles) for users to help protect the environment and reduce pollution at launch points and facilities.	
PARK BOARD ENABLED ACTIONS	
Consider working with non-government partners to enhance broader	
waterbased environmental public education initiatives.	
PARK BOARD SUPPORTED ACTIONS	
Support the continued work to eliminate combined stormwater and sanitary sewer overflows, to improve local water quality.	
Sewer overnows, to improve local water quality.	

b) Do you have any comments, suggestions or ideas to add?



4. a) Which of the following actions are priorities for you? Prioritize the actions from top to lowest priority.

Foster and Encourage Opportunities to Socialize and Build Community by...

Strategy: Expanding partnerships with and among stakeholders as a key to implementation

PARK BOARD LEAD ACTIONS	Rank Priority Scale of 1-5 1=top, 5=lowest
Review and update agreements with stakeholder groups and regulatory partners as needed to clarify responsibilities, accountability, equity, and financial responsibilities.	
Encourage and support an On Water User Group, (e.g. similar to the	
Vancouver Field Sport Federation), to promote collaboration with the Park Board and partners.	

Strategy: Providing opportunities for engagement and creating community

PARK BOARD LEAD ACTIONS	Rank Priority Scale of 1-5 1=top, 5=lowest
Consider both residents and tourists when developing new water-based recreation opportunities, recognizing the benefits of non-motorized watercraft tourism.	
PARK BOARD ENABLED ACTIONS	
Support accommodating multiple, compatible non-motorized watercraft uses at shared facilities to encourage interaction between diverse users.	
Consider opportunities for public/private partnerships that facilitate connection to the water and other watercraft users	



b) Do you have any comments, suggestions or ideas to add?	

5. a) Which of the following actions are the priorities for you? Prioritize the actions from top to lowest priority.

Increase Physical Access to the Water by...

Strategy: Increasing access points for non-motorized watercraft throughout Vancouver's water edge

PARK BOARD LEAD ACTIONS	Rank Priority Scale of 1-5 1=top, 5=lowest
Consider accessibility by multiple modes of transportation when creating new and improved waterfront facilities.	
Consider the need for temporary drop-off and storage areas for non-motorized watercraft at existing and new facilities and launch points, and expand where possible.	
Consider providing and regulating dedicated space for short-term moorage and storage of non-motorized watercraft at key destinations on the water.	
Consider providing designated launch areas, at Park Board managed beaches.	

b) Do you have any comments, suggestions or ideas to add?

APPENDIX B



6.	a) Overall, how well do the proposed actions capture what you'd like to see for non-motorized watercraft recreation in the future? your choice)	(circle
	Very well Fairly well Not well at all Don't know	
	b) Please tell us why:	
7.	What other ideas do you have for the <i>On Water</i> strategies and actions?	
Ab	out you!	
We want to make sure that this process reflects ideas and input from a diversity of people. The following questions help us better understand who has participated in this process. Individual answers are anonymous.		
	 Do you participate in non-motorized watercraft activities? Please select one Yes Not currently, but I used to Not currently, but I would like to 	



2.	Which of the following are your primary activities? Please select all that apply.
	☐ Canoeing
	☐ Dragon Boating
	☐ Kayaking
	☐ Rowing
	□ Outrigger
	☐ Paddle Boarding
	☐ Surf Ski
	☐ Wind Surfing
	☐ Kite Surfing / Boarding
	☐ Small Craft Sailing
	□ Other
3.	Do you belong to an organization that you paddle with?
	☐ If yes, please specify
	□ No
4	Which best describes your relationship to the equipment you use in your primary activities? <i>Please select one.</i>
٦.	Rent
	□ Own
	☐ Use equipment belonging to a club
5.	What is your postal code?
6.	Do you identify as:
	Please select one.
	☐ Female
	☐ Male
	☐ Transgender
	□ None of the above. I identify as
	☐ Prefer not to say

APPENDIX B



7.		identify as Indigenous? <i>Please select all that apply</i> . Yes, First Nations Yes, Metis Yes, Inuit No
8.		identify as a person with disabilities or limited mobility? <i>Please select one.</i> Yes No Prefer not to say
9.		one of the following age groups do you fall into? Under 15 years 15-19 yrs 20-29 yrs 30-39 yrs 40-49 yrs 50-59 yrs 60-69 yrs 70-79 yrs. 80 yrs. or over
10.	9. Whic	ch best describes your housing situation?
		Rent
		Own
11.		best describes your primary mode of transportation? Drive/Car Public Transportation (Bus, SkyTrain, Sea Bus) Bicycle Walk
		Other
		<u> </u>



	d you hear about the On Water Strategy?
	all that apply.
	Direct mail/Notification card
	Newspaper ad
	Vancouver.ca website
	Media article
	Other website
	Facebook
	Twitter
	On Water email list
	Friend (word of mouth)
	Poster
	Other (Please specify):
	ou participated in consultation activity and/or event for <i>On Water</i> before? If yes, please specify No
14. Please	indicate how much you agree or disagree with each of the following statements:
	[level of agreement question on 5 point scale]
	The information presented was clear and understandable.
	I understand how my input will be used in the process.
	I felt that my input would make a difference.
	I felt this was a valuable experience.
	I had the opportunity to share my view.
	I learned something new.
Thank you for t	taking the On Water survey! This survey will be open until July 2nd. Please share it with others who may be interested!
To stay involve	d in On Water, follow us with #VanOnWater and visit the project webpage at www.vancouver.ca/onwater.



APPENDIX B: PUBLIC SURVEY PARTICIPATION

The survey concluded by asking participants to share demographic information. This information helps the Park Board gain an understanding of the audiences that participated.

PARTICIPATION IN NON-MOTORIZED WATERCRAFT ACTIVITIES

Q: Do you participate in non-motorized watercraft activities?

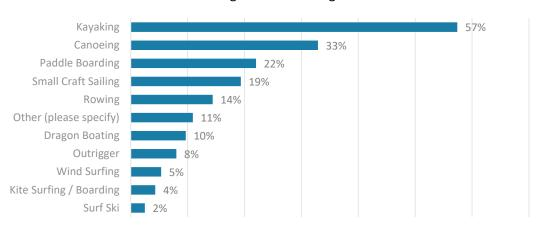
Of the 481 people who responded:

- 52% indicated Yes,
- 29% indicated Not currently, but I used to, and
- 19% indicated Not currently, but I would like to.

PRIMARY ACTIVITIES

Q: Which of the following are your primary activities?

Of the 486 people who responded to this question, the top five activities are as follows: 57% kayak, 33% canoe, 22% paddle board, 19% small craft sailing and 14% rowing.



Note: Chart represents 486 respondents.



RELATIONSHIP TO EQUIPMENT USED IN PRIMARY ACTIVITIES

Q: Which best describes your relationship to the equipment you use in your primary activities?

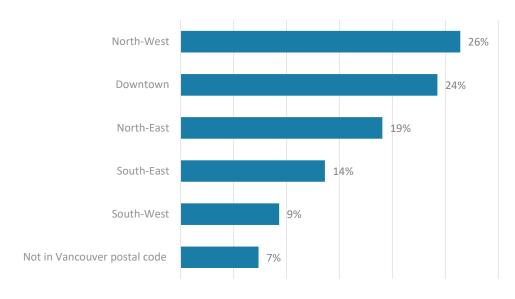
Of the 486 people who responded to this question:

- 42% Rent,
- 37% Own, and
- 22% Use equipment belonging to a club.

LOCATION

Q: What is your postal code?

Of the 462 people who shared their location (postal code) in the survey, 93% reported that they lived in Vancouver. Of those living in Vancouver, the North-West of the City was the most represented (26%) followed by Downtown (24%) and the North-East (19%).



Note: Chart represents 462 respondents.

98 people responded to this question and 53% of these respondents indicated they self-identify as female and 43% indicated they self-identify male and 4% of respondents preferred not to say.

GENDER IDENTITY

Q: Do you identify as...?



INDIGENOUS PEOPLES

Q: Do you identify as Indigenous?

98 people responded to this question and 94 respondents (96%) indicated that they do not identify as Indigenous, while 4 persons identified themselves as First Nations or Metis.

PEOPLE WITH DISABILITIES / LIMITED MOBILITY

Q: Do you identify as a person with disabilities or limited mobility?

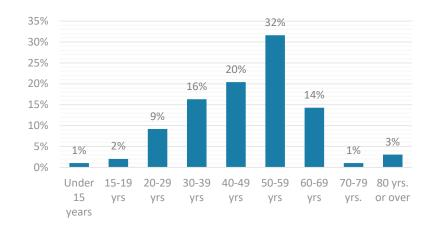
98 people responded to this question:

- 81% of respondents indicated that they do not identify as a person with disabilities or limited mobility;
- 12% of respondents indicated that they identify as a person with disabilities or limited mobility, and
- 5% of respondents indicated that they would prefer not to answer the question.

AGE OF RESPONDENTS

Q: What is your age?

98 people responded to this question, and 32% of respondents indicated they were between the ages of 50 and 59, 20% were between the ages of 40 to 49, and 16% were between the ages of 30 to 39.



Note: Chart represents 98 respondents.

HOUSING TENURE OF RESPONDENTS

Q: What best describes your housing situation?

98 people who responded to this question:

• 61% of respondents indicated they own a home; and

• 33% of respondents indicated they rent a home.

PRIMARY TRANSPORTATION MODE OF RESPONDENTS

Q: Which best describes your primary mode of transportation?

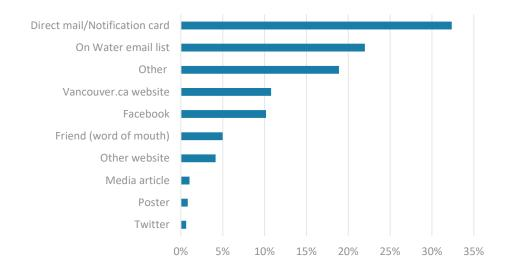


98 people responded to this question:

- 50% of respondents indicated that they primarily travel by motor vehicle,
- 22% of respondents indicated they travel by bus, SkyTrain, or other transit
- 15% of respondents indicated they bicycle
- 9% of respondents indicated they walk

HOW RESPONDENTS HEARD ABOUT ON WATER

Of the 482 people who responded to this question, 32% of respondents heard about it via direct email/a notification card, 22% via the *On Water* email list, and 11% via the Vancouver.ca website.



Note: Chart represents 482 respondents.



CONSULTATION QUESTIONS

Q: Please indicate how much you agree or disagree with the following statements:

487 people responded to this question.

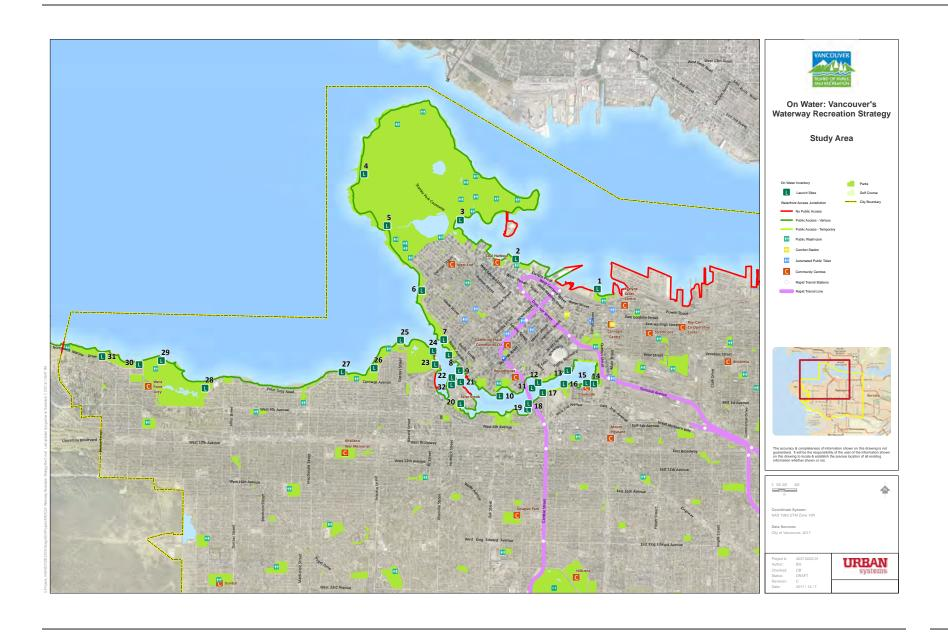
- 63% of respondents agreed or strongly agreed with the statement "I learned something new"
- 79% of respondents agreed or strongly agreed with the statement "I had the opportunity to share my view
- 53% of respondents agreed or strongly agreed with the statement "I felt this was a valuable experience"
- 42% of respondents agreed or strongly agreed with the statement "I felt that my input would make a difference"
- 50% of respondents agreed or strongly agreed with the statement "I understand how my input will be used in the process
- 67% of respondents agreed or strongly agreed with the statement "The information presented was clear and understandable"

Appendix D

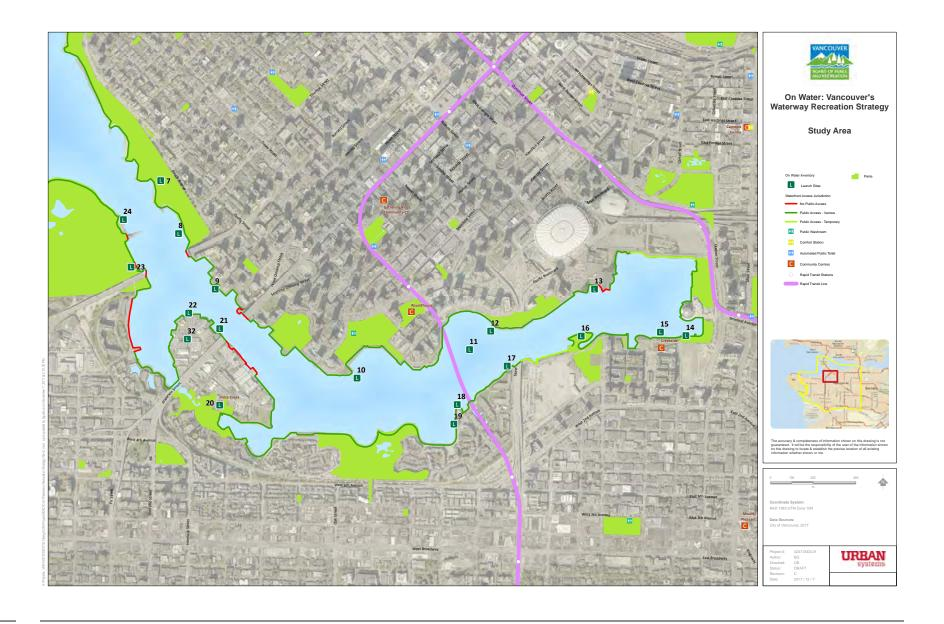
Appendix D provides a record of geographic information system (GIS) maps of the study area referenced during *On Water*'s research and analysis.



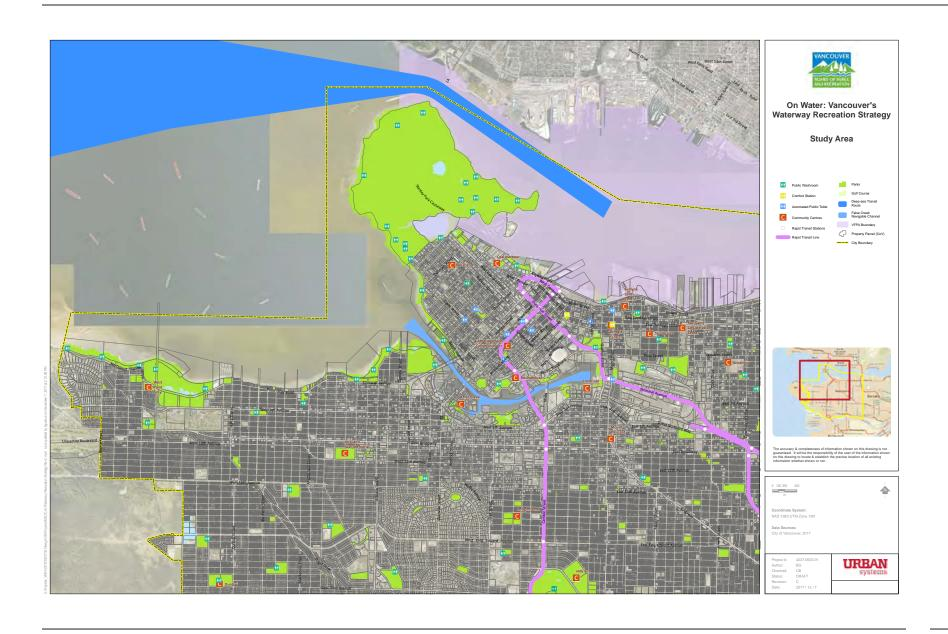




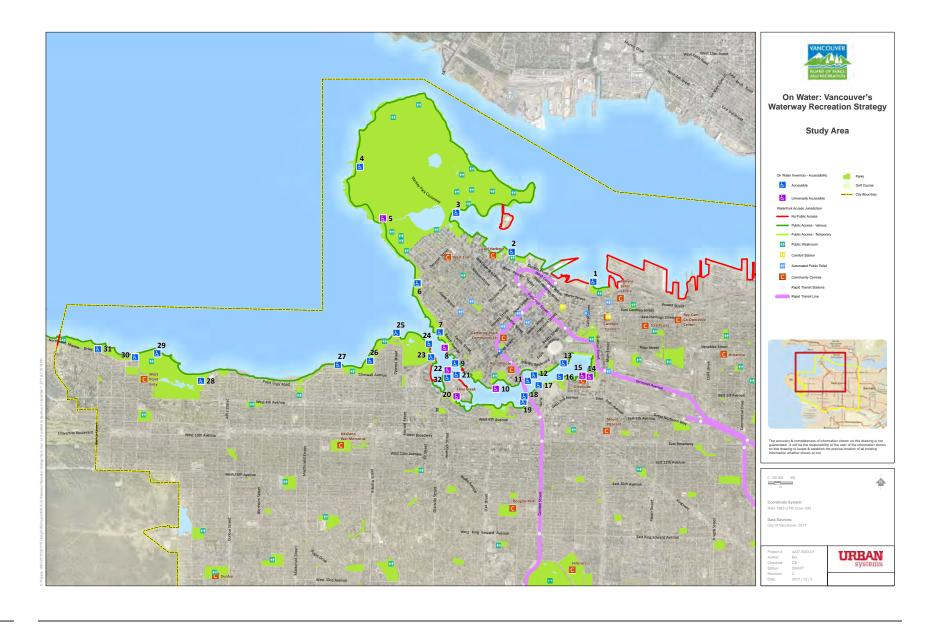




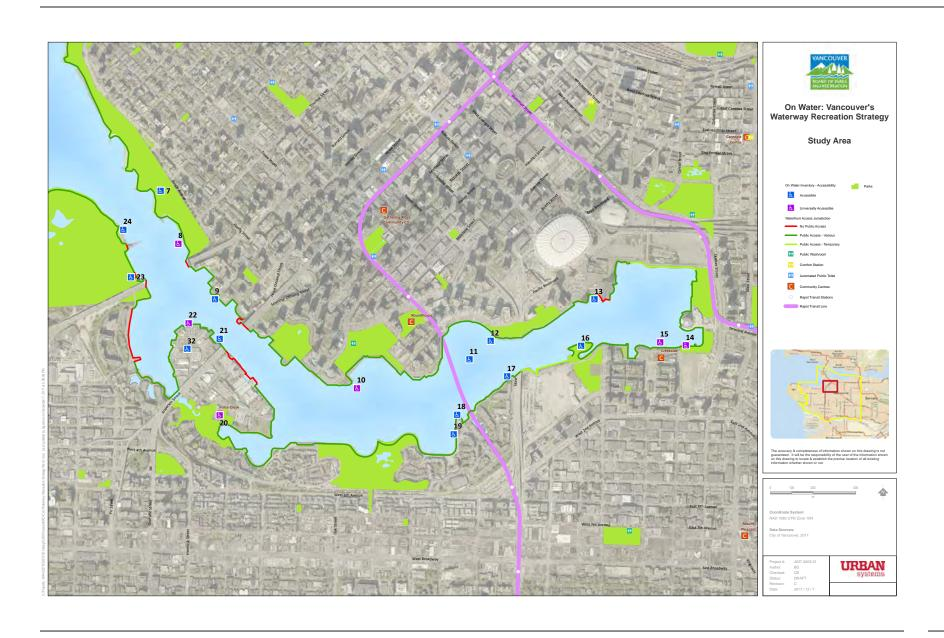




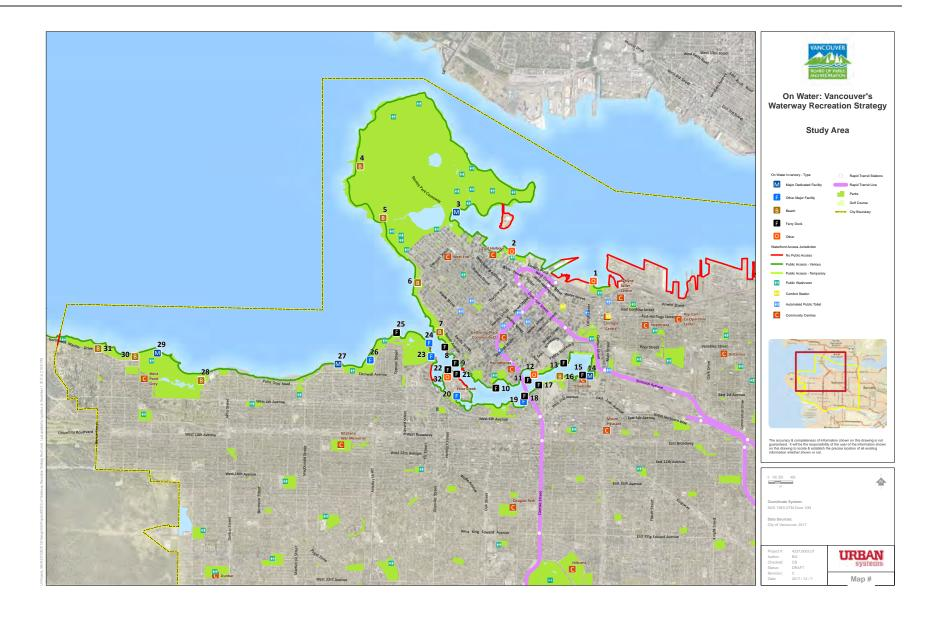




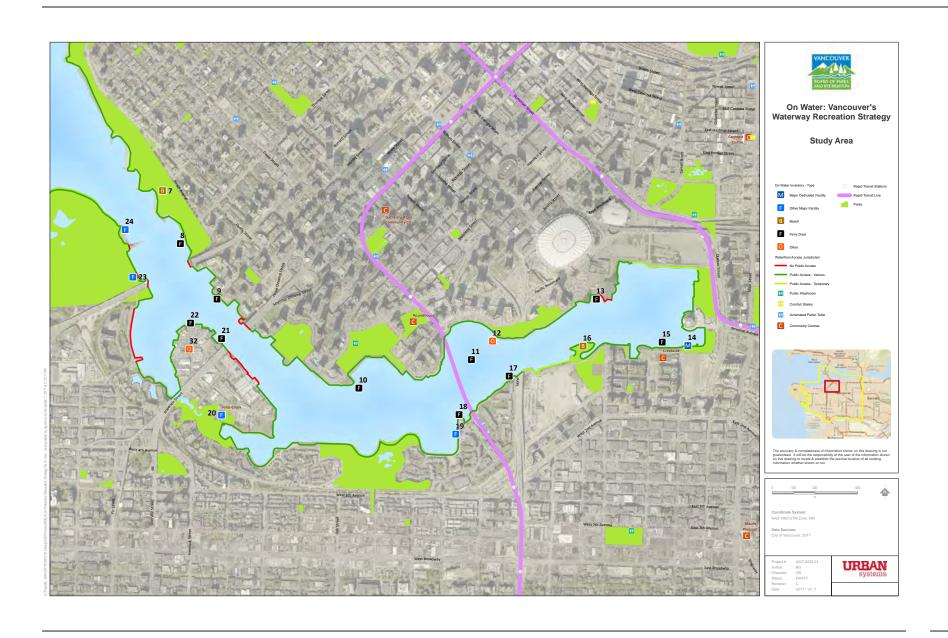




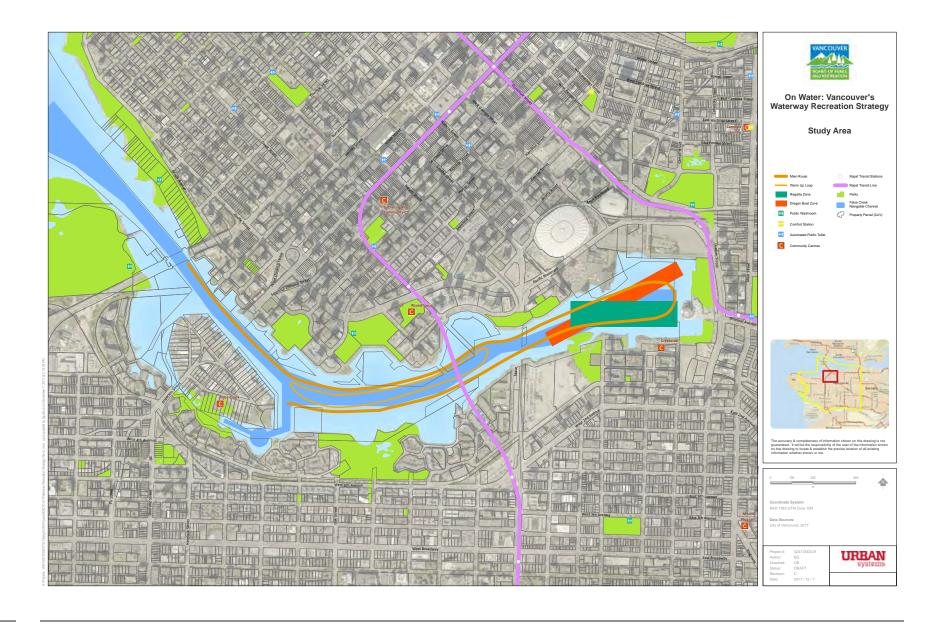




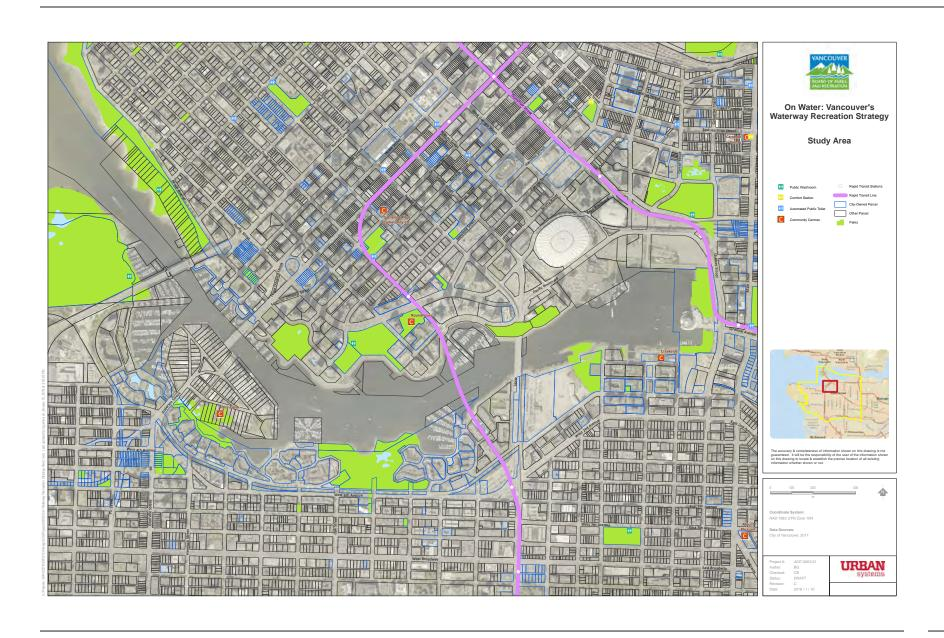




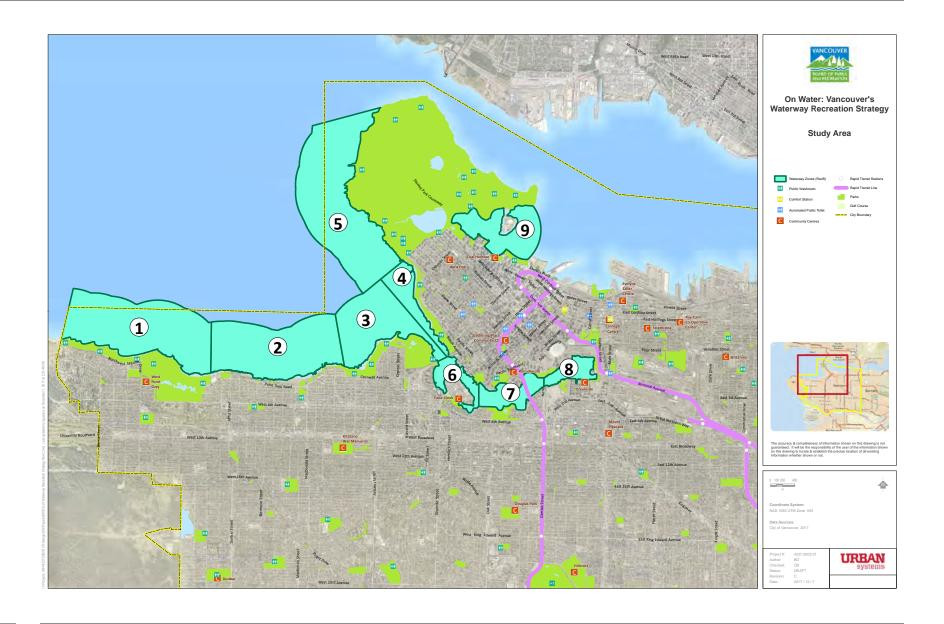




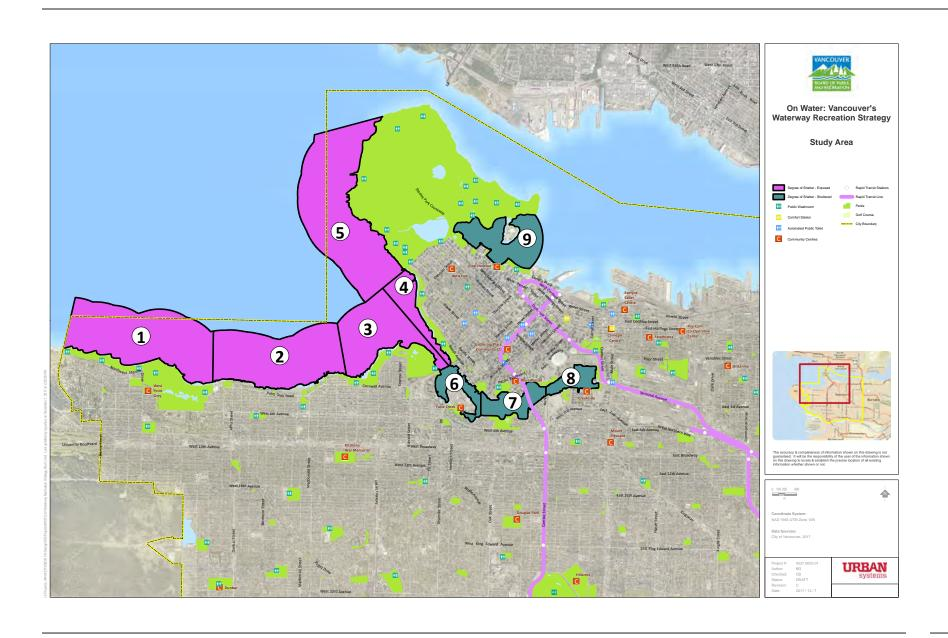















MATER

Spanish Banks

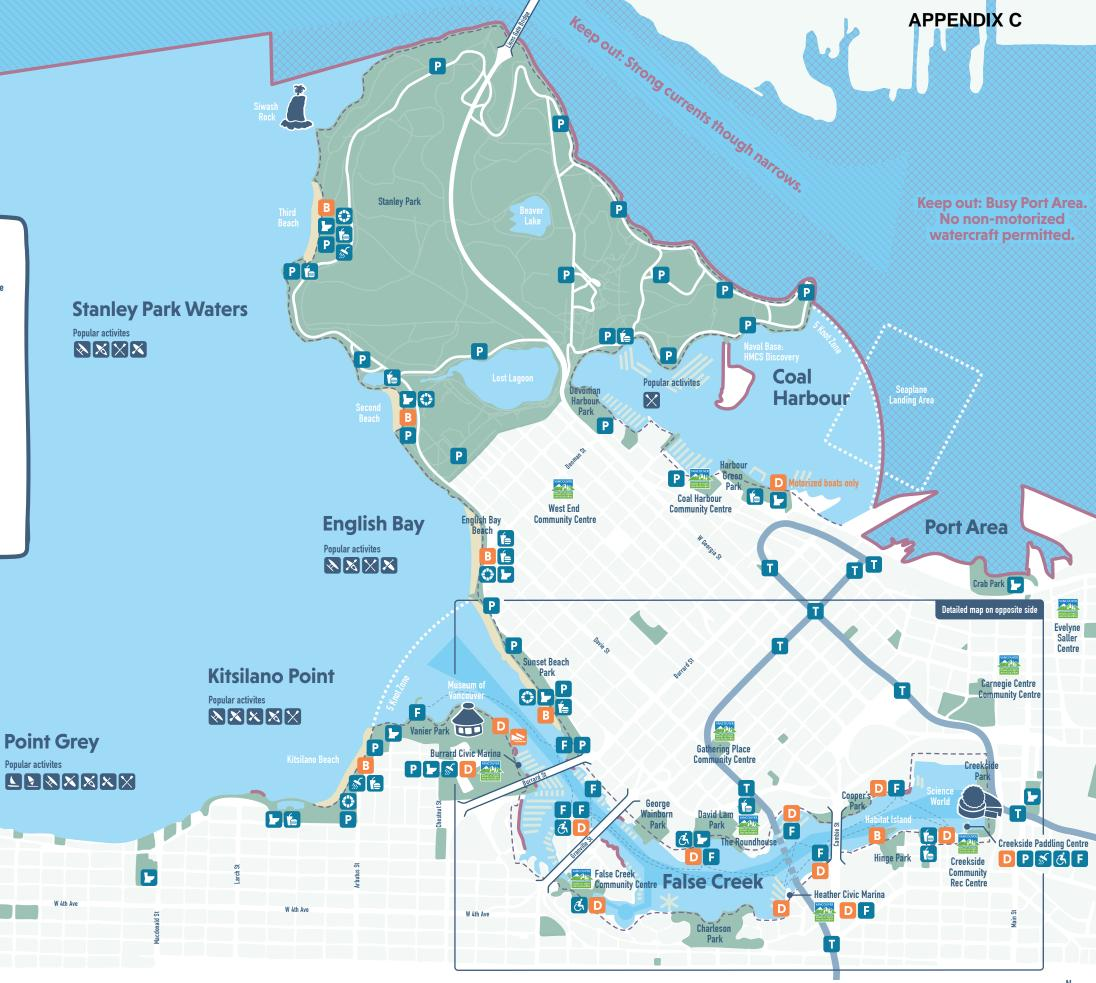
PGOP

NXXXXX

West Point Grey Community Centre

User Map and Guide





These are shared waters with motorized and shipping watercraft with quickly changing conditions.

Park Board Meeting: June 10, 2019

Popular activites

Safety Information

Your on-water safety is important, make sure you're up to date with the latest safety information.

In case of emergency please contact:

Canadian Coast Guard's 24-hour Rescue Centre: 1-800-567-5111 or 1-250-413-8933, #727 (cellular) Note: All activities are undertaken at your own risk.

Have fun and stay safe!

Transport Canada requires that all paddlers have a personal flotation device (PFD) or lifejacket of an appropriate size and carry a sound-signaling device like a whistle. If you are heading out after sunset, before sunrise or in adverse weather like a foggy day, you are required to carry a watertight flashlight. For more safety requirements please see Transport Canada's Safe Boarding Guide: www.tc.gc.ca

Every day is different!

Be sure to check water temperatures, tides, currents and wind conditions before your adventure begins. Information is available through Environment Canada: www.weather.gc.ca

Also consider seasonal water quality, Vancouver Coastal Health provides weekly updates: www.vch.ca

You are not alone!

Wear a brightly coloured PFD or life jacket so that others can see you while on the water. Please be mindful of marine traffic around you and review the Port of Vancouver's Safe Boating Guide for marine traffic rules: www.portvancouver.com

